

Preliminary Assessment for Siting a Deep Geological Repository for Canada's Used Nuclear Fuel



The Corporation of the Township of Ignace, Ontario

FINDINGS FROM PHASE ONE STUDIES

APM-REP-06144-0009

NOVEMBER 2013

About the NWMO and its work

The Nuclear Waste Management Organization (NWMO) was created by Canada's nuclear energy generators in 2002 as a requirement of the *Nuclear Fuel Waste Act*. The Act requires the NWMO to study, recommend and then implement a plan for the long-term management of used nuclear fuel in Canada.

The NWMO approaches its work with the following vision: the long-term management of Canada's nuclear waste in a manner that safeguards people and respects the environment, now and in the future.

The NWMO is guided by five fundamental values:

Integrity: We will conduct ourselves with openness, honesty and respect for all persons and organizations with whom we deal.

Excellence: We will pursue the best knowledge, understanding and innovative thinking in our analysis, engagement processes and decision-making.

Engagement: We will seek the participation of all communities of interest and be responsive to a diversity of views and perspectives. We will communicate and consult actively, promoting thoughtful reflection and facilitating a constructive dialogue.

Accountability: We will be fully responsible for the wise, prudent and efficient management of resources, and be accountable for all our actions.

Transparency: We will be open and transparent in our process, communications and decision-making, so that the approach is clear to all Canadians.

The work of the NWMO is subject to federal regulatory oversight and is regulated under the *Nuclear Safety and Control Act*. The NWMO's work is required to meet all applicable regulatory standards and requirements for protecting the health and safety of persons, the environment and national security, and to respect Canada's international commitments on the peaceful use of nuclear energy. For financial surety, its work is also required to be fully funded by the waste-producing organizations through independently managed trust funds.

Preface

Since May 2010, the Nuclear Waste Management Organization (NWMO) has worked collaboratively with interested communities to implement Adaptive Phased Management (APM), Canada's plan for the safe, long-term care of used nuclear fuel. At this early point in the multi-year site selection process, the focus of work is on exploring potential to meet specific requirements to safely host a deep geological repository and Centre of Expertise, the core components of Canada's plan.

Findings summarized in this document have emerged from studies conducted as part of Phase 1 of the Preliminary Assessment, the initial phase of study in Step 3 of the nine-step process for selecting a site. This document reviews the outcome of desktop studies that explored the potential to find a site that can safely and securely contain and isolate used nuclear fuel from people and the environment for the long time period required. It also summarizes learning that transpired through working with the community to build understanding about APM, and to explore the project's potential to align with the long-term vision of the community in a way that contributes to its well-being.

The Township of Ignace is one of 21 communities engaged in exploring potential interest in hosting this national infrastructure project. Findings from its Phase 1 Preliminary Assessment are intended to support the Township and the NWMO in taking stock of the community's potential to meet the requirements for hosting APM facilities. These assessments also provide the basis upon which the NWMO will identify a smaller number of communities to be the focus of the next phase of more detailed studies.

~~~~~~~~~

The journey of the Township of Ignace in the APM process began in November 2009 when the Mayor and Council approached the NWMO to learn more about the program. This request came to the NWMO in response to an open invitation to communities and groups to learn more about Canada's plan. Highlights of Ignace's engagement to date in this Learn More process are provided below.

In November 2009, community representatives, members of Council and Township staff received a briefing from the NWMO in Toronto. They also toured the Western Waste Management Facility at the Bruce generating station. In May 2010, representatives from the Township met with members of the Canadian Nuclear Safety Commission (CNSC) in Ottawa to continue their learning.

After the NWMO formally initiated the site selection process in May 2010, the Township's Council passed a resolution to request a Learn More session and an initial screening of the community's potential suitability for the project in August 2010. This request came to the NWMO in response to an open invitation to communities to learn more about APM with the understanding the community could end its involvement at any time. In September 2010, the NWMO delivered a presentation to community officials in Ignace to review the plan for conducting this initial screening and to confirm details of the work.

During the early stages of learning about APM, Ignace engaged an independent consulting firm to complete a review for the Township in October 2010. The report it produced was titled "Learn

More Project – Technical and Safety Dimensions of the Adaptive Phased Management System."

Upon completing the initial screening in March 2011, the NWMO and the contractor that conducted the work presented findings to Council. Copies of the final report (summary version, as well as detailed report) were also provided. The report's findings indicated that "the review of readily available information and application of the five initial screening criteria did not identify obvious conditions that would exclude the Township of Ignace from further consideration in the site selection process."

In October 2010, a new Mayor and Council were elected in Ignace. At their request, in March 2011 the NWMO provided a Learn More briefing in Toronto and a tour of the Pickering Waste Management Facility (PWMF) to the new Mayor, Council and Municipal staff. A delegation from Ignace also made a second visit to the CNSC's offices in Ottawa in November 2011.

The Township has actively pursued learning opportunities to become better informed about the project and nuclear waste management in general. To make information about the project and the site selection process readily available to community members, Council asked the NWMO to set up an information kiosk about the APM project in the municipal office. It was later moved to the NWMO community office.

At the invitation of Council, the NWMO convened open houses in Ignace in April and August of 2011 to review initial screening results and to share information about the project and site selection process. Invitations to these events were sent to residents of Ignace, as well as leaders of surrounding communities. Individuals and groups who met with the NWMO during these events included members of town council and staff, students, representatives from the business community, seniors, camp operators, health-care and social service providers, and representatives of local First Nations communities.

In June 2011, a small delegation from the community attended the Federation of Canadian Municipalities conference to hear from representatives of Swedish communities that were involved in a similar site selection process. Community representatives also attended meetings in the community in June 2011 by environmental groups to hear alternate perspectives. In September 2011, representatives from Ignace attended the Canadian Nuclear Society conference in Toronto to learn from the perspective of a broad range of specialists, and to hear first-hand about progress, issues and challenges associated with nuclear waste management practices in Canada and other countries. The costs associated with these learning activities were covered by the NWMO as part of a funding program provided to interested communities.

In Fall 2011, Council expressed an interest in learning more about preliminary assessments, the next step in the site selection process. At their request, in November 2011 the NWMO provided a briefing to Council that outlined what would be involved should the Council wish to proceed to this step. After further consideration, Council passed a resolution later in November 2011 expressing its interest in continuing to learn more about APM and to initiate feasibility studies by proceeding to Step 3 for the first phase of preliminary assessment activities.

Late in 2011, GCK Consulting completed a Community Sustainability vision for Ignace. GCK recommended that both the Township and the community liaison committee, once formed, should attempt to ensure residents are informed of and engaged in the siting process.

To facilitate learning and dialogue within the community, Council established the Ignace Community Nuclear Liaison Committee (ICNLC) in November 2011. The ICNLC was directed by Council to help facilitate involvement of community members in learning about the project in an open and inclusive manner, and to help inform NWMO studies. The ICNLC held its first meeting in February 2012.

Beginning in February 2012, the Council, the ICNLC and the NWMO worked together to review plans for the range of technical and social well-being studies associated with the Phase 1 assessment process. They also reviewed the resource program available to the community to support activities to learn about and reflect on its interest in the project, encourage local discussion, and engage with the NWMO as the assessment was undertaken. The community worked closely with the NWMO to plan local dialogues and engagement, as well as early outreach to surrounding communities and Aboriginal people.

To support engagement in the assessment process, the ICNLC established a monthly meeting schedule, with NWMO staff attending as requested to be part of the discussion and to work with the committee to complete preliminary assessment studies. Meetings were advertised in advance and open to the public. The committee also appointed a project coordinator, established a website and regular community newsletter, sought presentations from NWMO staff specialists about topics of interest to the committee, and helped organize open houses. At these open houses, NWMO specialists used interactive exhibits, videos, poster displays and printed materials to help explain various aspects of APM and answer questions about the project.

Working collaboratively, the Township, the ICNLC and the NWMO also undertook a wide range of outreach activities with local individuals and groups such as political leaders, first responders, educators, health-care providers, municipal staff, community group members and First Nations leaders. To support ongoing dialogue with the community, the NWMO opened a local office in the community in March 2012.

The NWMO also took part in a number of community activities, such as Silver Tops Pancake Breakfast, as a way to interact with residents and share information about the project. A broad range of community leaders was engaged through individual briefings and conversations held as part of the study process.

In September 2012, a small community delegation attended the International Conference on Geological Repositories to learn about how other countries are approaching site selection processes. In November 2012, CNSC staff made a presentation to the ICNLC.

The ICNLC actively involved the community in the development of a community profile and community well-being assessment report. Open houses were organized to share the progress of studies and learning, and to seek input from community members. Open houses were convened in the Spring of 2012 to engage community members in discussion of the work involved in Phase 1 studies and in the Fall to report on findings of work to date.

The ICNLC made a visit to the OPG interim storage facility at Darlington in February 2013, followed by a briefing with the NWMO. In April 2013, the CNSC hosted open houses for the community.

Led by the ICNLC, engagement activities in 2013 also included hosting the NWMO's Mobile Transportation Exhibit. This exhibit provided community members an opportunity to see a

licensed used fuel transportation container, and learn more about the robust regulations, policies and procedures that must be met. The exhibit's visit to the community in July 2013 coincided with the annual White Otter Days baseball tournament.

Recognizing the importance of engaging surrounding communities and Aboriginal peoples in discussion about this project, the Township and the NWMO began to reach out to groups and individuals beyond the community in a very preliminary way. This outreach included First Nations and Métis communities, and mayors and council members of neighbouring communities.

~~~~~~~~~

The objective of the site selection process, through several phases of progressively more detailed assessments, is to arrive at a single location for both the deep geological repository for Canada's used nuclear fuel and for the Centre of Expertise. The preferred site will need to ensure safety and security for people and the environment and contribute to the well-being of the area. Selecting a site will require many more years of detailed technical, scientific and social study and assessments, and much more engagement with interested communities, as well as surrounding communities and Aboriginal peoples.

With 21 communities engaged in exploring their interest and suitability for hosting APM, the site selection process must provide a basis for progressively identifying a smaller number of communities for more detailed assessment. Through increasingly more detailed studies, communities with strong potential to meet the project's specific requirements will be identified to become the focus of further assessment.

This process of stepwise reflection and decision-making will be supported by a sequence of assessments and engagement that will enable the NWMO and communities to learn more about the suitability of each potential siting area and make decisions about where to focus more detailed work. Communities may choose to end their involvement at any point during the site evaluation process until a final agreement is signed, subject to all regulatory requirements being met and regulatory approvals received.

TABLE OF CONTENTS

			Page
1.		INTRODUCTION	1
	1.1	The Purpose of This Document	1
	1.2	Towards Partnership	
	1.3	A Matter of Responsibility	2
	1.4	The Foundation of Canada's Plan	2
	1.5	The Site Selection Process	
	1.6	Initial Community Involvement	
	1.7	Approach to Preliminary Assessments	
	1.8	Next Steps	
	1.9	Moving Forward in Partnership	
	1.10	Organization of Report	11
2.		INTRODUCTION TO THE TOWNSHIP OF IGNACE	13
3.		PRELIMINARY ASSESSMENT OF ENGINEERING	17
	3.1	Engineering Assessment Approach	17
	3.2	Characteristics of the Material to Be Managed: Used Nuclear Fuel	
	3.3	Conceptual Description of the APM Facility	18
	3.4	APM Surface Facilities	19
	3.4.1	Used Fuel Container	20
	3.4.2	Used Fuel Packaging Plant	21
	3.4.3	Sealing Materials Production Plants	
	3.4.4	Shafts and Hoists	
	3.5	Underground Facilities	
	3.6	Centre of Expertise	
	3.7	Engineering Feasibility in the Ignace Area	
	3.8	Engineering Costs for Ignace	
	3.9	Engineering Findings	29
4.		PRELIMINARY ASSESSMENT OF GEOSCIENTIFIC SUITABILITY	30
	4.1	Geoscientific Preliminary Assessment Approach	30
	4.2	Geoscientific Site Evaluation Factors	
	4.3	Geoscientific Characteristics of the Ignace Area	
	4.3.1	Physical Geography	
	4.3.2	Bedrock Geology	
	4.3.3	Quaternary Geology	
	4.3.4	Structural Geology	
	4.3.4.1	Mapped Faults	
	4.3.4.2	Lineament Interpretation	
	4.3.5	Erosion	
	4.3.6	Seismicity and Neotectonics	
	4.3.6.1	Seismicity	
	4.3.6.2	Neotectonic Activity	
	4.3.7	Hydrogeology	
	4.3.7.1 4.3.7.2	Overburden Aquifers	
	4.3.7.2	Bedrock Aquifers	
	4.3.7.3 4.3.8	Regional Groundwater Flow	
	4.J.Ø	Hydrogeochemistry	ర/

	4.3.9	Natural Resources	38
	4.3.10	Geomechanical and Thermal Properties	38
	4.4	Potential Geoscientific Suitability of the Ignace Area	39
	4.4.1	Potential for Finding General Potentially Suitable Areas	39
	4.4.1.1	General Potentially Suitable Areas Within the Revell Batholith	40
	4.4.1.2	General Potentially Suitable Areas Within the Basket Lake Batholith	
	4.4.1.3	General Potentially Suitable Areas Within the Indian Lake Batholith	42
	4.4.1.4	Other Areas	
	4.4.2	Evaluation of General Potentially Suitable Areas in the Ignace Area	43
	4.4.2.1	Safe Containment and Isolation of Used Nuclear Fuel	43
	4.4.2.2	Long-Term Resilience to Future Geological Processes and Climate Change	44
	4.4.2.3	Safe Construction, Operation and Closure of the Repository	
	4.4.2.4	Isolation of Used Fuel From Future Human Activities	
	4.4.2.5	Amenability to Site Characterization and Data Interpretation Activities	46
	4.5	Geoscientific Preliminary Assessment Findings	
5.		PRELIMINARY ENVIRONMENT AND SAFETY ASSESSMENT	
•			
	5.1	Environment and Safety Assessment Approach	
	5.2	Description of the Environment	
	5.2.1	Communities and Infrastructure	
	5.2.2	Natural Environment	
	5.2.3	Natural Hazards	
	5.2.4	Environment Summary	63
	5.3	Potential Environmental Effects	
	5.3.1	Potential Effects During the Site Selection Process	
	5.3.2	Potential Effects During Construction	
	5.3.3	Potential Effects During Operation	
	5.3.4	Potential Effects During Decommissioning and Closure	
	5.3.5	Potential Effects During Monitoring	
	5.4	Postclosure Safety	
	5.4.1	Postclosure Performance	
	5.4.2	Postclosure Assessment	74
	5.5	Climate Change Considerations	76
	5.5.1	Near-Term Climate Change	76
	5.5.2	Glaciation	
	5.6	Environment and Safety Findings	78
6.		PRELIMINARY ASSESSMENT OF TRANSPORTATION	81
	6.1	Transportation Assessment Approach	81
	6.2	Regulatory Framework	
	6.2.1	Canadian Nuclear Safety Commission	
	6.2.2	Transport Canada	
	6.2.3	Provincial and Local Safety Responsibilities	
	6.3	Transportation Safety	
	6.3.1	Used CANDU Nuclear Fuel	
	6.3.2	Used Fuel Transportation Package	
	6.3.3	Commercial Vehicle Safety	
	6.3.4	Radiological Safety	
	6.3.5	Radiological Dose	
	6.4	Used Fuel Quantities and Transport Frequency	

	6.5	Used Fuel Transportation Experience	87
	6.6	Transportation Operations	88
	6.6.1	Responsibility	88
	6.6.2	Communications	88
	6.6.3	Security	89
	6.6.4	Emergency Response Planning	89
	6.7	Transportation Logistics to Ignace	89
	6.7.1	Existing Transport Infrastructure	91
	6.7.2	Road Transport From Interim Storage to a Repository	91
	6.7.3	Railroad Transport From Interim Storage to a Repository	93
	6.7.4	Weather	94
	6.7.5	Carbon Footprint	95
	6.7.6	Conventional Accidents	95
	6.7.7	Transportation Costs to Ignace	95
	6.8	Transportation Findings	96
_			404
7.		PRELIMINARY SOCIAL, ECONOMIC AND CULTURAL ASSESSMENT	101
	7.1	Approach to Community Well-Being Assessment	101
	7.1.1	Activities to Explore Community Well-Being	
	7.1.2	Assumptions of the APM Project – Drivers of Community Well-Being	102
	7.2	Community Well-Being Assessment – Implications of the APM Project	t for
		Ignace	104
	7.2.1	Community Aspirations and Values	104
	7.2.2	Implications for Human Assets	105
	7.2.3	Implications for Economic Assets	
	7.2.4	Implications for Infrastructure	109
	7.2.5	Implications for Social Assets	110
	7.2.6	Implications for Natural Environment	
	7.2.7	Summary of APM and its Implications for Ignace	112
	7.3	Criteria to Assess Factors Beyond Safety – Summary in Ignace	
	7.4	Overview of Engagement in Ignace	
	7.4.1	Summary of Issues and Questions Raised	
	7.5	Community Well-Being – Summary Findings	120
8.		REFLECTION ON POTENTIAL SUITABILITY	122
0.			
	8.1	Early Findings	
	8.2	Preliminary Conclusions	
	8.3	Observations About Suitability	
	8.3.1	General Observations	
	8.3.2	Uncertainties and Challenges	
	8.4	Partnership	
	8.5	The Way Forward	128
9.		REFERENCES	120
Э.		INDI LINDING	129
10		GLOSSARY	138

LIST OF TABLES

Page

able 1-1: Steps in the Site Selection Process – At a Glance	
able 3-1: Estimated Expenditures by Implementation Phase	
able 4-1: Water Well Record Summary for the Ignace Area	
able 5-1: Summary of Environmental Features Within the Ignace Area	63
able 5-2: Potential Interactions With the Biophysical Environment During Site Selection	
Process	
able 5-3: Potential Interactions With the Biophysical Environment During Construction	
able 5-4: Potential Interactions With the Biophysical Environment During Operation	71
able 5-5: Potential Interactions With the Biophysical Environment During Decommissioning	
and Closure Activities	
able 6-1: Maximum Public Individual Dose Due to Used Fuel Transported by Road	
able 6-2: Estimated Used Fuel Quantities by Owner	
able 6-3: Transport Summary From Interim Storage Sites to Ignace, Ontario	
able 6-4: All Road Transport From Interim Storage Sites to Ignace, Ontario	
able 6-5: Mostly Rail Transport From Interim Storage Sites to Ignace, Ontario	
able 6-6: Used Fuel Transportation Program Costs – 4.6 Million Bundles	
able 7-1: On-Site Workforce	
able 7-2: Overall Community Well-Being Implications	
able 7-3: Summary Table of Criteria to Assess Factors Beyond Safety	117
LIST OF FIGURES	
	Page
	_
aura 1-1: Communities Currently Involved in the Site Selection Process	6
gure 1-1: Communities Currently Involved in the Site Selection Process	6 გ
gure 1-2: The Phase 1 Preliminary Assessment Studies	8
gure 1-2: The Phase 1 Preliminary Assessment Studiesgure 2-1: Ignace and Surrounding Lands	8 14
gure 1-2: The Phase 1 Preliminary Assessment Studiesgure 2-1: Ignace and Surrounding Landsgure 3-1: CANDU Fuel Bundle	8 14 17
gure 1-2: The Phase 1 Preliminary Assessment Studiesgure 2-1: Ignace and Surrounding Landsgure 3-1: CANDU Fuel Bundlegure 3-2: Illustration of an APM Facility	8 14 17 19
gure 1-2: The Phase 1 Preliminary Assessment Studiesgure 2-1: Ignace and Surrounding Landsgure 3-1: CANDU Fuel Bundlegure 3-2: Illustration of an APM Facilitygure 3-3: APM Surface Facilities	8 14 17 19
gure 1-2: The Phase 1 Preliminary Assessment Studies gure 2-1: Ignace and Surrounding Lands gure 3-1: CANDU Fuel Bundle gure 3-2: Illustration of an APM Facility gure 3-3: APM Surface Facilities gure 3-4: Used Fuel Container for a Deep Geological Repository	8 14 17 19 20
gure 1-2: The Phase 1 Preliminary Assessment Studies gure 2-1: Ignace and Surrounding Lands gure 3-1: CANDU Fuel Bundle gure 3-2: Illustration of an APM Facility gure 3-3: APM Surface Facilities gure 3-4: Used Fuel Container for a Deep Geological Repository gure 3-5: Conceptual Layout of a Used Fuel Packaging Plant	8 14 17 19 20 21
gure 1-2: The Phase 1 Preliminary Assessment Studies gure 2-1: Ignace and Surrounding Lands gure 3-1: CANDU Fuel Bundle gure 3-2: Illustration of an APM Facility gure 3-3: APM Surface Facilities gure 3-4: Used Fuel Container for a Deep Geological Repository gure 3-5: Conceptual Layout of a Used Fuel Packaging Plant gure 3-6: Example of a Large Press for the Sealing Materials Compaction Plant	8 14 19 20 21 22
gure 1-2: The Phase 1 Preliminary Assessment Studies gure 2-1: Ignace and Surrounding Lands gure 3-1: CANDU Fuel Bundle gure 3-2: Illustration of an APM Facility gure 3-3: APM Surface Facilities gure 3-4: Used Fuel Container for a Deep Geological Repository gure 3-5: Conceptual Layout of a Used Fuel Packaging Plant gure 3-6: Example of a Large Press for the Sealing Materials Compaction Plant gure 3-7: In-Floor Borehole Placement of Used Fuel Containers	8 14 19 20 21 22
gure 1-2: The Phase 1 Preliminary Assessment Studies gure 2-1: Ignace and Surrounding Lands gure 3-1: CANDU Fuel Bundle gure 3-2: Illustration of an APM Facility gure 3-3: APM Surface Facilities gure 3-4: Used Fuel Container for a Deep Geological Repository gure 3-5: Conceptual Layout of a Used Fuel Packaging Plant gure 3-6: Example of a Large Press for the Sealing Materials Compaction Plant gure 3-7: In-Floor Borehole Placement of Used Fuel Containers gure 3-8: Example Underground Layout for a Deep Geological Repository	8 17 19 20 21 23 25
gure 1-2: The Phase 1 Preliminary Assessment Studies gure 2-1: Ignace and Surrounding Lands gure 3-1: CANDU Fuel Bundle gure 3-2: Illustration of an APM Facility gure 3-3: APM Surface Facilities gure 3-4: Used Fuel Container for a Deep Geological Repository gure 3-5: Conceptual Layout of a Used Fuel Packaging Plant gure 3-6: Example of a Large Press for the Sealing Materials Compaction Plant gure 3-7: In-Floor Borehole Placement of Used Fuel Containers. gure 3-8: Example Underground Layout for a Deep Geological Repository gure 3-9: APM Cost Estimate for a Deep Geological Repository in Ignace.	8 14 17 20 21 22 25 25
gure 1-2: The Phase 1 Preliminary Assessment Studies gure 2-1: Ignace and Surrounding Lands gure 3-1: CANDU Fuel Bundle gure 3-2: Illustration of an APM Facility gure 3-3: APM Surface Facilities gure 3-4: Used Fuel Container for a Deep Geological Repository gure 3-5: Conceptual Layout of a Used Fuel Packaging Plant gure 3-6: Example of a Large Press for the Sealing Materials Compaction Plant gure 3-7: In-Floor Borehole Placement of Used Fuel Containers gure 3-8: Example Underground Layout for a Deep Geological Repository gure 3-9: APM Cost Estimate for a Deep Geological Repository in Ignace gure 4-1: Township of Ignace and Surrounding Area	8 14 17 20 21 22 25 26
gure 1-2: The Phase 1 Preliminary Assessment Studies gure 2-1: Ignace and Surrounding Lands gure 3-1: CANDU Fuel Bundle gure 3-2: Illustration of an APM Facility gure 3-3: APM Surface Facilities gure 3-4: Used Fuel Container for a Deep Geological Repository gure 3-5: Conceptual Layout of a Used Fuel Packaging Plant gure 3-6: Example of a Large Press for the Sealing Materials Compaction Plant gure 3-7: In-Floor Borehole Placement of Used Fuel Containers. gure 3-8: Example Underground Layout for a Deep Geological Repository gure 3-9: APM Cost Estimate for a Deep Geological Repository in Ignace.	8 14 19 20 22 25 25 29 49
gure 1-2: The Phase 1 Preliminary Assessment Studies	8 14 17 20 21 22 25 26 29 50
gure 1-2: The Phase 1 Preliminary Assessment Studies gure 2-1: Ignace and Surrounding Lands gure 3-1: CANDU Fuel Bundle gure 3-2: Illustration of an APM Facility gure 3-3: APM Surface Facilities gure 3-4: Used Fuel Container for a Deep Geological Repository gure 3-5: Conceptual Layout of a Used Fuel Packaging Plant gure 3-6: Example of a Large Press for the Sealing Materials Compaction Plant gure 3-7: In-Floor Borehole Placement of Used Fuel Containers gure 3-8: Example Underground Layout for a Deep Geological Repository gure 3-9: APM Cost Estimate for a Deep Geological Repository in Ignace gure 4-1: Township of Ignace and Surrounding Area gure 4-2: Elevation and Major Topographic Features of the Ignace Area gure 4-3: Bedrock Geology of the Ignace Area	8 14 17 20 21 23 25 29 49 51
gure 1-2: The Phase 1 Preliminary Assessment Studies gure 2-1: Ignace and Surrounding Lands gure 3-1: CANDU Fuel Bundle gure 3-2: Illustration of an APM Facility gure 3-3: APM Surface Facilities gure 3-4: Used Fuel Container for a Deep Geological Repository gure 3-5: Conceptual Layout of a Used Fuel Packaging Plant gure 3-6: Example of a Large Press for the Sealing Materials Compaction Plant gure 3-7: In-Floor Borehole Placement of Used Fuel Containers gure 3-8: Example Underground Layout for a Deep Geological Repository gure 3-9: APM Cost Estimate for a Deep Geological Repository in Ignace gure 4-1: Township of Ignace and Surrounding Area gure 4-2: Elevation and Major Topographic Features of the Ignace Area gure 4-3: Bedrock Geology of the Ignace Area gure 4-4: Quaternary Geology of the Ignace Area gure 4-5: Surficial Lineaments of the Ignace Area	8 14 19 21 22 23 26 29 51 52 53
gure 1-2: The Phase 1 Preliminary Assessment Studies gure 2-1: Ignace and Surrounding Lands gure 3-1: CANDU Fuel Bundle gure 3-2: Illustration of an APM Facility gure 3-3: APM Surface Facilities gure 3-4: Used Fuel Container for a Deep Geological Repository gure 3-5: Conceptual Layout of a Used Fuel Packaging Plant gure 3-6: Example of a Large Press for the Sealing Materials Compaction Plant gure 3-7: In-Floor Borehole Placement of Used Fuel Containers gure 3-8: Example Underground Layout for a Deep Geological Repository gure 3-9: APM Cost Estimate for a Deep Geological Repository in Ignace gure 4-1: Township of Ignace and Surrounding Area gure 4-2: Elevation and Major Topographic Features of the Ignace Area gure 4-3: Bedrock Geology of the Ignace Area gure 4-4: Quaternary Geology of the Ignace Area gure 4-5: Surficial Lineaments of the Ignace Area	8 14 19 21 22 23 26 29 51 52 53
gure 1-2: The Phase 1 Preliminary Assessment Studies gure 2-1: Ignace and Surrounding Lands gure 3-1: CANDU Fuel Bundle gure 3-2: Illustration of an APM Facility gure 3-3: APM Surface Facilities gure 3-4: Used Fuel Container for a Deep Geological Repository gure 3-5: Conceptual Layout of a Used Fuel Packaging Plant gure 3-6: Example of a Large Press for the Sealing Materials Compaction Plant gure 3-7: In-Floor Borehole Placement of Used Fuel Containers gure 3-8: Example Underground Layout for a Deep Geological Repository gure 3-9: APM Cost Estimate for a Deep Geological Repository in Ignace gure 4-1: Township of Ignace and Surrounding Area gure 4-2: Elevation and Major Topographic Features of the Ignace Area gure 4-3: Bedrock Geology of the Ignace Area gure 4-4: Quaternary Geology of the Ignace Area gure 4-5: Surficial Lineaments of the Ignace Area gure 4-6: Geophysical Lineaments of the Ignace Area gure 4-7: Historical Earthquakes Records of the Ignace Area 1985—2011 gure 4-8: Mineral Resources in the Ignace Area	8 14 17 20 21 22 23 25 29 50 51 52 53
gure 1-2: The Phase 1 Preliminary Assessment Studies gure 2-1: Ignace and Surrounding Lands gure 3-1: CANDU Fuel Bundle gure 3-2: Illustration of an APM Facility gure 3-3: APM Surface Facilities gure 3-4: Used Fuel Container for a Deep Geological Repository gure 3-5: Conceptual Layout of a Used Fuel Packaging Plant gure 3-6: Example of a Large Press for the Sealing Materials Compaction Plant gure 3-7: In-Floor Borehole Placement of Used Fuel Containers gure 3-8: Example Underground Layout for a Deep Geological Repository gure 3-9: APM Cost Estimate for a Deep Geological Repository in Ignace gure 4-1: Township of Ignace and Surrounding Area gure 4-2: Elevation and Major Topographic Features of the Ignace Area gure 4-3: Bedrock Geology of the Ignace Area gure 4-4: Quaternary Geology of the Ignace Area gure 4-5: Surficial Lineaments of the Ignace Area gure 4-6: Geophysical Lineaments of the Ignace Area gure 4-7: Historical Earthquakes Records of the Ignace Area 1985–2011 gure 4-8: Mineral Resources in the Ignace Area	8 14 19 21 22 23 26 51 51 52 53 55 55
gure 1-2: The Phase 1 Preliminary Assessment Studies gure 2-1: Ignace and Surrounding Lands gure 3-1: CANDU Fuel Bundle gure 3-2: Illustration of an APM Facility gure 3-3: APM Surface Facilities gure 3-4: Used Fuel Container for a Deep Geological Repository gure 3-5: Conceptual Layout of a Used Fuel Packaging Plant gure 3-6: Example of a Large Press for the Sealing Materials Compaction Plant gure 3-7: In-Floor Borehole Placement of Used Fuel Containers gure 3-8: Example Underground Layout for a Deep Geological Repository gure 3-9: APM Cost Estimate for a Deep Geological Repository in Ignace gure 4-1: Township of Ignace and Surrounding Area gure 4-2: Elevation and Major Topographic Features of the Ignace Area gure 4-3: Bedrock Geology of the Ignace Area gure 4-4: Quaternary Geology of the Ignace Area gure 4-5: Surficial Lineaments of the Ignace Area gure 4-6: Geophysical Lineaments of the Ignace Area gure 4-7: Historical Earthquakes Records of the Ignace Area gure 4-8: Mineral Resources in the Ignace Area gure 4-9: Geoscientific Characteristics of the Ignace Area gure 4-9: Geoscientific Characteristics of the Ignace Area	8 14 19 21 22 23 26 52 51 52 53 54 55 57
gure 1-2: The Phase 1 Preliminary Assessment Studies gure 2-1: Ignace and Surrounding Lands gure 3-1: CANDU Fuel Bundle gure 3-2: Illustration of an APM Facility gure 3-3: APM Surface Facilities gure 3-4: Used Fuel Container for a Deep Geological Repository gure 3-5: Conceptual Layout of a Used Fuel Packaging Plant gure 3-6: Example of a Large Press for the Sealing Materials Compaction Plant gure 3-7: In-Floor Borehole Placement of Used Fuel Containers gure 3-8: Example Underground Layout for a Deep Geological Repository gure 3-9: APM Cost Estimate for a Deep Geological Repository in Ignace gure 4-1: Township of Ignace and Surrounding Area gure 4-2: Elevation and Major Topographic Features of the Ignace Area gure 4-3: Bedrock Geology of the Ignace Area gure 4-4: Quaternary Geology of the Ignace Area gure 4-5: Surficial Lineaments of the Ignace Area gure 4-6: Geophysical Lineaments of the Ignace Area gure 4-7: Historical Earthquakes Records of the Ignace Area 1985–2011 gure 4-8: Mineral Resources in the Ignace Area	8 14 19 20 21 23 25 29 50 51 53 54 55 57

Figure 6-2: Example Transport Processes for Used Nuclear Fuel	90
Figure 6-3: Highway 17, Trans-Canada Highway and CPR Switch Yard in Ignace	
Figure 7-1: Direct and Indirect Effects From the Project	

1. INTRODUCTION

1.1 The Purpose of This Document

Since May 2010, the Nuclear Waste Management Organization (NWMO) has worked with interested communities to implement Adaptive Phased Management (APM), Canada's plan for the long-term care of used nuclear fuel. Over the past two years, the NWMO has worked collaboratively with interested communities to begin to explore their potential to meet site selection requirements for locating the deep geological repository and Centre of Expertise, the core components of Canada's plan.

Following a road map for decision-making that was developed collaboratively through two years of public engagement, the site selection process is now advancing through a multi-year series of steps and engagement to ensure, above all, that the site which is selected is safe and secure, and meets the highest scientific, professional and ethical standards.

This document, together with a series of supporting reports, captures learning to date from the Phase 1 Preliminary Assessment conducted with the Township of Ignace, Ontario.

Findings summarized in this document have emerged from studies conducted as part of Phase 1 of the Preliminary Assessment – the initial phase of study in Step 3 of the nine-step site selection process. The document reviews the outcome of desktop studies that explored the potential to find a site which can safely and securely contain and isolate used nuclear fuel from people and the environment for the long time period required. It also summarizes the learning that has emerged through working with the community to help them understand the safety of the project, and explore the potential for the project to align with the values and aspirations of the community over the long term and contribute to the well-being of the community and area.

The findings presented in this Phase 1 report are intended to provide input to early stock-taking of the potential for the community to meet the requirements to host the APM facilities. It is also intended to be an aid in NWMO decision-making to identify the smaller number of communities as the focus of more detailed Phase 2 studies, should the community be willing to continue in the process.

1.2 Towards Partnership

Although the focus of this assessment is the Township of Ignace, it is understood that a broader partnership involving surrounding communities and Aboriginal peoples would be needed in order for the project to proceed in this or any other area.

Through working with Ignace and other communities involved in the site selection process in Phase 1 activities, and initial outreach with surrounding communities and Aboriginal peoples, the nature and shape of the partnerships required to implement the APM Project is beginning to emerge. This project will only proceed with the involvement of the interested community, surrounding communities and potentially affected Aboriginal peoples in an area working in partnership to implement the project.

1.3 A Matter of Responsibility

For decades, Canadians have been using electricity generated by nuclear power reactors in Ontario, Quebec and New Brunswick. Just over 2 million used fuel bundles have been produced. When used nuclear fuel is removed from a reactor, it is considered a waste product, is radioactive and requires careful management. Although its radioactivity decreases with time, chemical toxicity persists and the used fuel will remain a potential health risk to people and the environment for many hundreds of thousands of years. Canada's used nuclear fuel is now safely stored on an interim basis at licensed facilities located where it is produced. Putting in place a plan for the long-term, safe and secure management of used nuclear fuel for the protection of people and the environment is an important responsibility that Canadians share. Through dialogues with citizens and Aboriginal peoples across Canada, the NWMO has heard that this generation wants to move forward in dealing with our used nuclear fuel, believing it to be imprudent and unfair to future generations to wait any longer.

1.4 The Foundation of Canada's Plan

The Government of Canada selected Canada's plan for the long-term management of used nuclear fuel in 2007. The plan, called Adaptive Phased Management, involves the development of a large national infrastructure project in an informed and willing host community. The project involves the long-term containment and isolation of used nuclear fuel from people and the environment in a deep geological repository in a suitable rock formation. It also involves the development of a Centre of Expertise and transportation plan.

As required by the *Nuclear Fuel Waste Act*, 2002, the NWMO is responsible for implementing Canada's Plan. The NWMO is committed to carrying out its work collaboratively with interested and affected citizens and organizations in a manner that is socially acceptable, technically sound, environmentally responsible and economically feasible.

Adaptive Phased Management (APM) – At a Glance:

- Was developed through a nationwide dialogue between 2002 and 2005
- Was selected as Canada's plan by the Government of Canada in 2007, consistent with the Nuclear Fuel Waste Act
- Key features include:
 - Safe and secure centralized containment and isolation of used nuclear fuel in a repository deep underground in a suitable rock formation
 - A series of steps and clear decision points that can be adapted over time
 - An open, inclusive and fair siting process to identify an informed and willing host community
 - Opportunities for people and communities to be involved throughout the implementation process
 - Optional temporary shallow storage at the central site, if needed
 - Long-term stewardship through the continuous monitoring of used fuel
 - Ability to retrieve the used fuel over an extended period should there be a need to access the waste or take advantage of new technologies
 - Financial surety and long-term program funding to ensure the necessary money will be available for the long-term care of used nuclear fuel

1.5 The Site Selection Process

Through a collaborative process in 2008 and 2009, the NWMO worked with interested Canadians to develop the decision-making framework for selecting a site for the project. The site selection process is laid out in the NWMO's document: "Moving Forward Together: Process for Selecting a Site for Canada's Deep Geological Repository for Used Nuclear Fuel" (NWMO, 2010).

The site selection process is designed to ensure safety, security and protection of people and the environment. Reflecting the guidance provided by Canadians, the site selection process is built on a set of principles that reflects the values and priorities of Canadians on this issue. The process also contains a number of steps that these Canadians told us need to be part of the decision-making process to ensure it is an appropriate one for Canada, as set out in the table on the next pages.

Phase 1 Preliminary Assessments are conducted as part of Step 3 activities early in the site selection process. Several additional steps must be completed over the course of the next several years before a preferred site will be identified and environmental assessment and regulatory review will be sought. Interested communities may leave the site selection process at

any time during this process until a final agreement is signed, subject to all regulatory requirements being met and regulatory approval received.

It is fundamental to the siting process that only an informed and willing community be selected to host the project as evidenced by a compelling demonstration of willingness involving community residents. The project will only be implemented in an area in which robust safety requirements can be met and well-being will be fostered.

Table 1-1: Steps in the Site Selection Process – At a Glance

Getting Ready	The NWMO publishes the finalized siting process, having briefed provincial governments, the Government of Canada, national and provincial Aboriginal organizations, and regulatory agencies on the NWMO's activities. The NWMO will continue briefings throughout the siting process to ensure new information is made available and requirements which might emerge are addressed.
Step 1	The NWMO initiates the siting process with a broad program to provide information, answer questions and build awareness among Canadians about the project and siting process. Awareness-building activities will continue throughout the full duration of the siting process.
Step 2	Communities identify their interest in learning more, and the NWMO provides detailed briefing. An initial screening is conducted. At the request of the community, the NWMO will evaluate the potential suitability of the community against a list of initial screening criteria.
Step 3	For interested communities, a preliminary assessment of potential suitability is conducted. At the request of the community, the NWMO will conduct a feasibility study collaboratively with the community to determine whether a site has the potential to meet the detailed requirements for the project. Regional engagement will be initiated, and an initial review of transportation considerations will be conducted. Interested communities will be encouraged to inform surrounding communities, including potentially affected Aboriginal communities and governments, as early as possible to facilitate their involvement.
	Phase 1: For interested communities passing the Initial Screening, a preliminary desktop assessment is conducted. Some communities may be screened out based on these assessments (one year or more).
	Phase 2: Field investigations and expanded regional engagement proceed with smaller number of communities (three to four years).
Step 4	For interested communities, potentially affected surrounding communities are engaged if they have not been already, and detailed site evaluations are completed. In this step, the NWMO will select one or more suitable sites from communities expressing formal interest for regional study and/or detailed multi-year site evaluations. The NWMO will work collaboratively with these communities to engage potentially affected surrounding communities, Aboriginal governments and the provincial government in a study of health, safety, environment, social, economic and cultural effects of the project at a broader regional level (Regional Study), including effects that may be associated with transportation. Involvement will continue throughout the siting process as decisions are made about how the project will be implemented.

Step 9	Construction and operation of the facility.
Step 8	Construction and operation of an underground demonstration facility proceeds.
Step 7	Regulatory authorities review the safety of the project through an independent, formal and public process, and if all requirements are satisfied, give their approvals to proceed. The implementation of the deep geological repository will be regulated under the <i>Nuclear Safety and Control Act</i> and its associated regulations to protect the health, safety and security of Canadians and the environment, and to respect Canada's international commitments on the peaceful use of nuclear energy. Regulatory requirements will be observed throughout all previous steps in the siting process. The documentation produced through previous steps, as well as other documentation that will be required for a licence application, will be formally reviewed by regulatory authorities at this step through an Environmental Assessment, and if this assessment is successful, then licensing hearings related to site preparation (and possible construction) of facilities associated with the project. Various aspects of transportation of used nuclear fuel will also need to be approved by regulatory authorities.
Step 6	The NWMO and the community with the preferred site enter into a formal agreement to host the project. The NWMO selects the preferred site, and the NWMO and community ratify a formal agreement.
Step 5	Communities with confirmed suitable sites decide whether they are willing to accept the project and propose the terms and conditions on which they would have the project proceed.

1.6 Initial Community Involvement

Communities involved in this stage of work entered the site selection process by expressing interest in learning more about Canada's plan for the long-term management of used nuclear fuel and the APM Project (Step 2) as part of an open invitation process.

With this expression of interest, the NWMO undertook an Initial Screening as part of Step 2 studies and began working with the community as they learned about the project and reflected upon their interest in it. The purpose of the Initial Screening was to determine whether, based on readily available information and five screening criteria, there were any obvious conditions that would exclude the community from further consideration in the site selection process.

For communities that successfully completed an Initial Screening and decided to enter Step 3 of the site selection process (Preliminary Assessments), the NWMO began working with the community to conduct a preliminary assessment. The purpose of Preliminary Assessments is to continue the learning and reflection process within the community, begin to involve surrounding communities and Aboriginal peoples in the process, and further explore the potential for the community to meet the detailed requirements for the project with more detailed scientific and technical studies.

Currently, there are 21 communities involved in the site selection process (20 are in Step 3; one is in Step 2). Figure 1-1 maps the locations of these communities in Saskatchewan and Ontario.



Figure 1-1: Communities Currently Involved in the Site Selection Process

1.7 Approach to Preliminary Assessments

Preliminary Assessments address siting factors and criteria as described in the NWMO's document: "Moving Forward Together: Process for Selecting a Site for Canada's Deep Geological Repository for Used Nuclear Fuel" (NWMO, 2010). Preliminary Assessment studies in Step 3 of the siting process are being conducted in two phases, with the opportunity for stocktaking by both the community and the NWMO throughout.

Phase 1: Assessments are conducted with all communities that successfully completed an Initial Screening and asked to be the focus of a Preliminary Assessment. This phase involves desktop studies to explore the potential to meet safety requirements, and includes studies of engineering, geoscientific suitability, environment and safety, and transportation. This phase also involves community-learning about the project, and engagement and reflection on the potential for the project to foster the well-being of the community and fit with its long-term vision. Working with communities, this phase also explores early indications as to whether it would be possible to sustain interest in learning through subsequent phases of work required to support informed decision-making and a compelling demonstration of willingness at a future stage. This phase begins to involve surrounding communities and Aboriginal peoples in a dialogue about the project that would continue in future phases. This phase of work is completed in a year or more.

• Phase 2: Assessments are conducted with a smaller number of interested communities selected by the NWMO based on the outcome of Phase 1 studies. Phase 2 work will further assess potentially suitable areas through detailed technical studies and field investigations. This phase also involves more detailed exploration of the potential to foster the well-being of the community. Learning and engagement are expanded to involve surrounding communities and Aboriginal peoples in exploring the potential to foster the well-being of the larger area, interest in the project, and the foundation to work together in partnership to implement the project. Together, the NWMO, potentially suitable communities, surrounding communities and Aboriginal peoples will reflect upon the suitability of the community and area to host the APM Project. Phase 2 Preliminary Assessments are expected to require approximately three to four years to complete.

The focus of the preliminary assessments to date has been on Phase 1. The two-phased approach to assessments is discussed in "*Preliminary Assessment of Potential Suitability – Feasibility Studies*" (NWMO, 2011).

The NWMO has adopted an integrated approach to Preliminary Assessments, with assessments focused on safety and community well-being through study of many technical, scientific and social requirements for the project.

In assessing the siting factors and criteria, four overarching research questions have guided this early phase of Preliminary Assessment, and have been a focus of reflection by both the NWMO and the community. These questions are discussed in more detail in *Preliminary Assessment of Potential Suitability – Feasibility Studies* (NWMO, 2011).

 Safety, security and protection of people and the environment are central to the siting process. Is there potential to find a safe site?

Safety was examined through several perspectives:

- Potential to find a site with suitable geology.
- Potential to safely construct the facility at the potential site.
- Potential for safe and secure transportation to the potential site.
- Potential to manage any environmental effects and to ensure safety of people and the environment.
- 2. The project will be implemented in a way that will foster long-term well-being of the community. Is there potential to foster the well-being of the community through the implementation of the project, and what might need to be put in place (e.g. infrastructure, resources, planning initiatives) to ensure this outcome?
- 3. At a later step in the process, the community must demonstrate it is informed and willing to host the project. Is there potential for citizens in the community to continue to be interested in exploring this project through subsequent steps in the site selection process?

4. The project will be implemented in a way that will foster the long-term well-being of the surrounding area. Is there potential to foster the well-being of the surrounding area and to establish the foundation to move forward with the project?

These broad questions were addressed through a series of studies as outlined in the following figure.

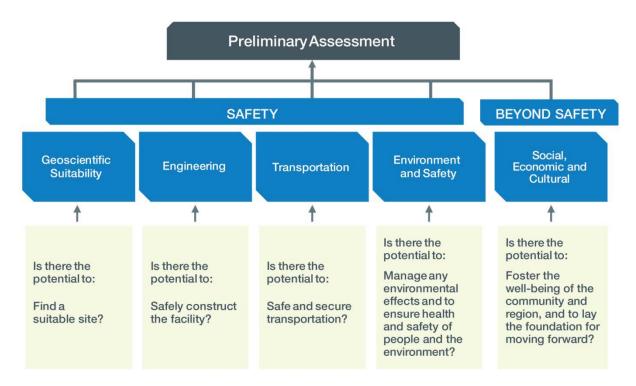


Figure 1-2: The Phase 1 Preliminary Assessment Studies

In Phase 1, studies have involved a range of activities. Some activities have been completed by expert consultants, such as the assessment of the geological characteristics of the area, which is one of several studies focused on assessing the potential to find a safe site. Other activities were completed in partnership with the community; for instance, exploring the potential for the project to be implemented in a way that contributes to the long-term well-being of the community. Throughout, the NWMO has worked with community leaders to engage residents, and begin to reach out to surrounding communities, Aboriginal peoples and others in the area to involve them in the work. In Phase 2, these studies will be expanded through commencement of fieldwork and broadened engagement with communities progressing to Phase 2.

As discussed in the NWMO site selection process, the suitability of potential sites is assessed against a number of site evaluation factors, organized under six safety functions a site would need to satisfy to be considered suitable (NWMO, 2010). Phase 1 safety assessment studies initiated exploration of a subset of these factors using a desktop study approach. Phase 2 assessments will include field studies and borehole investigation, which will allow for a

broadening of the assessment to more comprehensively address the evaluation factors. The six safety evaluation factors are:

- Safe containment and isolation of used nuclear fuel: Are the characteristics of the
 rock at the site appropriate to ensuring long-term containment and isolation of used
 nuclear fuel from humans, the environment and surface disturbances caused by
 human activities and natural events?
- Long-term resilience to future geological processes and climate change: Is the
 rock formation at the siting area geologically stable and likely to remain stable over the
 very long term in a manner that will ensure the repository will not be substantially
 affected by geological and climate change process such as earthquakes and glacial
 cycles?
- **Safe construction, operation and closure of the repository**: Are conditions at the site suitable for the safe construction, operation and closure of the repository?
- **Isolation of used fuel from future human activities:** Is human intrusion at the site unlikely, for instance through future exploration or mining?
- Amenable to site characterization and data interpretation activities: Can the geologic conditions at the site be practically studied and described on dimensions that are important for demonstrating long-term safety?
- **Safe transportation:** Does the site have a route that exists or is amenable to being created that enables the safe and secure transportation of used fuel from storage sites to the repository site?

A number of factors beyond safety were identified for assessment of the potential for the project to foster the well-being of the interested community (NWMO, 2010). Phase 1 community well-being studies were focused on each community that expressed interest in learning about the project. For this reason, the studies addressed the subset of factors pertaining to the community. Phase 2 studies are designed to expand the assessment to consider factors related to the surrounding area, including surrounding communities and Aboriginal peoples. The factors beyond safety are:

- Potential social, economic and cultural effects during the implementation phase of the project, including factors identified by Aboriginal Traditional Knowledge.
- Potential for enhancement of the community's and the region's long-term sustainability through implementation of the project, including factors identified by Aboriginal Traditional Knowledge.
- Potential to avoid ecologically sensitive areas and locally significant features, including factors identified by Aboriginal Traditional Knowledge.
- Potential for physical and social infrastructure to adapt to changes resulting from the project.
- Potential to avoid or minimize effects of the transportation of used nuclear fuel from existing storage facilities to the repository site.

In order to ensure a broad, inclusive and holistic approach to assessment in these areas, a community well-being framework was identified to help understand and assess the potential effects of the APM Project. This framework was used to help explore the project, understand how the community and the surrounding area may be affected should the project be implemented in the area, and identify opportunities to leverage the project to achieve other objectives important to people in the area.

1.8 Next Steps

The objective of the site selection process, through several phases of progressively more detailed assessment, is to arrive at a single location for the deep geological repository and Centre of Expertise. It will take several more years of detailed technical, scientific and social study and assessments, and more engagement with interested communities, their neighbours and Aboriginal peoples before a preferred safe site for the project can be confirmed.

With 21 communities exploring potential interest and suitability for hosting the project, the siting process must provide a basis to progressively narrow the focus to communities with strong potential to meet requirements until a single preferred site and area is identified. These decisions will be supported by a sequence of assessments and engagement designed to enable the NWMO and communities to learn more about the potential suitability of each area and decide whether to proceed to the next stage.

The process of narrowing down the communities engaged in site selection commenced in Fall 2013 and will continue gradually over several years as more technical and social assessments are completed.

- By the end of 2013, the NWMO will implement an initial phase of narrowing down based on the results of Phase 1 Preliminary Assessment for an initial group of eight communities (English River First Nation, Pinehouse, Creighton, Ear Falls, Ignace, Schreiber, Hornepayne and Wawa). A number of these communities with strong overall potential to meet the site selection requirements are identified as warranting further study through Phase 2 assessments.
- In 2014, the NWMO expects to complete Phase 1 Preliminary Assessments as
 requested for all remaining communities in the site selection process. As these
 assessments are completed, another phase of narrowing down will be implemented, with
 communities showing strong potential to be suitable identified for further study in Phase
 2.
- Beginning in 2014, Phase 2 Preliminary Assessment studies will take place over a multiyear period with a smaller number of communities with relatively strong potential to host
 APM. Over this period, field studies will commence, and engagement will be broadened.
 Building on earlier studies, Phase 2 will include preliminary geoscientific- and
 environment-focused field investigations, more detailed social and economic studies,
 awareness building and deepening learning and reflection by the interested community,
 and broadening of engagement to involve surrounding communities and Aboriginal
 peoples in learning and assessment of the suitability of the area.
- By the end of the second phase of study, one or possibly two communities with strong
 potential to meet requirements to host the facility will be the focus of Step 4, Detailed
 Site Characterization. This step will include extensive studies to assess and confirm
 safety, and may require an additional three to five years or more to complete. Findings
 will support identification of the preferred location that will be the focus of a regulatory
 approvals process led by the Canadian Nuclear Safety Commission (CNSC).

1.9 Moving Forward in Partnership

Each community engaging in Phase 1 Preliminary Assessments has helped initiate the process of relationship building that is needed to support the implementation of APM. The NWMO has learned a great deal from communities over the course of these initial studies about working together to envision the project and how best to implement the project with those potentially affected.

Through work with interested communities, and initial outreach to surrounding communities and Aboriginal peoples, the NWMO is learning about the nature and shape of partnerships that will be required to implement the APM Project together. Involving surrounding communities and Aboriginal peoples in learning and decision-making will be an important focus of activity of Phase 2 work with communities that proceed in the siting process. The implementation of Canada's plan will only proceed with the involvement of the interested community, surrounding communities and potentially affected Aboriginal peoples working in partnership to implement the project.

As Canada continues along the path of implementing APM, it will take our best knowledge and expertise, the continued leadership of communities, and all of us working together to ensure the safe long-term management of Canada's used nuclear fuel.

1.10 Organization of Report

Findings from the Phase 1 for the Township of Ignace are outlined in the chapters of this report. The chapters are based on a series of supporting technical documents, each of which are identified in the relevant chapter.

Report Overview

- Chapter 2 Brief introduction to the community.
- **Chapter 3** Preliminary assessment of Engineering, which explores the potential to safely construct the facility at the potential site.
- Chapter 4 Geoscientific preliminary assessment, which explores the potential to find a suitable site within the community or surrounding area.
- Chapter 5 Preliminary Environment and Safety assessment, which explores the potential to manage any environmental effects and to ensure safety of people and the environment.
- **Chapter 6** Preliminary assessment of Transportation, which explores the potential for safe and secure transportation to the potential site.
- Chapter 7 Preliminary Social, Economic and Cultural assessment, which explores the
 potential to foster the well-being of the community and surrounding area, and potential to
 create the foundation for community and area confidence and support needed to implement the
 project.
- Chapter 8 Taking into account the assessment in each of the major fields of investigation, this chapter concludes with reflections on potential suitability of the community and area and a discussion of the work which would be required if a decision were made to proceed to further studies.

2. INTRODUCTION TO THE TOWNSHIP OF IGNACE

Ignace is a community located on the Trans-Canada Highway, approximately 250 kilometres northwest of Thunder Bay, 110 kilometres southeast of Dryden, and 450 kilometres east of Winnipeg. It is situated in the heart of Ontario's "sunset country" and is at the starting point of Ontario's most northerly highway, Highway 599.

Founded in 1908, the township has a long history influenced by forestry, mining and railroad activities. Currently, the population of the community stands at 1,202 people. Over the past 40 years, the population of Ignace has varied greatly from its peak of 2,500 people in 1981. Many Ignace residents are involved in the forestry and mining industries, and plans are currently underway to advance new mining and forestry initiatives in the area.

The Township of Ignace is situated along the north shore of Agimak Lake and along the lands north and south of Highway 17. Located on the Canadian Shield within the Boreal Forest Region, the surrounding rural area is largely comprised of Crown land.

Figure 2-1 shows Ignace in its regional context. There are a number of Aboriginal communities and organizations in the Ignace area, including Lac Seul First Nation, Seine River First Nation and Wabigoon Lake First Nation. Métis Councils in the area include Atikokan and Area Métis Council, Kenora Métis Council, Northwest Métis Council and Sunset Country Métis Council as represented by the Lake of Woods/Lac Seul, Rainy Lake/Rainy River and Treaty 3 Traditional Territory Consultation Committee and Greenstone Métis Council, Superior North Shore Métis Council and Thunder Bay Métis Council as represented by Lakehead/Michipicoten/Nipigon Traditional Territory Consultation Committee and the Métis Nation of Ontario.

A more in-depth discussion of Ignace and the surrounding area is contained in the Community Profile (SENES, 2013) and is woven throughout the chapters of this report, including the geoscientific characteristics of the Ignace area, the natural environment, transportation infrastructure, and the people and activities which contribute to the well-being of the community.



Figure 2-1: Ignace and Surrounding Lands

Safety: Potential to Find a Site Which Will Protect People and the Environment Now and in the Future

Any site that is selected to host the Adaptive Phased Management (APM) Project must be demonstrated to be able to safely contain and isolate used nuclear fuel for a very long period of time. The preferred site will need to address scientific and technical siting factors that acknowledge precaution and ensure protection for present and future generations.

A fundamental component of APM is the long-term containment and isolation of used nuclear fuel in a deep geological repository. The ability of the deep geological repository to safely contain and isolate used nuclear fuel relies on the form and properties of the waste, the human-made or engineered barriers placed around the waste, and the natural barriers provided by the host rock formation in which the repository will be located.

Transportation is an important consideration in the assessment of the safety of any site. In order for a site to be considered technically safe, a transportation route must be identified, or be capable of development, by which used nuclear fuel can safely and securely be transported to the site from the locations at which it is currently stored. Physical security aspects of the project and site, and potential to meet Canadian Nuclear Safety Commission (CNSC) requirements are also important and will be assessed at a later phase of study.

The potential to find a safe site is examined from four perspectives. In each, a strong potential must be demonstrated to meet or exceed the regulatory expectations of the CNSC, the guidance of the International Atomic Energy Agency and evolving international best practice. The four perspectives are:

Engineering – Is there the potential to safely construct the facility in the area? **Geoscientific suitability** – Is there the potential to find a site in the area with suitable geoscientific characteristics?

Environment and safety – Is there the potential to manage any environmental effects and to ensure health and safety of people and the environment in the area?

Transportation – Is there the potential for safe and secure transportation from interim storage facilities to a site located in the area?

Preliminary Assessments at this phase of work focus on the potential to find broad siting areas in the vicinity of the interested community that entered the site selection process, and meet engineering, geoscientific, environment and safety, and transportation requirements at a high level. Should the community be selected to proceed to Phase 2, the next phase of work will involve identification of specific locations for more detailed studies. These safety-related studies, particularly those related to understanding geoscientific suitability and environmental effects, would be conducted collaboratively with the community, surrounding communities and Aboriginal peoples in the area as possible.

Throughout this work, the NWMO will look to Aboriginal peoples as practitioners of Traditional Knowledge to help, to the extent they wish, to guide the decisions involved in site selection and ensure that the factors and approaches used to assess the site appropriately interweave Traditional Knowledge.

3. PRELIMINARY ASSESSMENT OF ENGINEERING

3.1 Engineering Assessment Approach

The objective of the engineering preliminary assessment is to assess the potential to safely construct and operate the facility in the Ignace area. The chapter also identifies infrastructure that would be required to safely construct and operate the facility in Ignace. This chapter presents a brief description of the facilities to be constructed and the characteristics of used fuel as the material to be managed, identifies specific infrastructure requirements for the project in this community, and concludes with a community-specific estimate of cost. The findings of the preliminary assessment to determine the engineering feasibility to safely construct the Adaptive Phased Management (APM) facility in Ignace are presented at the end of this chapter.

3.2 Characteristics of the Material to Be Managed: Used Nuclear Fuel

For decades, Canadians have been using electricity generated by nuclear power reactors in Ontario, Quebec and New Brunswick. When used nuclear fuel is removed from a reactor, it is considered a waste product, is radioactive and requires careful management. Although its radioactivity decreases with time, chemical toxicity persists and the used fuel will remain a potential health risk for many hundreds of thousands of years. For this reason, used fuel requires careful management essentially indefinitely.

The nuclear fuel in Canadian (CANDU) reactors is natural uranium dioxide (UO₂) which is pressed into ceramic pellets and placed inside a fuel element or sheath made of a zirconium-tin alloy. The most common type of fuel bundle contains 37 fuel elements which are welded to end plates to form a bundle.

Each fuel bundle has a length of about 0.5 metre, a diameter of about 0.10 metre and a mass of about 24 kilograms. Other types of CANDU fuel bundles have similar dimensions and mass, but differ in the number or configuration of the fuel elements. The reference design for a deep geological repository assumes an out-of-reactor cooling period of 30 years which results in a thermal output of 3.5 watts per bundle.

A standard CANDU fuel bundle is illustrated in Figure 3-1.



Figure 3-1: CANDU Fuel Bundle

To date, Canada has produced just over two million used fuel bundles. If Canada's existing reactors operate to the end of their planned lives, including planned refurbishments, the inventory that will need to be managed in the APM facility could be 4 million bundles or more, depending on future operating experience. The NWMO reviews projected used fuel inventories annually and has conservatively assumed a reference used fuel inventory of 4.6 million used CANDU fuel bundles (Garamszeghy, 2012).

The repository will need to be large enough to contain and isolate the volume of used fuel from existing plants in Canada. The specific amount of used fuel to be placed in the repository will be agreed with the community using the best information available at the time, and an open and transparent consultation process involving surrounding communities and others who are interested and potentially affected. Regulatory review processes and approvals, which are required by law before the project can proceed, will be based on a specific fuel inventory and will involve an open and transparent consultation process.

3.3 Conceptual Description of the APM Facility

A conceptual "reference design" has been developed by the NWMO as a basis for planning and costing. Some aspects of the reference design may be refined through discussions with potential host communities and those in the surrounding area to ensure that it better addresses their values, needs and preferences while still maintaining its primary safety functions. Some aspects of the reference design will also be refined through technology development and demonstration programs conducted in Canada and internationally. Other aspects of the design can only be confirmed once a potential site has been identified and site-specific technical and scientific studies have been completed. Canada's plan, called Adaptive Phased Management, is designed to be implemented collaboratively with an informed and willing host community.

The reference design of the APM facility is a self-contained complex with a combination of surface and underground structures designed to provide multiple engineered and natural barriers to safely contain and isolate Canada's used nuclear fuel over the long term. The APM facility will require a dedicated surface area of about 600 metres by 550 metres for the main surface buildings and about 100 metres by 100 metres for the ventilation shaft area. In addition, the APM facility will need an off-site storage area of about 700 metres by 700 metres for the rock excavated from the underground repository; its location would be selected in consultation with the Township of Ignace and surrounding region.

An illustration of the conceptual APM facility is shown in Figure 3-2.

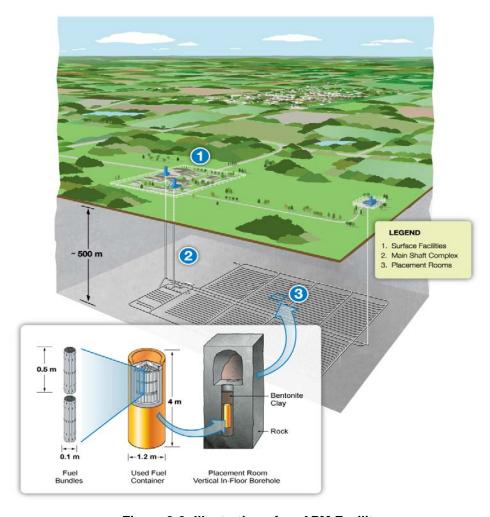


Figure 3-2: Illustration of an APM Facility

The underground footprint of the repository will depend on a number of factors, including the particular characteristics of the rock at the preferred site, the final design of the repository and the inventory of used fuel to be managed.

The layout of the underground repository has been developed for a projected reference inventory of 4.6 million used CANDU fuel bundles. It would require a subsurface area of about 2 kilometres by 3 kilometres at a depth of approximately 500 metres in suitable rock. The exact depth and layout will depend on the characteristics of the chosen site.

3.4 APM Surface Facilities

The used nuclear fuel will be transported from the licensed interim storage facilities at the reactor sites to the APM facility in transportation packages certified for road, rail and ship (CNSC, 2013). The packages will be received at the Used Fuel Packaging Plant where the used fuel bundles will be transferred into corrosion-resistant used fuel containers. The used fuel containers will be filled, sealed, inspected and dispatched for placement in the underground repository.

The APM surface facilities consist of a Nuclear Security Protected Area for all buildings and activities associated with the receiving, handling and storage of used nuclear fuel, and a Balance of Site for the remaining buildings and activities. The Nuclear Security Protected Area includes the Used Fuel Packaging Plant, the main shaft and service shaft buildings, auxiliary building, quality control offices, laboratory, active waste handling facilities, switch yard, transformer area and the powerhouse.

The Balance of Site includes the administration building, fire hall, security monitoring room, ventilation shaft building, cafeteria, garage, warehouse, water and sewage treatment plants, helicopter pad, fuel storage tanks, water storage tanks, air compressor building, an aggregate plant, concrete batch plant and sealing materials compaction plant. An off-site rock pile for the excavated rock from the underground repository would also be required.

The principal APM surface facilities are illustrated in Figure 3-3. The key structures in the APM surface facilities are described below.



Figure 3-3: APM Surface Facilities

3.4.1 Used Fuel Container

The used fuel container is one of the principal engineered barriers in the multi-barrier deep geological repository concept. The key features of the design of the used fuel container are corrosion resistance, mechanical strength, geometry, capacity and compatibility with surrounding sealing materials such as bentonite clay.

The reference design of the used fuel container employs an outer corrosion-resistant material and an inner supporting material. The container is designed for a load of 45 megapascals,

which will withstand the combined mechanical and hydraulic pressures in a repository, including glacial events with up to 3 kilometres of ice combined with lithostatic loads at 500 metres depth, and the swelling pressure of the bentonite buffer seal surrounding the container. The NWMO is examining several used fuel container designs for the deep geological repository and will further study, test and refine these designs over time.

The deep geological repository will require thousands of used fuel containers over the operating period. The used fuel containers and supporting components will be manufactured and assembled at the Container Manufacturing Plant, which could potentially be located in the community or surrounding region. For each year of operation, hundreds of used fuel containers will need to be manufactured and shipped to the repository site.

An example of a design for a used fuel container in crystalline rock is illustrated in Figure 3-4. It employs an outer corrosion-resistant shell and an inner vessel for strength. This reference container holds 360 used fuel bundles distributed in six layers of 60 bundles per layer in three steel baskets (with two bundle layers per basket). Other configurations with differing number of bundles are also possible. The final design will affect the number of containers required.

For a reference used fuel inventory of 4.6 million bundles, a total of 12,800 of these used fuel containers would be placed in the repository. At a placement rate of 333 containers per year (i.e., one to two containers per working day), the used fuel containers would be placed underground over a 38-year operating period.

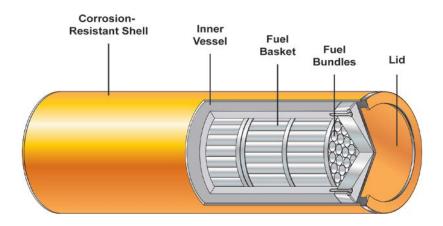


Figure 3-4: Used Fuel Container for a Deep Geological Repository

3.4.2 Used Fuel Packaging Plant

The Used Fuel Packaging Plant is an important facility for transferring Canada's used nuclear fuel from interim storage to a deep geological repository. The Used Fuel Packaging Plant encompasses all necessary areas and equipment for receiving used fuel transported from the interim storage sites to the repository, receiving empty containers, loading used fuel into the containers, and sealing, inspecting and dispatching filled containers for underground transfer and placement in the deep repository. There are also provisions for cutting open and emptying any used fuel containers that do not fulfill specified requirements following non-destructive testing and examination.

To ensure reliable delivery of used fuel containers to the deep geological repository, the plant includes storage areas for used fuel, empty containers and filled containers. Used nuclear fuel will be packaged and placed in the repository as it is received; thus it is expected that there will be only minimal storage of used fuel in the Used Fuel Packaging Plant for a short duration of time.

A conceptual layout of the Used Fuel Packaging Plant is illustrated in Figure 3-5.

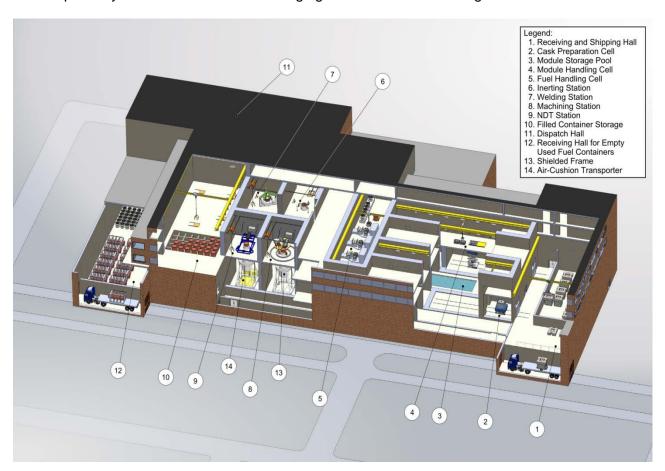


Figure 3-5: Conceptual Layout of a Used Fuel Packaging Plant

3.4.3 Sealing Materials Production Plants

The sealing materials production plants provide the clay-based and cement-based engineered barriers in the repository to backfill and seal the excavation openings, and to inhibit groundwater movement and microbial activity, thus inhibiting radionuclide transport in the region surrounding the used fuel containers.

As per the reference design, the sealing materials to be prepared at the production plants could include such materials as:

- Highly compacted buffer: bentonite clay disks and rings
- Dense backfill composed of: bentonite clay, lake clay, and aggregate
- Light backfill composed of: bentonite clay and sand

- Gapfill composed of: bentonite clay pellets
- Shaft seal composed of: bentonite clay and sand
- Low-heat high-performance concrete

The aggregate plant will consume a portion of the excavated rock from the repository to manufacture the crushed rock and sand for the backfill and concrete. These products would be stockpiled and stored on-site for use in the compaction plant for preparation of buffer disks, rings and dense backfill blocks using a large press (see Figure 3-6).



Figure 3-6: Example of a Large Press for the Sealing Materials Compaction Plant

3.4.4 Shafts and Hoists

The conceptual reference design for the APM Project includes three shafts to facilitate the transfer of rock, material, equipment and people between the surface facilities and the underground repository. The three shafts are:

- Main Shaft: with a finished inside diameter of 7 metres and will convey the used fuel containers within a shielded transfer cask. The Main Shaft has a friction hoist with a design payload of 63.5 tonnes.
- Service Shaft: with a finished inside diameter of 6.5 metres and will convey personnel, equipment, waste rock and sealing materials such as bentonite clay. The Service Shaft has a drum hoist with a design payload of 10 tonnes and can carry up to 50 people.

 Ventilation Shaft: with a finished inside diameter of 6.5 metres, handles the majority of the repository exhaust to the surface and is able to support mine rescue or evacuation efforts, if required during operations. The Ventilation Shaft has a drum hoist with a design payload of 1.6 tonnes.

The headframes for the three shafts will be of slip-formed concrete construction for a durable and easily maintainable structure, one that will provide a high level of protection against weather-related disturbances. All shafts will be concrete lined to minimize inflow of water and to provide a durable, easy-to-maintain surface. The shaft infrastructure concrete lining will be removed during decommissioning of the underground repository.

During closure, the shafts will be sealed, and all headframes and peripheral equipment will be removed.

3.5 Underground Facilities

The deep geological repository is a network of underground tunnels, access drifts, placement rooms for used fuel containers, supporting infrastructure, and provision for an underground facility for site-specific demonstration of repository technology.

The repository is expected to be constructed at a single elevation at a depth of about 500 metres below ground surface. The exact depth will be determined as part of the detailed site characterization and final design. Excavation of rock is primarily done with controlled drill and blast or with the use of rock boring technology.

An example design and layout of a repository based on the in-floor placement of used fuel containers in boreholes drilled along the room centre line is illustrated in Figure 3-7. This approach for container placement is consistent with reference repository designs developed by the national radioactive waste management organizations in Sweden (SKB) and in Finland (Posiva). Each placement room is designed to be 5.5 metres high with a length of 396 metres and a centre-to-centre room spacing of 40 metres. Within a placement room, the in-floor boreholes are about 2 metres in diameter and have a centre-to-centre spacing of 4.2 metres.

Each borehole in the floor along the placement room centre line has a used fuel container surrounded by highly compacted bentonite buffer disks, rings and gapfill pellets. The placement room above the boreholes is filled with backfill materials such as a bentonite/sand mixture and other sealing materials. Each group of placement rooms, or a "placement panel," would require about three to four years to develop, and would be constructed in parallel with container placement operations in a previously completed panel in another area of the repository.

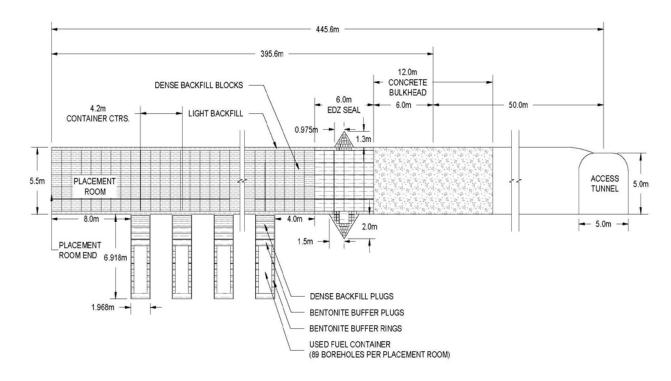


Figure 3-7: In-Floor Borehole Placement of Used Fuel Containers

The placement room spacing and used fuel container spacing are conservatively designed to ensure the repository meets thermal-mechanical design requirements (e.g., at least 25 centimetres of buffer with temperatures below 100°C).

The repository layout is expected to have a rectangular configuration with two central access drifts and two perimeter access drifts connected by perpendicular tunnels (crosscuts) that provide access to the used fuel container placement rooms. The placement rooms are grouped in panels, as illustrated in Figure 3-8. The exact arrangement of the panels will depend on the site (e.g., to avoid any potential fractures in the rock mass). The entrance to the rooms has a 50-metre turning radius to facilitate the movement of the container transfer cask and related systems.

After used fuel container placement, the room will be filled with dense backfill blocks. Light backfill will be placed in the interstitial spaces and compacted in situ to fill the residual volume between the backfill blocks and the excavated rock. A 6-metre-thick bentonite seal and a 10- to 12-metre-thick concrete bulkhead will be used to seal the entrance to the placement rooms. Monitoring equipment will be installed to confirm the performance of the repository system.

The repository design includes provision for an underground demonstration facility (UDF) located near the main shaft and service shaft area. The purpose of the underground demonstration facility is to support site-specific demonstration of repository technology such as placement and retrieval of used fuel containers, and long-term tests such as corrosion and monitoring tests.

An example underground layout for a deep geological repository would require an underground footprint of about 2 kilometres by 3 kilometres, as illustrated in Figure 3-8.

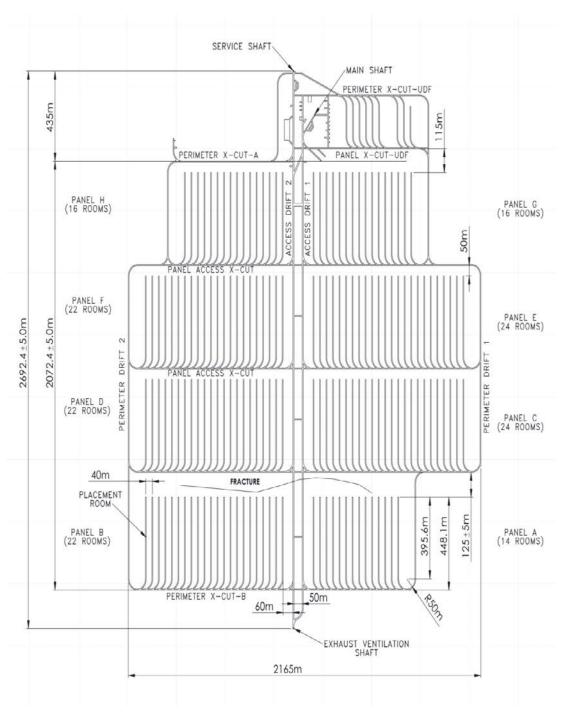


Figure 3-8: Example Underground Layout for a Deep Geological Repository

3.6 Centre of Expertise

A Centre of Expertise will be established in communities selected for detailed evaluation in the later stages of the site selection process. The centre will be located in or near the community, as determined in collaboration with the community. Its purpose will be to support the multi-year testing and assessment of the site on technical safety and community well-being related dimensions, which are key components of the site selection process. It will be the home for an active technical and social research and technology demonstration program during this period, involving scientists and other experts in a wide variety of disciplines, including geoscience, engineering, and environmental, socio-economic and cultural impact assessment.

The design details of the Centre of Expertise will be developed with the community and the surrounding region, with their preferences in mind. The centre could be designed as a focus for engaging members of the community to learn more about the project, and to view the scientific and engineering work-in-progress involved in site assessment, through public viewing galleries and interactive displays. The centre will attract many visitors per year, including scientists, experts and community members from around the world. The centre could highlight and demonstrate the science and technology being used to determine the suitability of the site, and could be used as a meeting and learning centre for the community to welcome visitors.

Should the site ultimately be selected to host the deep geological repository, the Centre of Expertise would be expanded to support site verification, construction and operation activities, and become a hub for knowledge sharing across Canada and internationally.

3.7 Engineering Feasibility in the Ignace Area

The Township of Ignace and the surrounding region is located on the Canadian Shield in an area that is characterized by relatively flat relief, although considerable relief is observed between lakes in most areas, which is amenable for the construction of an APM facility. The Ignace area contains existing infrastructure that could be used for the APM Project, including a highway and a high-voltage transmission line. In addition, Ignace has a major rail line that passes through the town which could facilitate the transport of goods and materials to the site.

In order to implement the APM Project at a particular site in the Ignace area, it is anticipated that the following infrastructure would be needed:

- Main APM surface facilities including:
 - Used Fuel Packaging Plant
 - Main Shaft, Service Shaft and Ventilation Shaft Complexes
 - o Sealing Materials Compaction Plant
 - Administration Building, Fire Hall and Cafeteria
 - Quality Control Offices and Laboratory
 - Water Treatment Plant
 - Storage Areas and Commons Services
- A few tens of kilometres of highway to provide access to the APM facility;
- A few tens of kilometres of high-voltage transmission line to supply up to 32 megawatts of electricity;
- A few kilometres of water pipe to supply 200 cubic metres of water per day;
- A Centre of Expertise;

- Provision for accommodations for temporary workers for the limited period of construction; and
- An excavation rock storage area within a few tens of kilometres of the APM facility.

As well, there are opportunities for a number of components associated with the APM repository to potentially be developed locally to improve the well-being of the community or surrounding region. These include a Container Development Laboratory and a Container Manufacturing Plant, as well as infrastructure associated with the transportation of used fuel from the interim storage locations to the site of the APM facility.

The development of this infrastructure has been assumed in the APM repository design and cost estimate prepared for financial planning purposes.

3.8 Engineering Costs for Ignace

The APM facility is a large national infrastructure project funded by the waste owners. A cost estimate for a deep geological repository and a used fuel transportation system has been developed for a particular inventory of 4.6 million used fuel bundles. As noted in Section 3.2, the NWMO reviews projected used fuel inventories annually and has conservatively assumed a reference used fuel inventory of 4.6 million used CANDU fuel bundles.

The estimated cost for the APM facility in Ignace – that is the deep geological repository and surface handling facilities, as well as the Centre of Expertise – is \$20.1 billion (2010 \$). (The transportation costs from the interim storage facilities at the reactor sites to the central APM facility in Ignace have been calculated separately and are discussed in Chapter 6.) This cost estimate includes site selection and approval, construction, operation, extended monitoring, decommissioning and closure.

A summary of the project cost estimate by implementation phase is given in Table 3-1. The first year of project implementation, year Y01, is 2010. The cost estimate includes labour, materials and equipment, fuel, utilities, taxes, fees, accommodation, communication and other expenses.

Cost 2010 \$ **Project Phase** Year (\$ billion) Y01 – Y15 Site Selection and Approvals \$1.5 Construction Y16 - Y25 \$3.6 Y26 - Y63 \$12.0 Operation **Extended Monitoring** Y64 - Y133 \$1.8 Decommissioning and Closure Y134 - Y163 \$1.2 \$20.1 Total:

Table 3-1: Estimated Expenditures by Implementation Phase

The annual cash flow (2010 \$) for the deep geological repository is illustrated in Figure 3-9.

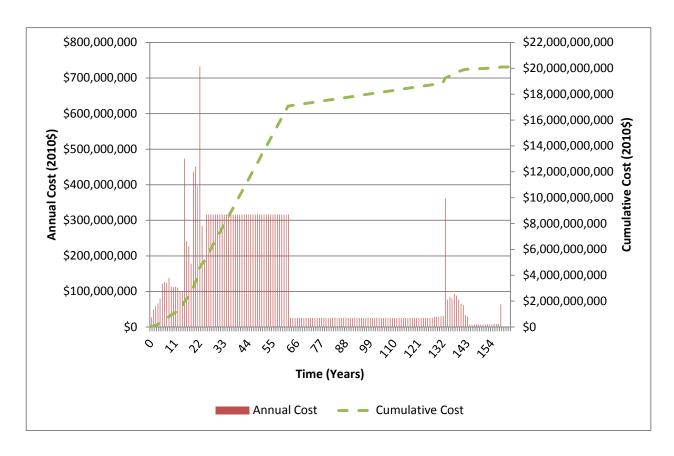


Figure 3-9: APM Cost Estimate for a Deep Geological Repository in Ignace

3.9 Engineering Findings

The engineering assessment of the Ignace area found that the APM facility has the potential to be safely constructed and operated. Topography in the Ignace area is generally relatively flat, although considerable relief is observed between lakes in most areas. Sufficient space exists outside protected areas and major bodies of water to successfully locate the surface facilities. Additional information on the physical geography of the area is presented in Section 4.3.1. There are few surface topography features that would limit the construction and operation of the surface and underground facilities required by the APM Project. Further, Ignace is located close to key infrastructure for the APM facility, including highways and high-voltage transmission lines. As well, an existing rail mainline could facilitate the transport of goods and materials to the community (see transportation discussion in Chapter 6).

There are opportunities for new businesses and additional infrastructure associated with the APM repository to potentially be located in the community to enhance economic development and community well-being. This infrastructure could include the Container Development Laboratory and the Container Manufacturing Plant. The development of these facilities would be determined collaboratively with the community.

As more information on the geology and characteristics of potential candidate sites becomes available in later phases of the APM Project and further input is obtained from the community and surrounding region, the APM facility design, layout and engineering feasibility will be further refined.

4. PRELIMINARY ASSESSMENT OF GEOSCIENTIFIC SUITABILITY

4.1 Geoscientific Preliminary Assessment Approach

The objective of the Phase 1 desktop geoscientific preliminary assessment is to assess whether the Ignace area contains general areas that have the potential to satisfy the geoscientific evaluation factors outlined in the site selection process document (NWMO, 2010). This chapter presents a summary of a detailed desktop geoscientific preliminary assessment conducted by Golder Associates Ltd. (Golder, 2013). The assessment focused on the Township of Ignace and its periphery, which are referred to as the "Ignace area" (Figure 4-1). The boundaries of the Ignace area shown on Figure 4-1 have been defined to encompass the main geological features within the Township and its surroundings.

The desktop geoscientific preliminary assessment built on the work previously conducted for the initial screening (Golder, 2011) and included the following activities:

- Detailed review of available geoscientific information such as geology, structural geology, natural resources, hydrogeology, and overburden deposits;
- Interpretation of available geophysical surveys (magnetic, gravity, radiometric, electromagnetic);
- Lineament studies using available satellite imagery, topography and geophysical surveys to provide information on characteristics such as location, orientation and length of interpreted structural bedrock features;
- Terrain analysis studies to help assess factors such as overburden type and distribution, bedrock exposures, accessibility constraints, watershed and subwatershed boundaries, and groundwater discharge and recharge zones; and
- The identification and evaluation of general potentially suitable areas based on key geoscientific characteristics and the systematic application of the NWMO's geoscientific site evaluation factors.

The details of these various studies are documented in a main Geoscientific Suitability Report (Golder, 2013) and three supporting documents: Terrain Analysis (JDMA, 2013a); Geophysical Interpretation (PGW, 2013); and Lineament Interpretation (JDMA, 2013b).

4.2 Geoscientific Site Evaluation Factors

As discussed in the NWMO site selection process, the suitability of potential sites is evaluated in a staged manner through a series of progressively more detailed scientific and technical assessments using a number of geoscientific site evaluation factors, organized under five safety functions that a site would need to ultimately satisfy in order to be considered suitable (NWMO, 2010).

Safe containment and isolation of used nuclear fuel: Are the characteristics of the
rock at the site appropriate to ensuring the long-term containment and isolation of used
nuclear fuel from humans, the environment and surface disturbances caused by
human activities and natural events?

- Long-term resilience to future geological processes and climate change: Is the
 rock formation at the siting area geologically stable and likely to remain stable over the
 very long term in a manner that will ensure the repository will not be substantially
 affected by geological and climate change process such as earthquakes and glacial
 cyles?
- **Safe construction, operation and closure of the repository**: Are conditions at the site suitable for the safe construction, operation and closure of the repository?
- **Isolation of used fuel from future human activities:** Is human intrusion at the site unlikely, for instance through future exploration or mining?
- Amenable to site characterization and data interpretation activities: Can the geologic conditions at the site be practically studied and described on dimensions that are important for demonstrating long-term safety?

The assessment was conducted in two steps. The first step assessed the potential to find general potentially suitable areas within the Ignace area using key geoscientific characteristics that can realistically be assessed at this stage of the assessment (Section 4.4.1). The second step assessed whether identified potentially suitable areas have the potential to ultimately meet all the safety functions outlined above (Section 4.4.2).

The remainder of this chapter provides an overview of the geoscientific characteristics of the Ignace area (Section 4.3), followed by a summary of the geoscientific assessment of suitability (Section 4.4).

4.3 Geoscientific Characteristics of the Ignace Area

The following sections provide a summary of available geoscientific information for the Ignace area as they relate to physical geography, bedrock geology, quaternary (surficial) geology, seismicity, structural geology, hydrogeology and natural resources.

4.3.1 Physical Geography

A detailed discussion of the physical geography of the Ignace area is provided in the terrain analysis report (JDMA, 2013a). The Ignace area exhibits topographic and drainage features that are typical of the Severn Uplands physiographic region of Ontario (Thurston, 1991), a broadly rolling surface of Canadian Shield bedrock that occupies most of northwestern Ontario.

Topography in the Ignace area is generally relatively flat, although considerable relief is observed between lakes in most areas. The Ignace area shows approximately 186 metres of relief variation, with land surface elevation ranging from a minimum of about 368 metres to a maximum of about 554 metres. Topographic highs generally correspond to bedrock outcrops, while topographic lows are generally areas of thicker overburden. An exception to this generalization is found in two prominent moraine ridges which form northwesterly trending linear features (Figure 4-2).

About 18 per cent of the Ignace area is occupied by water bodies of various sizes. Twenty-seven of the lakes are larger than 10 square kilometres, and 10 of them are larger than 20 square kilometres.

4.3.2 Bedrock Geology

Information on the bedrock geology of the Ignace area was obtained from publicly available reports and geologic maps, as well as from the geophysical interpretation conducted as part of this preliminary assessment (PGW, 2013). The main desktop preliminary geoscientific assessment report (Golder, 2013) provides a detailed description of the regional and local geology of the Ignace area. Geological mapping at a regional scale (1: 250,000) is available for the entire Ignace area. More detailed geologic mapping is also available for portions of the Revell, Indian Lake and White Otter Lake batholiths. Geophysical data are of high resolution (200 metres line spacing) in the western portion of the Ignace area, covering the Revell batholith and the Raleigh Lake and Bending Lake greenstone belts (PGW, 2013). High-resolution geophysical data (100 metres line spacing) is also available for a small area over the southeastern portion of the Basket Lake batholith (PGW, 2013). For the remaining of the Ignace area, the geophysical data are of lower resolution, with 805 metres line spacing.

As shown on Figure 4-3, the bedrock geology of the Ignace area is dominated by four large granitic intrusions, including the Revell and Indian Lake batholiths, and part of the Basket Lake and White Otter Lake batholiths. These batholiths intruded into the older rocks of the Raleigh Lake, Bending Lake and Phyllis Lake greenstone belts. The Ignace area comprises also smaller granitic intrusions, such as the Islet, Paddy Lake and Adele Lake plutons.

The initial screening (Golder, 2011) identified the four large intrusions in the Ignace area as potentially suitable for hosting a deep geological repository. Greenstone belts in the Ignace area were deemed not suitable due to their lithological heterogeneity, structural complexity and potential for mineral resources.

The Indian Lake batholith is approximately 2.671 billion years old (Tomlinson et al., 2004) and mostly composed of biotite granite. Detailed geological mapping available for the Indian Lake batholith suggests that the majority of this intrusion is compositionally uniform (Stone et al., 2007b; Stone and Halle, 2005). The low resolution of available geophysical data did not allow for the identification of local-scale compositional variations. The Indian Lake batholith in the Ignace area covers a surface area of approximately 1,366 square kilometres (Figure 4-3). Szewczyk and West (1976) estimated the thickness of the Indian Lake batholith to be about 2 kilometres based on gravity data, noting a potential thinning of the intrusion towards its western margin. More recent studies (Everitt, 1999) describe the Indian Lake batholith as a sheet-like intrusion less than 2 kilometres thick.

The White Otter Lake batholith has an approximate total surface area of 2,000 square kilometres. Within the Ignace area, the intrusion covers about 940 square kilometres (Figure 4-3). Although no information on the thickness of the batholith was found in the available literature, interpretation of available geophysical data (PGW, 2013) suggests that it may be up to approximately 8 kilometres thick. The White Otter Lake batholith is estimated to be approximately 2.685 billion years old (Buse et al., 2010). Available detailed geological mapping indicates that it is, for the most part, composed of biotite granite and compositionally uniform (Stone et al., 2007a; Stone et al., 1998). The resolution of available geophysical data over the batholith did not allow for the identification of variations in composition.

The Revell batholith is an elongated, northwest-trending multi-phase intrusion with an approximate surface area of 455 square kilometres (Figure 4-3) and an estimated thickness of 1.6 kilometres (Szewczyk and West, 1976). Detailed geologic mapping and geophysical interpretation identified a number of compositionally distinct phases that intruded between approximately 2.734 to 2.694 billion years ago (Stone et al., 2011a, 2011b; Stone et al., 2007b; PGW, 2013). Interpretation of geophysical data (PGW, 2013) suggests that rocks from the

surrounding greenstone belts may be mixed with granitic rocks of the Revell batholith in the southern portion of the intrusion.

The Basket Lake batholith extends for approximately 420 square kilometres, with only about half of the intrusion within the Ignace area (Figure 4-3). No age information is available for this batholith, but it is estimated to be older than the White Otter Lake, Indian Lake and the Revell batholiths (Szewczyk and West, 1976). The Basket Lake batholith is mostly composed of granitic rocks (granodiorite to granite). A potential change in lithology towards the southeastern tip of the intrusion is interpreted from the high-resolution aeromagnetic data (PGW, 2013). Szewczyk and West (1976) estimated the thickness of the northern side of the intrusion to be at least 8 kilometres and interpreted a thinning of the intrusion to 0.5 kilometre towards its southeastern end.

Available geologic mapping and lineament interpretation (JDMA, 2013b) show that a limited number of northwest-trending dykes crosscut some of the large granitic intrusions in the Ignace area, including the Basket Lake, Revell and Indian Lake batholiths (Figure 4-3). The Ignace area is outside the highly concentrated regional dyke swarms that are prevalent along, and northeast of, the northeastern shoreline of Lake Superior.

4.3.3 Quaternary Geology

The terrain analysis report (JDMA, 2013a) provides a detailed description of the Quaternary geology of the Ignace area. Quaternary deposits in the Ignace area comprise different types of glacial deposits that accumulated with the progressive retreat of the Laurentide Ice Sheet during the end of the Wisconsinan Glaciation (JDMA, 2013a; Golder, 2013).

As shown on Figure 4-4, the Quaternary cover is most extensive northeast of the Trans-Canada Highway, covering approximately 62 per cent of the Ignace area (JDMA, 2013a). The Indian Lake batholith is mostly covered by overburden deposits, with less than 20 per cent of the bedrock exposed mostly along the southwestern margin of the intrusion. Similarly, Quaternary deposits cover about half of the Basket Lake batholith. Southwest of the Trans-Canada Highway, the bedrock is generally either exposed at surface or covered by a thin layer of Quaternary sediments. Terrain analysis carried out as part of the desktop geoscientific preliminary assessment of the Ignace area (JDMA, 2013a) indicates that 70 per cent or more of the bedrock in the Revell and White Otter Lake batholiths is exposed.

Information on overburden thickness is limited to a small number of water wells typically along the Trans-Canada Highway and to diamond drill holes in the greenstone belts (Figure 4-4). Recorded depths to bedrock in the Ignace area generally range from 0 to 15 metres, although greater thicknesses have been recorded in a few locations. The thickest overburden is inferred to occur along the Eagle-Finlayson, Hartman and Lac Seul moraines where Quaternary deposits can be many tens of metres thick (Figure 4-4; JDMA, 2013a). These observations provide an indication of the typical values and variability in overburden thicknesses that can be expected in the Ignace area (JDMA, 2013a).

4.3.4 Structural Geology

4.3.4.1 Mapped Faults

Two major regional-scale faults have been mapped within the Ignace area (Figure 4-3). These include the Finlayson-Marmion fault and the Washeibemaga Lake fault located approximately

35 kilometres southeast and 28 kilometres west of the Township of Ignace, respectively. The larger Quetico fault lies outside the Ignace area, about 40 kilometres to the south.

The Finlayson-Marmion fault trends northeast and occurs as a broad zone of ductile deformation (Stone and Halle, 1999). The fault transects the Indian Lake batholith in the eastern sector of the Ignace area (Figure 4-3). The Washeibemaga Lake fault is interpreted as a deep-seated structure curving from the east to the southeast through the Bending Lake greenstone belt (Stone, 2009; Stone, 2010). Only a portion of this mapped fault is within the western part of the Ignace area (Figure 4-3).

Smaller-scale faults and shear zones have been reported in the greenstone belts of the Ignace area. These are not shown on Figure 4-3. For instance, Stone et al. (1998) recognized a fault running along the contact between metasedimentary and metavolcanic rocks about 4 kilometres southwest of the Township; and Parker (1989) identified shear zones along the edge of the Raleigh Lake greenstone belt about 30 kilometres northwest of the Township. It is likely that additional unmapped faults exist within the greenstone belts.

4.3.4.2 Lineament Interpretation

A detailed lineament study was conducted for the Ignace area using multiple datasets (JDMA, 2013b). Lineaments are linear features that can be observed on remote sensing and geophysical data and that may represent geological structures (e.g., fractures). However, at this stage of the assessment, it is uncertain if interpreted lineaments are a reflection of real geological structures and whether such structures extend to depth. The assessment of these uncertainties would require detailed geological mapping and borehole drilling.

Surficial lineaments were interpreted using remote sensing data consisting of satellite imagery (SPOT) and digital elevation model data (CDED). Surficial lineaments are interpreted as linear traces along topographic valleys, escarpments, and drainage patterns such as river streams and linear lakes. These linear traces may represent the expression of fractures on the ground surface which may not extent to significant depth. Figure 4-5 shows surficial lineaments interpreted in the Ignace area. The observed density and distribution of surficial lineaments is influenced by overburden cover, which masks surface expressions of potential fractures. This is particularly evident in the northeastern part of the Ignace area, which is extensively covered by thick overburden deposits.

Geophysical lineaments were interpreted from available aeromagnetic data. They are less affected by the presence of overburden and reflect potential structures that may or may not have surficial expressions. However, the density and distribution of geophysical lineaments is influenced by the resolution of the available aeromagnetic coverage. Geophysical lineaments interpreted in the Ignace area are shown on Figure 4-6. The figure shows that the density of geophysical lineaments is higher in areas of high resolution such as in the Revell batholith and the southeastern part of the Basket Lake batholith. This observation suggests that the other intrusive bodies in the Ignace area, such as the Indian Lake, Basket Lake and White Otter Lake batholiths may have a similar geophysical lineament density to other intrusions in the area where high-resolution aeromagnetic data are available.

Figures 4-5 and 4-6 also show the classification of surficial and geophysical lineaments by length (longer than 1, 5 and 10 kilometres). The figures show that the spacing between lineaments increases as shorter lineaments are filtered out. Longer lineaments are more likely to extend to greater depth than shorter lineaments.

In summary, the lineament interpretation indicated a variable density of lineaments across the Ignace area. At this stage of the assessment, it is uncertain whether interpreted lineaments represent true bedrock structural features (e.g., individual fractures or fracture zones) and whether these features extend to typical repository depths. This would need to be investigated during subsequent site evaluation stages through detailed geological mapping and borehole drilling.

4.3.5 Erosion

There is no site-specific information on erosion rates for the Ignace area. Past studies reported by Hallet (2011) provide general information on erosion rates for the Canadian Shield. The average erosion rate from wind and water on the Canadian Shield is reported to be a few metres per 100,000 years. Higher erosion rates are associated with glaciations. The depth of glacial erosion depends on several regionally specific factors, such as the ice sheet geometry, topography, and history, as well as local geological conditions, such as overburden thickness, rock type and pre-existing weathering. Various studies aimed at assessing the impact of glaciations on erosion over crystalline rocks reported average erosion rates varying from 10 or 20 metres, to up to 120 metres over 3 million years (Flint, 1947; White, 1972; Laine, 1980 and 1982; Bell and Laine, 1985; and Hay et al., 1989).

4.3.6 Seismicity and Neotectonics

4.3.6.1 Seismicity

The Ignace area lies within the Canadian Shield, where large parts have remained tectonically stable for the last 2.5 billion years (Percival and Easton, 2007). Figure 4-7 shows the locations and magnitudes of seismic events recorded in the National Earthquake Database (NEDB) for the period between 1985 and 2011 in the Ignace area (NRCan, 2012). Over this time period, all recorded seismic events in the area had magnitudes ranging from less than 1 to 3 (Nuttli Magnitude, m_N).

Ma et al. (2008) have recently pointed out the existence of small swarms of microseismic activity in an area extending west and north-northwest of Lake Nipigon. The closest of such occurrences is the Dryden swarm, which occurred in 2002–2003 just north of the Town of Dryden and northwest of the Ignace area, with a total of 22 events recorded, the largest having a magnitude m_N of 3.2. These events may be related to postglacial rebound.

4.3.6.2 Neotectonic Activity

Neotectonics refers to deformations, stresses and displacements in the Earth's crust of recent age or which are still occurring. These processes are related to tectonic forces acting in the North American plate, as well as those associated with the numerous glacial cycles that have affected the northern portion of the plate during the last million years, including all of the Canadian Shield (Shackleton et al., 1990; Peltier, 2002).

The geology of the Ignace area is typical of many areas of the Canadian Shield, which have been subjected to numerous glacial cycles during the last million years. Postglacial isostatic rebound is still occurring across most of Ontario. Present-day uplift rates are about 10 milimetres per year near Hudson Bay, where the ice was thickest at the last glacial maximum (Sella et al., 2007). The uplift rates generally decrease with distance from Hudson Bay and change to subsidence (1–2 milimetres per year) south of the Great Lakes. Present-day rebound

rates in the Ignace area are expected to be well below 10 milimetres per year, likely between 2 and 4 milimetres per year.

No neotectonic structural features are known to occur within the Ignace area. McMurry et al. (2003) summarized several studies conducted in a number of other granitic intrusions in the Canadian Shield and in the crystalline basement in western Ontario. These studies found that fractures below a depth of several hundred metres in plutonic rocks are ancient features. Subsequent stresses, such as those caused by plate movement or by continental glaciation, generally have been relieved by reactivation along the existing zones of weakness rather than by the formation of large new fracture zones.

4.3.7 Hydrogeology

Information on groundwater in the Ignace area was obtained from the Ontario Ministry of the Environment (MOE) Water Well Record (WWR) database (MOE, 2012). Water wells in the Ignace area obtain water from the overburden or the shallow bedrock, and are mostly located along the main roadways and around Agimak Lake in the settlement area of Ignace. The MOE water well database contains 120 water well records in the Ignace area, 85 of which provided useful information regarding depth to bedrock, yield and other parameters noted in Table 4-1.

Water Well Type	Number of Wells	Total Well Depth (Metres)	Median Well Depth (Metres)	Static Water Level (Metres Below Ground Surface)	Tested Well Yield (Litres Per Minute)	Depth to Top of Bedrock (Metres)
Overburden ^a	48	4.5 to 42	16.9	0 to 12	4.5 to 930	N/A
Bedrock	37	5.5 to 154	46.3	0 to 22 5	0 to 206	0 to 80 5

Table 4-1: Water Well Record Summary for the Ignace Area

Note:

4.3.7.1 Overburden Aquifers

There are 48 water well records in the Ignace area that can be confidently assigned to the overburden aquifer. These wells generally are 4.5 to 42 metres deep and have pumping rates of 4.5 to 930 litres per minute. These well yields reflect the purpose of the wells (i.e., the majority being private residential supply) and do not necessarily reflect the maximum sustained yield that might be available from the overburden aquifer. Also, the highest yields were recorded in municipal test wells specifically sited and constructed to maximize yields. These yields reflect the short-term hydraulic performance of the wells and may not be sustainable over long periods of time.

The limited number of well records, and their clustered distribution, limits the interpretation of available information regarding the extent and characteristics of overburden aquifers in the Ignace area.

^a inferred for some records which were lacking stratigraphic descriptions

4.3.7.2 Bedrock Aquifers

No information was found on deep bedrock groundwater conditions in the Ignace area at a typical repository depth of approximately 500 metres. In the Ignace area, there are 37 well records that can be confidently assigned to the shallow bedrock aquifer, ranging from 5.5 to 154 metres in depth, with most wells between 20 and 40 metres deep. The Ontario Ministry of the Environment (MOE) Water Well Records (WWR) indicate that no potable water supply wells are known to exploit aquifers at typical repository depths in the Ignace area or anywhere else in northern Ontario.

4.3.7.3 Regional Groundwater Flow

There is little known about the hydrogeologic properties of the deep bedrock in the Ignace area, as no deep boreholes have been drilled for this purpose. Experience from other areas in the Canadian Shield has shown that active groundwater flow in bedrock is generally confined to shallow fractured localized systems and is dependent on the secondary permeability associated with the fracture network (Singer and Cheng, 2002). For example, in Manitoba's Lac du Bonnet batholith, groundwater movement is largely controlled by a fractured zone down to about 200 metres depth (Everitt et al., 1996). The low topographic relief of the Canadian Shield tends to result in low hydraulic gradients for groundwater movement in the shallow active region (McMurry et al., 2003).

At greater depths, hydraulic conductivity tends to decrease as fractures become less common and less interconnected (Stevenson et al., 1996; McMurry et al., 2003). Increased vertical and horizontal stresses at depth tend to close or prevent fractures, thereby reducing permeability and resulting in diffusion-dominated groundwater movement (Stevenson et al., 1996; McMurry et al., 2003). However, fracture networks associated with deep faults and shear zones will influence advective groundwater flow around bodies of rock characterized by diffusion-controlled conditions.

The exact nature of deep groundwater flow systems in the Ignace area would need to be evaluated at later stages of the assessment, through the collection of site-specific information.

4.3.8 Hydrogeochemistry

No information on groundwater hydrogeochemistry was found for the Ignace area. However, available literature indicates that groundwater within the Canadian Shield can be subdivided into two main hydrogeochemical regimes: a shallow, freshwater flow system; and a deep, typically saline water flow system (Singer and Cheng, 2002).

Gascoyne et al. (1987) investigated the saline brines found within several plutons of the Canadian Shield and identified a chemical transition at around 300 metres depth marked by a uniform, rapid rise in total dissolved solids and chloride. This was attributed to advective mixing above 300 metres, with a shift to diffusion-controlled flow below that depth. It was noted that major fracture zones within the bedrock can, where present, extend the influence of advective processes to greater depths and hence lower the transition to the more saline conditions characteristic of deeper, diffusion-controlled conditions.

Groundwater research carried out in Atomic Energy of Canada Limited's (AECL) Whiteshell Underground Rock Laboratory (URL) in Manitoba reported total dissolved solids values ranging from 3 to 90 grams per litre at depths of 300 to 1,000 metres (Gascoyne et al., 1987; Gascoyne, 1994; 2000; 2004). In some regions of the Canadian Shield, total dissolved solids values

exceeding 250 grams per litre have been reported at depths below 500 metres (Frape et al., 1984).

4.3.9 Natural Resources

Information regarding the mineral resource potential for the Ignace area was obtained from a variety of sources, as described by Golder (2013). Figure 4-8 shows the areas of active exploration interest based on active mining claims, as well as known mineral occurrences identified in the Ontario Geological Survey Mineral Deposit Inventory Version 2 (OGS, 2004). Potential for metallic mineral resources in the Ignace area is limited to the rocks of the Raleigh Lake and Bending Lake greenstone belts. As shown on Figure 4-8, numerous gold and base metal showings and occurrences, as well as active mining claims, are present within the greenstone belts in the Ignace area.

A number of mines exploited gold from the Raleigh Lake greenstone belt in the past. While these mines are currently not producing, renewed gold exploration efforts have intensified in recent years and continue today along zones of gold mineralization. Similarly, active exploration for iron is currently ongoing in the Bending Lake greenstone belt southwest of the Revell batholith, and pegmatitic dykes in the Raleigh Lake greenstone belt 15 kilometres west of the Township of Ignace are also being explored for metallic mineralization.

The Ignace area is known for its potential for non-metallic industrial stone, such as granite, which was in the past exploited at specific locations in the Indian Lake and Revell batholiths. However, the risk that these resources would pose for future human intrusion is negligible, as quarrying operations for granite would be limited to very shallow depths. Commercial potential for peat exists in some low-lying areas, but no commercial peat extraction has occurred in the Ignace area to date.

The Ignace area is located in a crystalline rock geological setting where the potential for petroleum resources is negligible and where no hydrocarbon production or exploration activities are known to occur.

4.3.10 Geomechanical and Thermal Properties

There is limited information available on the general geomechanical properties for the granitic rocks in the Ignace area. The limited data available for the Indian Lake, Revell and Basket Lake batholiths (e.g., Brisbin et al., 2005; Farrow, 1996; and Storey, 1986) are indicative of high compressive strength (180 MPa), widely spaced near-surface joints and bulk densities in keeping with the generally granitic character of the rock. However, there is a fair amount of data from comparable geologic units in the Canadian Shield that can provide insight into the possible rocks mass properties in the Ignace area (Golder, 2013). There are also no site-specific thermal conductivity values for the Ignace area. Some useful generic comparisons are provided in a summary of thermal conductivity values for two granitic intrusions of the Canadian Shield in the main geoscientific suitability report (Golder, 2013). Site-specific geomechanical and thermal properties of the potentially suitable geological units within the Ignace area would need to be investigated during subsequent field evaluations stages.

4.4 Potential Geoscientific Suitability of the Ignace Area

This section provides a summary of how key geoscientific characteristics were applied to the Ignace area to assess whether it contains general areas that have the potential to satisfy the NWMO's geoscientific site evaluation factors (Section 4.4.1). The potential of identified areas to ultimately satisfy all geoscientific evaluation factors and safety functions outlined in the NWMO's site selection process is also described (Section 4.4.2).

4.4.1 Potential for Finding General Potentially Suitable Areas

The potential for finding general areas that are potentially suitable for hosting a deep geological repository was assessed using the key geoscientific characteristics briefly described below.

- **Geological Setting:** Areas of unfavourable geology identified during the initial screening (Golder, 2011) were not considered. Such areas include the Raleigh Lake, Bending Lake and Phyllis Lake greenstone belts, which were considered not suitable due to their lithological heterogeneity, structural complexity and mineral potential. Plutons that are too small to be a viable host (such as the Norway and Paddy Lake plutons) were also not considered. Potentially suitable geological units in the Ignace area include the Indian Lake, Revell, White Otter Lake and Basket Lake batholiths, as well as their respective flanking tonalites, and the Islet pluton (Figure 4-3).
- Structural Geology: Areas within or immediately adjacent to regional faults and shear zones were not considered. This was applied to the Finlayson-Marmion fault zone that transects the Indian Lake batholith in the eastern sector of the Ignace area (Figure 4-3). The thickness of potentially suitable units was also considered when identifying potentially suitable areas. All the large granitic intrusions in the Ignace area are estimated to have sufficient thickness for the purpose of siting a deep geological repository.
 - Lineament Analysis: In the search for potentially suitable areas, there is a preference to select areas that have a relatively low density of lineaments, particularly a low density of longer lineaments, as they are more likely to extend to greater depth than shorter lineaments (Section 4.3.4.2). For the purpose of this assessment, all interpreted lineaments (fractures and dykes) were conservatively considered as conductive (permeable) features. In reality, many of these interpreted features may be sealed due to higher stress levels at depth and the presence of infilling.
- Overburden: The distribution and thickness of overburden cover is an important site characteristic to consider when assessing amenability to site characterization of an area. For practical reasons, it is considered that areas covered by more than 2 metres of overburden deposits would not be amenable to trenching for the purpose of structural mapping. This consideration is consistent with international practices related to site characterization in areas covered by overburden deposits (e.g., Finland; Andersson et al., 2007). At this stage of the assessment, preference was given to areas with greater mapped bedrock exposures. The extent of bedrock exposure in the Ignace area is shown on Figure 4-4. Areas mapped as bedrock terrain are assumed to be covered, at most, with a thin veneer of overburden and are therefore considered amenable to geological mapping.

- Protected Areas: All provincial parks, conservation reserves and provincial nature reserves in the Ignace area were excluded from consideration. The largest protected areas in the Ignace area include the Turtle River-White Otter Lake Provincial Park (368 square kilometres) and the Campus Lake Conservation Reserve (194 square kilometres), both overlying a significant portion of the White Otter Lake batholith (Figure 4-1). Other protected areas include the Sandbar Lake and East English River Provincial Parks and the Bonheur River Kame Provincial Nature Reserve, which cover relatively small portions of the Indian Lake batholith.
- Natural Resources: The potential for natural resources in the Ignace area is shown on
 Figure 4-8. Areas with known potential for exploitable natural resources such as the rocks
 of the greenstone belts were excluded from further consideration. All granitic intrusions in
 the Ignace area have low potential for economically exploitable natural resources. At this
 stage of the assessment, areas of active mining claims located in geologic environments
 judged to have low mineral resource potential were not systematically excluded.
- Surface Constraints: Areas of obvious topographic constraints (density of steep slopes), large water bodies (wetlands, lakes), and accessibility were considered for the identification of potentially suitable areas. While areas with such constraints were not explicitly excluded at this stage of the assessment, they are considered less preferable, all other factors being equal. Distribution of large lakes in the Ignace area is variable (Figure 4-1). Certain portions of the Indian Lake, Basket Lake and White Otter Lake batholith have extensive lake cover. Topography in the Ignace area is generally relatively flat, although considerable relief is observed between lakes in most areas (Figure 4-2). The majority of the Ignace area is accessible by existing logging roads, with the exception of some portions of the White Otter Lake batholith.

The consideration of the above key geoscientific characteristics and constraints revealed that the Ignace area contains general areas that have the potential to satisfy the NWMO's geoscientific site evaluation factors. These areas are located within the granitic rocks of the Revell, Indian Lake and Basket Lake batholiths. Interpreted surficial and geophysical lineaments are shown on Figures 4-5 and 4-6, respectively. The other geoscientific characteristics are shown on Figure 4-9.

At this early stage of the assessment, the boundaries of the identified general potentially suitable areas are not yet defined. The location and extent of specific potentially suitable areas would need to be refined through more detailed assessments and field evaluations.

4.4.1.1 General Potentially Suitable Areas Within the Revell Batholith

As discussed in Section 4.3.2, the Revell batholith is a multi-phase intrusion that extends for about 455 square kilometres and has an estimated thickness of approximately 1.6 kilometres. Most of the Revell batholith has extensive bedrock exposure, low potential for natural resources, is far from regional geological features, and is free of protected areas and surface constraints (i.e., topography and large water bodies). Therefore, the main constraining factors used for finding potentially suitable areas within the Revell batholith were geology, structural geology and lineament density.

The north-central portion of the Revell batholith appears to have a number of favourable geoscientific characteristics for hosting a repository. It encompasses what is likely the youngest phase of the batholith, suggesting a shorter deformation history compared to the other phases within the intrusion. Also, the magnetic signature in the identified north-central portion of the batholith is relatively quiescent when compared to the southern half of the Revell batholith, where the magnetic pattern suggests the potential presence of metavolcanic contamination from the surrounding greenstone belts (PGW, 2013).

As discussed in section 4.3.9, the potential of the Revell batholith to host economically exploitable mineral resources is considered low, and no active mining claims are present in the north-central portion of the intrusion (Figures 4-8 and 4-9). The claims shown in the southern portion of the batholith were not considered to impact the potential suitability of the Revell batholith as they are located in a geological environment judged to have low potential for mineral resources. However, while the batholith itself has very low potential for natural resources, it is in fairly close proximity to the surrounding greenstone belts, which are known for their mineral resources potential.

Figure 4-6 shows that geophysical lineament density over the Revell batholith is moderately high compared to other areas within the Ignace area, which reflects the uniformly higher-resolution aeromagnetic data over the entire batholith. However, the spacing between geophysical lineaments in the north-central portion of the Revell batholith is generally on the order of 2 to 3 kilometres, suggesting a good potential for identifying suitable volumes of rock for siting a repository. Surficial lineament density is generally moderate to high throughout the Revell batholith, due to the extensive bedrock exposure, which makes surficial lineaments readily mappable (Figure 3-5). At the desktop stage of the assessment, it is uncertain if surficial lineaments represent real bedrock structures and how far they extend to depth, particularly the shorter lineaments.

The north-central portion of the Revell batholith is predominantly Crown land and is outside protected areas. Access is good throughout the area via an extensive network of logging roads from either the Trans-Canada Highway or Highway 622 which transects the central portion of the batholith from northeast to southwest. The north-central portion of the batholith is well-drained and of moderate relief.

4.4.1.2 General Potentially Suitable Areas Within the Basket Lake Batholith

As discussed in Section 4.3.2, the granitic Basket Lake batholith extends for approximately 420 square kilometres, with only about half of it lying within the Ignace area. It has an estimated thickness of up to 8 kilometres and is interpreted to thin out to about 0.5 kilometre towards its southeastern edge.

The area of the Basket Lake batholith that lies within the Ignace area appears to have a number of favourable geoscientific characteristics for hosting a repository. It has good bedrock exposure (about 60 per cent), limited surface constraints and no protected areas. The area has also low potential for mineral resources, with no mineral occurrences or active mining claims. The Basket Lake batholith, including the portion identified in the Ignace area, lies away from major regional structures and shear zones such as the Finlayson-Marmion and Wawasheimaga Lake faults (Figure 4-9). Bedrock in the Basket Lake batholith is mapped as granite to granodiorite. Interpretation of available high-resolution geophysical data recognized potential lithology changes towards the southeastern tip of the intrusion.

Figure 4-6 shows that geophysical lineament density over the Basket Lake batholith is moderate to low, except for the southeastern tip of the batholith, where high-resolution geophysical data are available. It is possible that the geophysical lineament density interpreted for the area with high-resolution data is representative of the entire batholith. Nonetheless, the spacing between shorter geophysical lineaments in the area with high-resolution data is generally on the order of 1 to 3 kilometres, suggesting that there is a potential for there to be sufficient volumes of structurally bounded rock at typical repository depth. Figure 4-5 shows a low density of surficial lineaments within this portion of the batholith despite the fairly good bedrock exposure. The apparent low density of surficial lineaments within the portion of the Basket Lake batholith in the Ignace area may reflect a genuine low density of brittle structure.

The portion of the Basket Lake batholith within the Ignace area comprises Crown land and is readily accessible via logging roads from the Trans-Canada Highway. Drainage is good throughout the area, and topography is generally flat, although areas of rugged terrain exist locally in the southern portion of the batholith.

4.4.1.3 General Potentially Suitable Areas Within the Indian Lake Batholith

The Indian Lake batholith is a large granitic intrusion that extends for about 1,366 square kilometres within the Ignace area. It has been interpreted to be approximately 2 kilometres thick, although the batholith may thin towards its western margin. While the regional Finlayson-Marmion fault transects the Indian Lake batholith along its eastern margin, most of the intrusion lies away from this regional shear zone. This batholith is characterized by having low metallic mineral resource potential and is mostly free of protected areas. Lithology within the intrusion is mapped as being fairly homogeneous and interpretation of geophysical data did not allow for the identification of distinct compositional variations. The main differentiating factors for identifying potentially suitable areas within the Indian Lake batholith were bedrock exposure, surface constraints (i.e., topography and large water bodies), and to a certain extent lineament density.

There are two general areas in the Indian Lake batholith that appear to have a number of favourable geoscientific characteristics for hosting a repository. One of the areas is in the western edge of the batholith, west of Indian Lake. The other area is in the vicinity of Cecil Lake, northeast of the Township, between Sandbar Lake Provincial Park and Sowden Lake (Figure 4-9).

Bedrock in the western potentially suitable area has fairly good exposure. Overburden cover in the northeastern general area is more extensive, but bedrock outcrop is considered to be sufficient for site characterization activities (Figure 4-9). These two potentially suitable areas include large lakes (e.g., Mameigwess Lake, Cecil Lake), but contain sufficient land to host the repository facilities and allow for site characterization activities.

Figure 4-6 shows that the density of geophysical lineaments is low throughout the Indian Lake batholith, reflecting the low resolution of available aeromagnetic data. It is expected that the actual lineament density in the Indian Lake batholith is similar to that observed in areas of high-resolution aeromagnetic coverage in the Revell and Basket Lake batholiths, allowing the same conclusions to be drawn with regard to the potential of finding sufficient volumes of structurally favourable rock at typical repository depth.

The density of surficial lineaments is also low throughout the Indian Lake batholith (Figure 4-5), reflecting the large extent of overburden cover across the batholith. Observations of fracture characteristics at the Butler quarry, located west of the Township and just north of the Trans-Canada Highway (Figure 4-9), describe the rock as sparsely fractured at surface. This provides an additional indication that there is a potential for finding structurally favourable volumes of rock at depth within the Indian Lake batholith. This would have to be confirmed during subsequent stages of the site evaluation process.

The metallic mineral potential of the Indian Lake batholith is considered low, and no active mining claims exist in the northeastern general area. As shown on Figure 4-9, part of the western general area is covered by mining claims. These claims were not considered to impact the potential suitability of the western portion of the Indian Lake batholith as they are of short tenure and located in a geological environment with no known potential for mineral resources. While the batholith itself has very low potential for natural resources, the western potentially suitable area is in close proximity to the surrounding greenstone belts which are known for their mineral potential.

The potentially suitable western and northeastern areas of the Indian Lake batholith are predominantly Crown land, with small areas of privately owned lands bordering the Trans-Canada Highway. They are free of protected areas, and are characterized by moderate to low relief and good access via a network of logging roads from the Trans-Canada Highway.

4.4.1.4 Other Areas

Given the large geographic extent of the Ignace area, it may be possible to identify other general potentially suitable areas. However, the four areas identified are those judged to best meet the key geoscientific characteristics outlined in Section 4.4.1, based on the currently available information.

4.4.2 Evaluation of General Potentially Suitable Areas in the Ignace Area

This section provides a brief description of how the four identified potentially suitable areas were evaluated to verify if they have the potential to satisfy the geoscientific safety functions outlined in the NWMO's site selection process and discussed in Section 4.2. At this early stage of the site evaluation process, where limited geoscientific information is available, the intent is to assess whether there are any obvious conditions within the identified potentially suitable areas that would fail to satisfy the geoscientific safety functions.

4.4.2.1 Safe Containment and Isolation of Used Nuclear Fuel

This function requires that the geological, hydrogeological, chemical and mechanical characteristics of a suitable site: promote long-term isolation of used nuclear fuel from humans, the environment and surface disturbances; promote long-term containment of used nuclear fuel within the repository; and restrict groundwater movement and retard the movement of any released radioactive material. This requires that the repository be located at a sufficient depth, typically around 500 metres, in a sufficient rock volume with characteristics that limit groundwater movement.

As discussed in previous sections, the Indian Lake, Revell and Basket Lake batholiths have thicknesses that extend well below typical repository depths (approximately 500 metres), which would contribute to the isolation of the repository from human activities and natural surface events (Golder, 2013). Analysis of interpreted lineament spacing indicates that the four general

areas in the Ignace area have the potential to contain structurally bounded rock volumes of sufficient size to host a deep geological repository (JDMA, 2013b). The classification of lineaments by length shows that the spacing between lineaments increases as shorter lineaments are filtered out. Longer lineaments are more likely to extend to greater depth than shorter lineaments. All four general potentially suitable areas are located away from regional faults within the Ignace area, such as the Finlayson-Marmion and the Washeibemaga Lake faults.

As discussed in Golder (2013), there is limited information on the hydrogeologic properties of the deep bedrock in the Ignace area. However, as discussed in Section 4.3.7.3, available information for similar geological settings in the Canadian Shield indicates that active groundwater flow within structurally bounded blocks tends to be generally limited to shallow fracture systems, typically less than 300 metres. At greater depths, hydraulic conductivity tends to decrease as fractures become less common and less interconnected. Experience from other areas also shows that ancient faults and fractures similar to those in the Ignace area are often sealed by infilling materials, which results in a much reduced potential for groundwater flow at depth.

Information on other geoscientific characteristics relevant to the containment and isolation functions of a deep geological repository, such as the mineralogy of the rock, the geochemical composition of the groundwater and rock porewater, and the thermal and geomechanical properties of the rock, is limited for the Ignace area. The review of available information from other locations with similar geological settings did not reveal any obvious conditions that would suggest unfavourable mineralogical or hydrogeochemical characteristics for the granitic rocks in the four general potentially suitable areas identified within the Ignace area (Golder, 2013).

In summary, the review of available geoscientific information, including completion of a lineament analysis for Ignace area, did not reveal any obvious conditions that would fail the four identified potentially suitable areas to satisfy the containment and isolation functions. Potential suitability of these areas would need to be further assessed during subsequent stages of the site evaluation process.

4.4.2.2 Long-Term Resilience to Future Geological Processes and Climate Change

This safety function requires that the containment and isolation functions of the repository are not unacceptably affected by future geological processes and climate changes, including earthquakes and glacial cycles. A full assessment of these processes requires detailed site-specific data that would be typically collected and analyzed through detailed field investigations. The assessment would include understanding how the site has responded to past glaciations and geological processes, and would entail a wide range of detailed studies involving disciplines such as seismology, hydrogeology, hydrogeochemistry, paleohydrogeology and climate change. At this desktop preliminary assessment stage of the site evaluation process, the long-term stability function is evaluated by assessing whether there is any evidence that would raise concerns about the long-term stability of the four general potentially suitable areas identified in the Ignace area.

The Ignace area is located in the Superior Province of the Canadian Shield, where large portions of land have remained tectonically stable for the last 2.5 billion years. As discussed in Section 4.3.6.1, seismic records show that the Ignace area lies within a low seismicity area.

The geology of the Ignace area is typical of many areas of the Canadian Shield, which has been subjected to numerous glacial cycles during the last million years. Glaciation is a significant past perturbation that could occur again in the future. However, as discussed in Section 4.3.6.2, findings from various studies conducted in other areas of the Canadian Shield suggest that deep hydrogeological and hydrogeochemical conditions in crystalline rocks, particularly plutonic intrusions, have the potential to remain largely unaffected by past perturbations such as glacial cycles. As discussed in Sections 4.3.5 and 4.3.6.2, other related long-term processes such as glacial rebound (land uplift) and erosion are expected to be low and unlikely to affect the long-term performance of a repository in the Ignace area.

In summary, available information indicates that the identified general potentially suitable areas in the Ignace area have the potential to satisfy the long-term stability function. The review did not identify any obvious conditions that would cause the performance of a repository to be substantially altered by future geological and climate change processes. The long-term stability of the Ignace area would need to be further assessed through detailed multidisciplinary site-specific geoscientific and climate change site investigations.

4.4.2.3 Safe Construction, Operation and Closure of the Repository

There are few surface constraints that would limit the construction of surface facilities in the four general potentially suitable areas identified in the Ignace area. The areas are characterized by moderate topographic relief, and each contains enough surface land outside protected areas and major water bodies to accommodate the required repository surface facilities.

From a constructability perspective, limited site-specific information is available on the local rock strength characteristics and in-situ stresses for the potentially suitable geologic units in the Ignace area. However, as discussed in Section 4.3.10, there is a fair amount of information at other locations of the Canadian Shield that could provide insight into what might be expected for the Ignace area in general. Available information suggests that granitic and gneissic crystalline rock formations within the Canadian Shield generally possess good geomechanical characteristics that are amenable to the type of excavation activities involved in the development of a deep geological repository (Golder, 2013).

The area in the north-central portion of the Revell batholith has very good bedrock exposure, while the area in the southern portion of the Basket Lake batholith and the two areas in the Indian Lake batholith have more extensive overburden cover. At this stage of the site evaluation process, it is not possible to accurately determine the thickness of the overburden deposits in these areas due to the low resolution of available data. However, it is anticipated that overburden cover is not a limiting factor in any of the identified general areas.

In summary, the four identified general potentially suitable areas in the Ignace area have good potential to satisfy the safe construction, operation and closure function.

4.4.2.4 Isolation of Used Fuel From Future Human Activities

A suitable site must not be located in areas where the containment and isolation functions of the repository are likely to be disrupted by future human activities. These include areas containing economically exploitable natural resources or groundwater resources at repository depth.

No known economic mineralization has been identified to date within the granitic batholiths in the Ignace area (Section 4.3.9). Active mining claims exist in the western portion of the Indian

Lake batholith and south of the north-central portion of the Revell batholith; however, these claims are of short tenure, and no related exploration activity has been reported (MNDM, 2012). Also, the review of available information did not identify any groundwater resources at repository depth for the Ignace area. As discussed in Section 4.3.7, the Ontario Ministry of the Environment Water Well Records indicate that no potable water supply wells are known to exploit aquifers at typical repository depths in the Ignace area or anywhere else in northern Ontario. Experience from other areas in the Canadian Shield with similar types of rock has shown that active groundwater flow in crystalline rocks is generally confined to shallow fractured localized systems.

In summary, the potential for the containment and isolation functions of a repository in the Ignace area to be disrupted by future human activities is low.

4.4.2.5 Amenability to Site Characterization and Data Interpretation Activities

In order to support the case for demonstrating long-term safety, the geoscientific conditions at a potential site must be predictable and amenable to site characterization and data interpretation.

Factors affecting the amenability to site characterization include geological heterogeneity; structural and hydrogeological complexity; accessibility; and the presence of lakes or overburden with thickness or composition that could mask important geological or structural features.

The bedrock in the four general areas identified in the batholiths of the Ignace area is mapped as relatively homogeneous. As discussed in Section 4.3.2, a number of phases have been identified in the area in the Revell batholith, and it is uncertain if multiple intrusive phases exist in the Basket Lake and Indian Lake batholiths. However, at this stage of the assessment, such uncertainties are not expected to greatly affect site characterization.

Orientations of interpreted geophysical lineaments in the Ignace area are fairly well-defined (Figure 4-6), which facilitates the mapping and interpretation of these features. The degree of structural complexity associated with the orientation of lineament features in three dimensions would need to be further assessed through detailed site investigations in future phases of the site selection process.

The identification and field mapping of structures is strongly influenced by the extent and thickness of overburden cover and the presence of large water bodies. Although overburden cover and water bodies are more extensive in the Indian Lake and Basket Lake batholiths, all four identified general potentially suitable areas in the Ignace area are amenable to site characterization, as they contain sufficient areas with good bedrock exposure and limited surface water cover.

In summary, the review of available information did not indicate any obvious conditions which would make the rock mass in the four identified general areas unusually difficult to characterize.

4.5 Geoscientific Preliminary Assessment Findings

The objective of the Phase 1 geoscientific preliminary assessment was to assess whether the Ignace area contains general areas that have the potential to satisfy the geoscientific site evaluation factors outlined in the NWMO's site selection document (NWMO, 2010).

The preliminary geoscientific assessment built on the work previously conducted for the initial screening (Golder, 2011) and focused on the Township of Ignace and its periphery, which are referred to as the "Ignace area" (Figure 4-1). The assessment was conducted using available geoscientific information and key geoscientific characteristics that can be realistically assessed at this early stage of the site evaluation process. Where information for the Ignace area was limited or not available, the assessment drew on information and experience from other areas with similar geological settings on the Canadian Shield. The key geoscientific characteristics used relate to: geology; structural geology; interpreted lineaments; distribution and thickness of overburden deposits; surface conditions; and the potential for economically exploitable natural resources. The desktop geoscientific preliminary assessment included the following review and interpretation activities:

- Detailed review of available geoscientific information such as geology, structural geology, natural resources, hydrogeology, and overburden deposits;
- Interpretation of available geophysical surveys (magnetic, gravity, radiometric, electromagnetic);
- Lineament studies using available satellite imagery, topography and geophysical surveys to provide information on characteristics such as location, orientation and length of interpreted structural bedrock features;
- Terrain analysis studies to help assess factors such as overburden type and distribution, bedrock exposures, accessibility constraints, watershed and subwatershed boundaries, and groundwater discharge and recharge zones; and
- The identification and evaluation of general potentially suitable areas based on key geoscientific characteristics and the systematic application of the NWMO's geoscientific site evaluation factors.

The desktop geoscientific preliminary assessment showed that the Ignace area contains at least four general areas that have the potential to satisfy the NWMO's geoscientific site evaluation factors. Two of these areas are within the Indian Lake batholith. The two other areas are within the Revell and the Basket Lake batholiths, respectively.

The Revell, Basket Lake and Indian Lake batholiths hosting the four identified potentially suitable areas appear to have a number of geoscientific characteristics that are favourable for hosting a deep geological repository. They are estimated to have sufficient depth and extend over large areas. The potentially suitable areas within these batholiths appear to be, for the most part, lithologically homogeneous, and are far from major regional structural features such as faults, shear zones, and geological subprovince boundaries. All four areas have very low potential for natural resources, are generally accessible, and are amenable to site characterization.

While the Ignace area appears to contain general areas with favourable geoscientific characteristics, there are inherent uncertainties that would need to be addressed during subsequent stages of the site evaluation process. Main uncertainties include the low resolution of available geophysical data over most of the potentially suitable areas and significant overburden cover in some areas.

Interpreted lineaments suggest that the four identified general areas have the potential to contain structurally bounded rock volumes of sufficient size to host a deep geological repository. However, this would need to be confirmed during subsequent stages of the site evaluation process. Except for the Revell batholith where good bedrock exposure and high-resolution data is available, the moderately low geophysical and surficial lineament density observed in the other areas is likely due the low resolution of available geophysical data and the presence of significant overburden cover over certain areas.

Should the community of Ignace be selected by the NWMO to advance to Phase 2 study and remain interested in continuing with the site selection process, several years of progressively more detailed geoscientific studies would be required to confirm and demonstrate whether the Ignace area contains sites that can safely contain and isolate used nuclear fuel. This would include the acquisition and interpretation of higher-resolution airborne geophysical surveys, detailed field geological mapping and the drilling of deep boreholes.

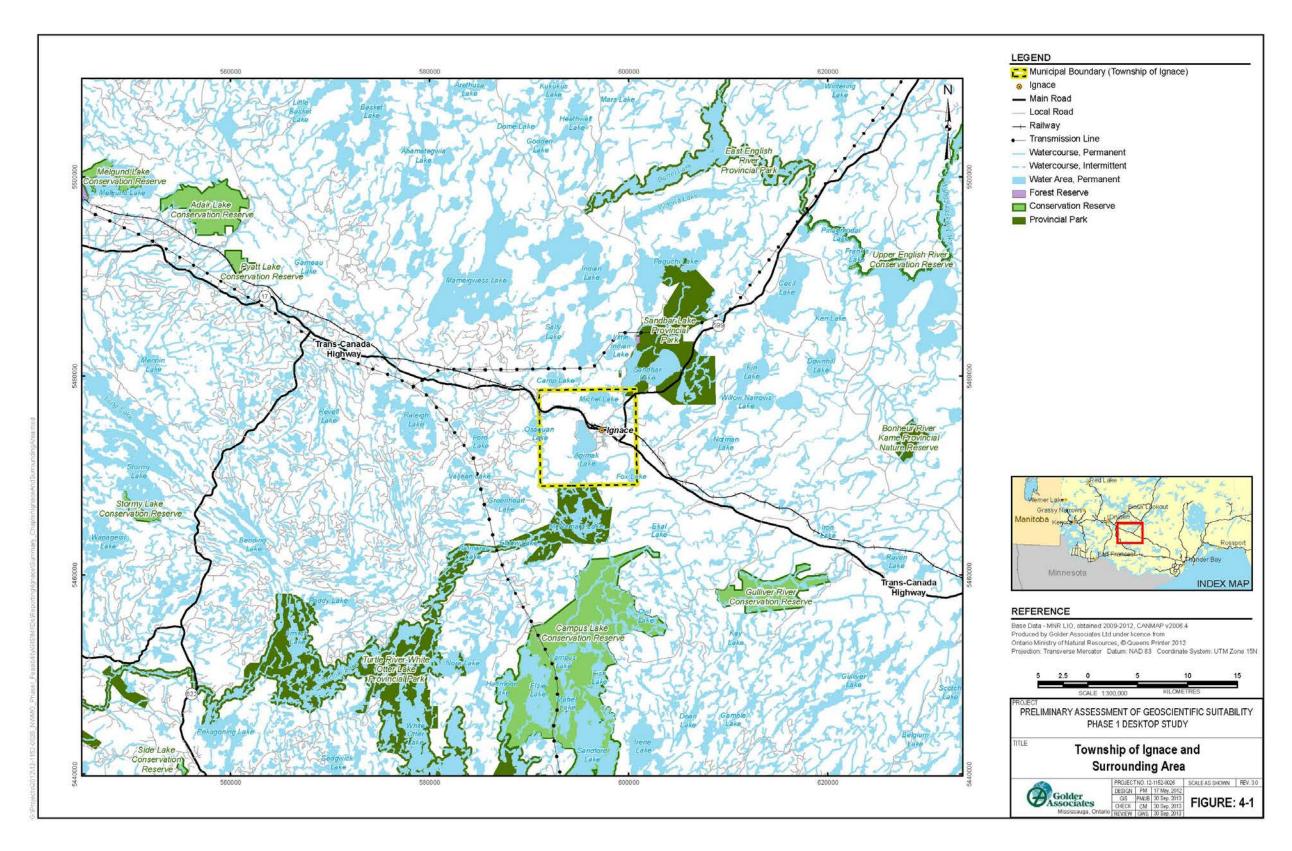


Figure 4-1: Township of Ignace and Surrounding Area

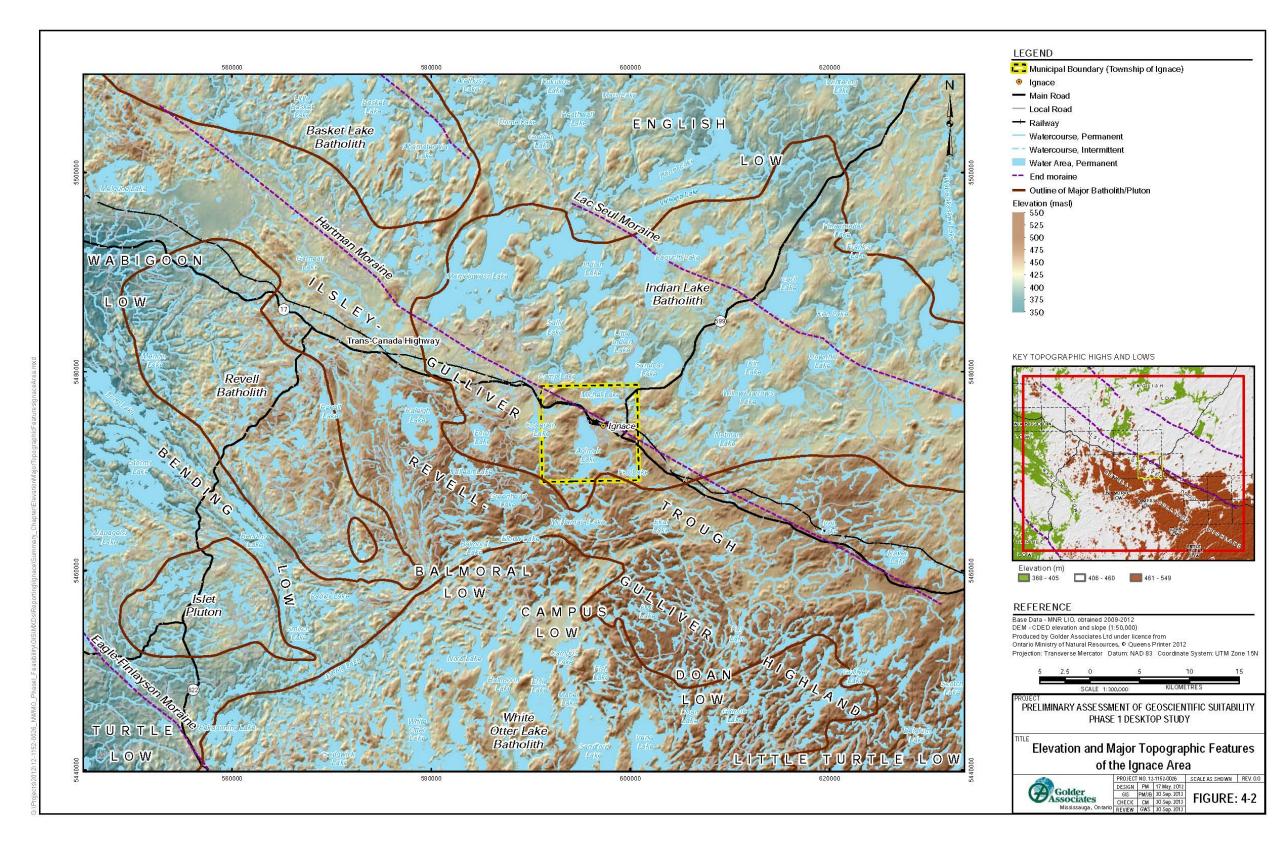


Figure 4-2: Elevation and Major Topographic Features of the Ignace Area

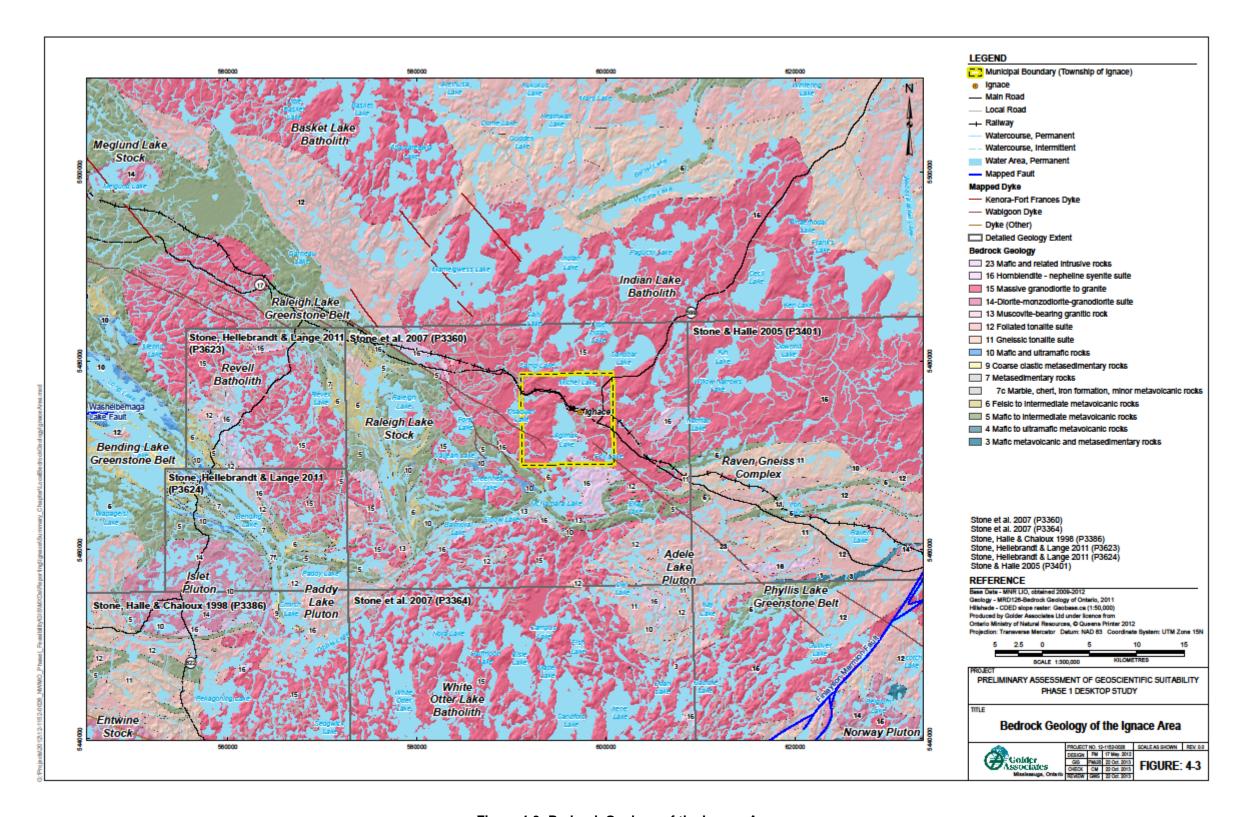


Figure 4-3: Bedrock Geology of the Ignace Area

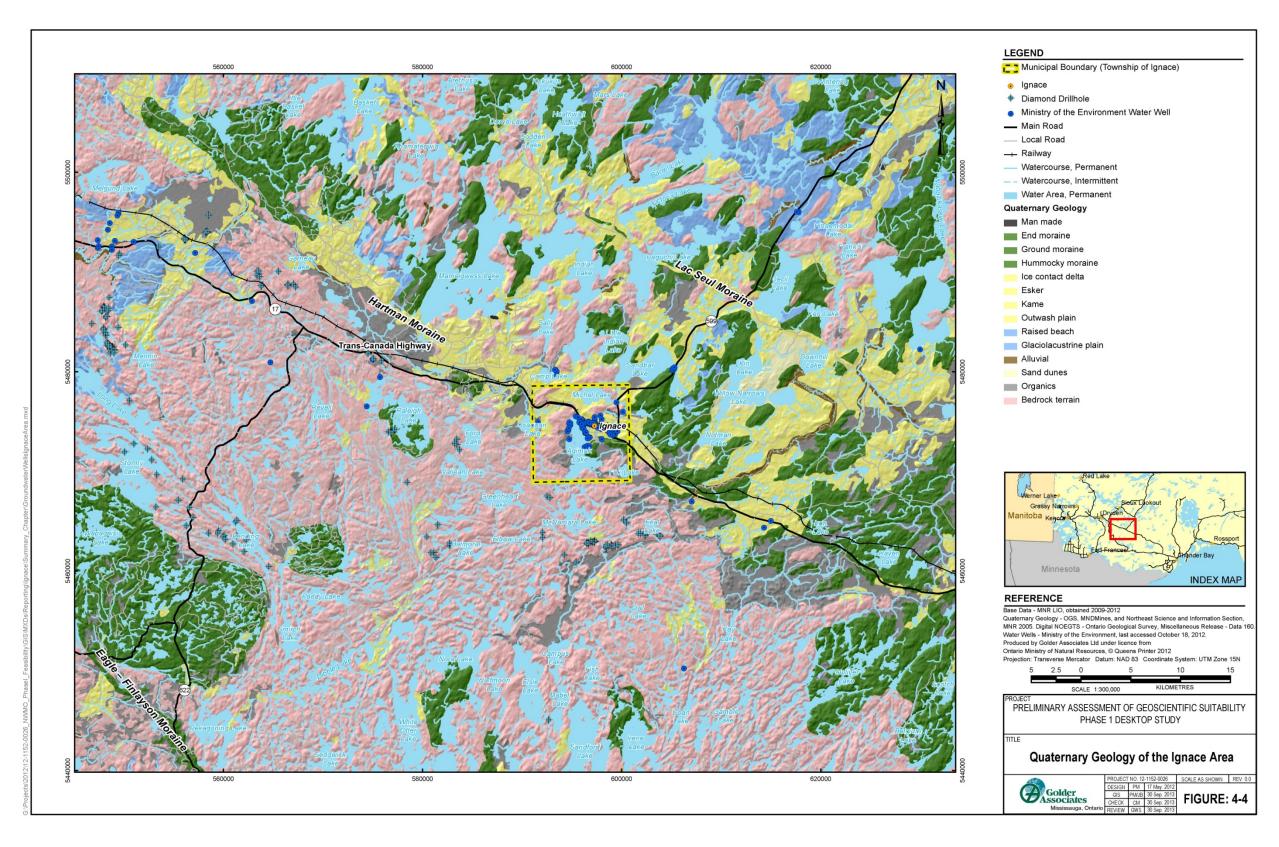


Figure 4-4: Quaternary Geology of the Ignace Area

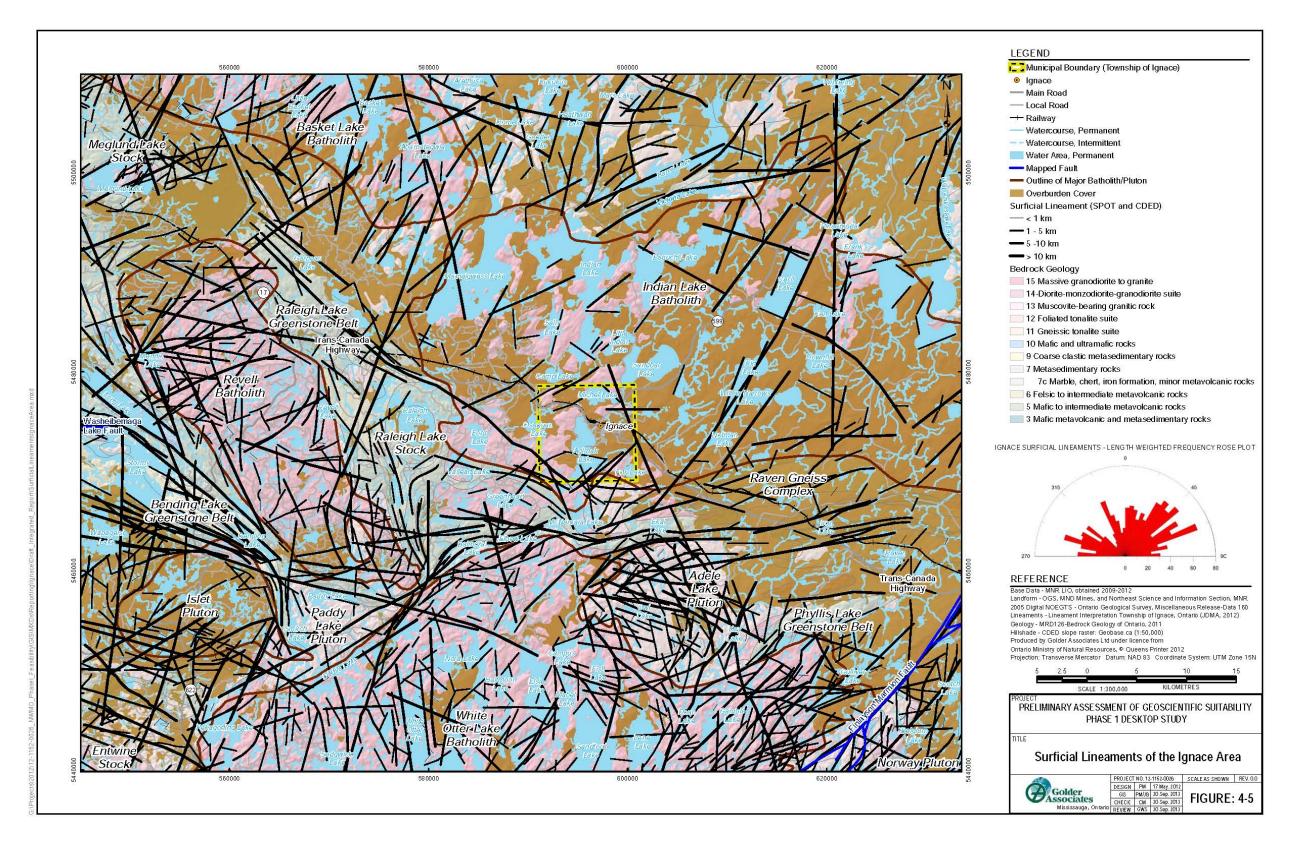


Figure 4-5: Surficial Lineaments of the Ignace Area

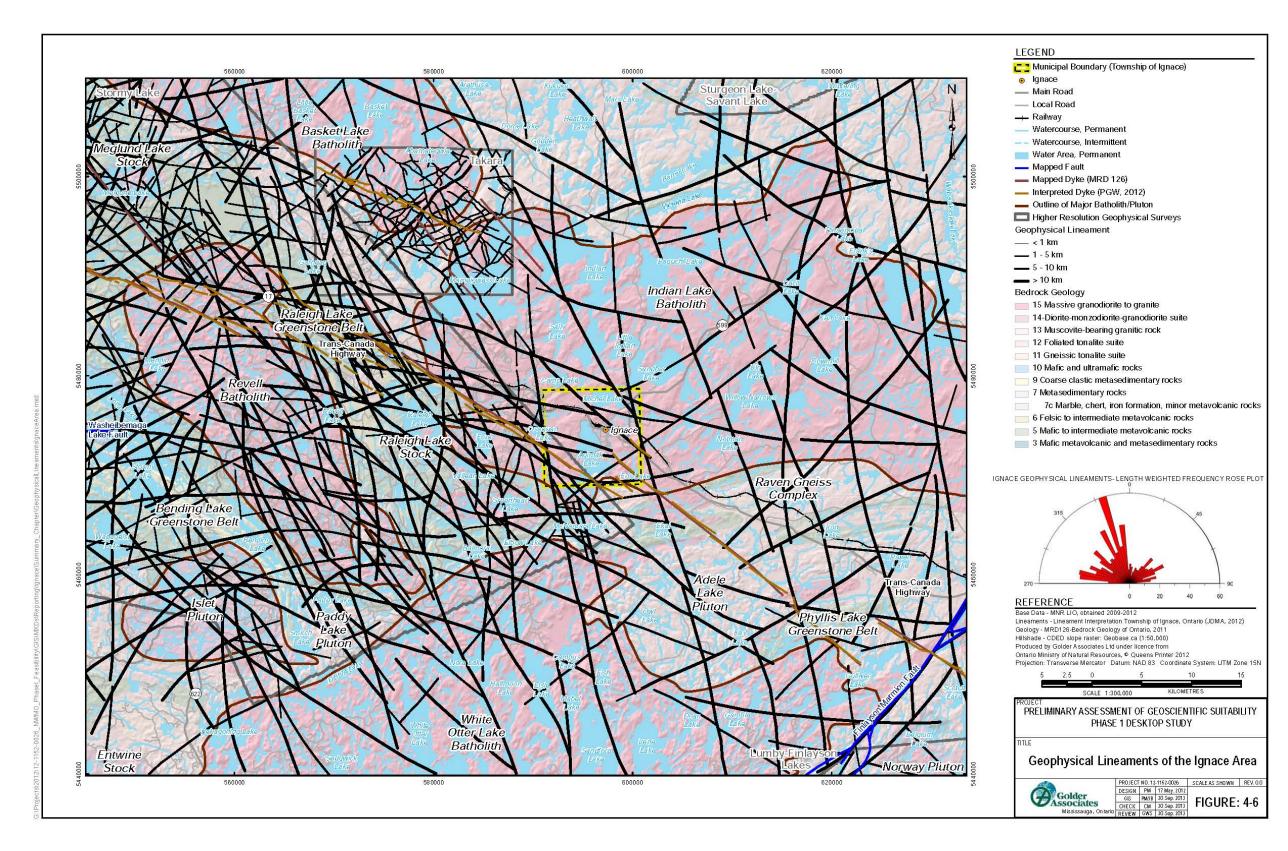


Figure 4-6: Geophysical Lineaments of the Ignace Area

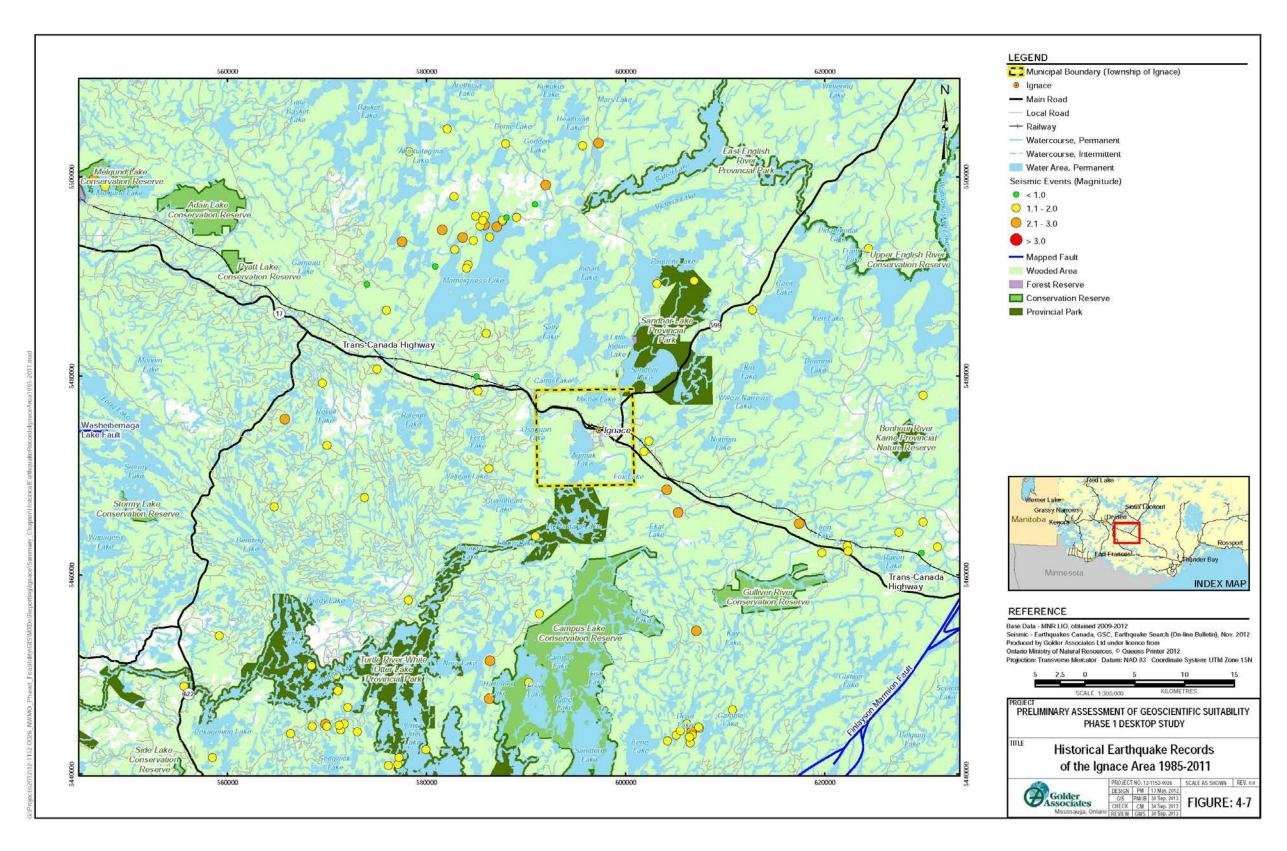


Figure 4-7: Historical Earthquakes Records of the Ignace Area 1985–2011

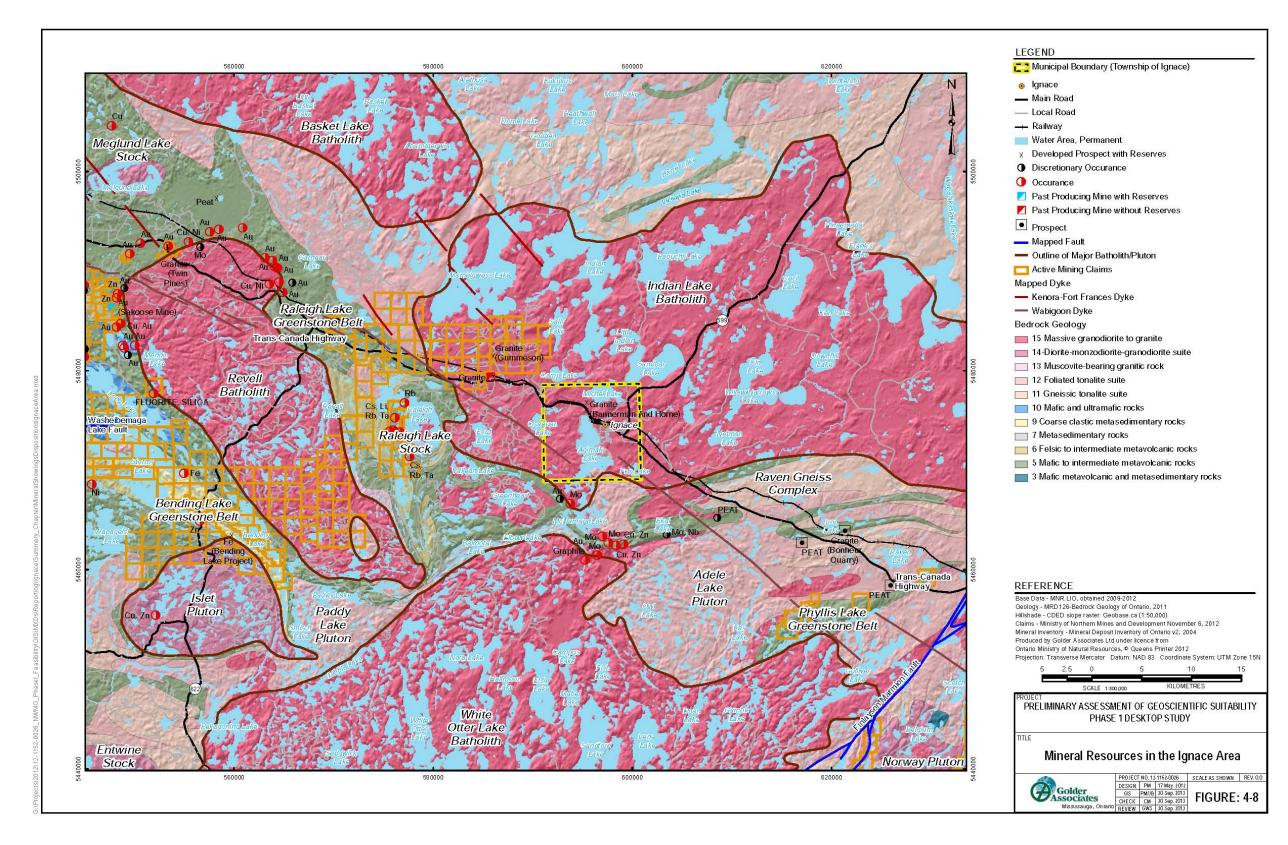


Figure 4-8: Mineral Resources in the Ignace Area

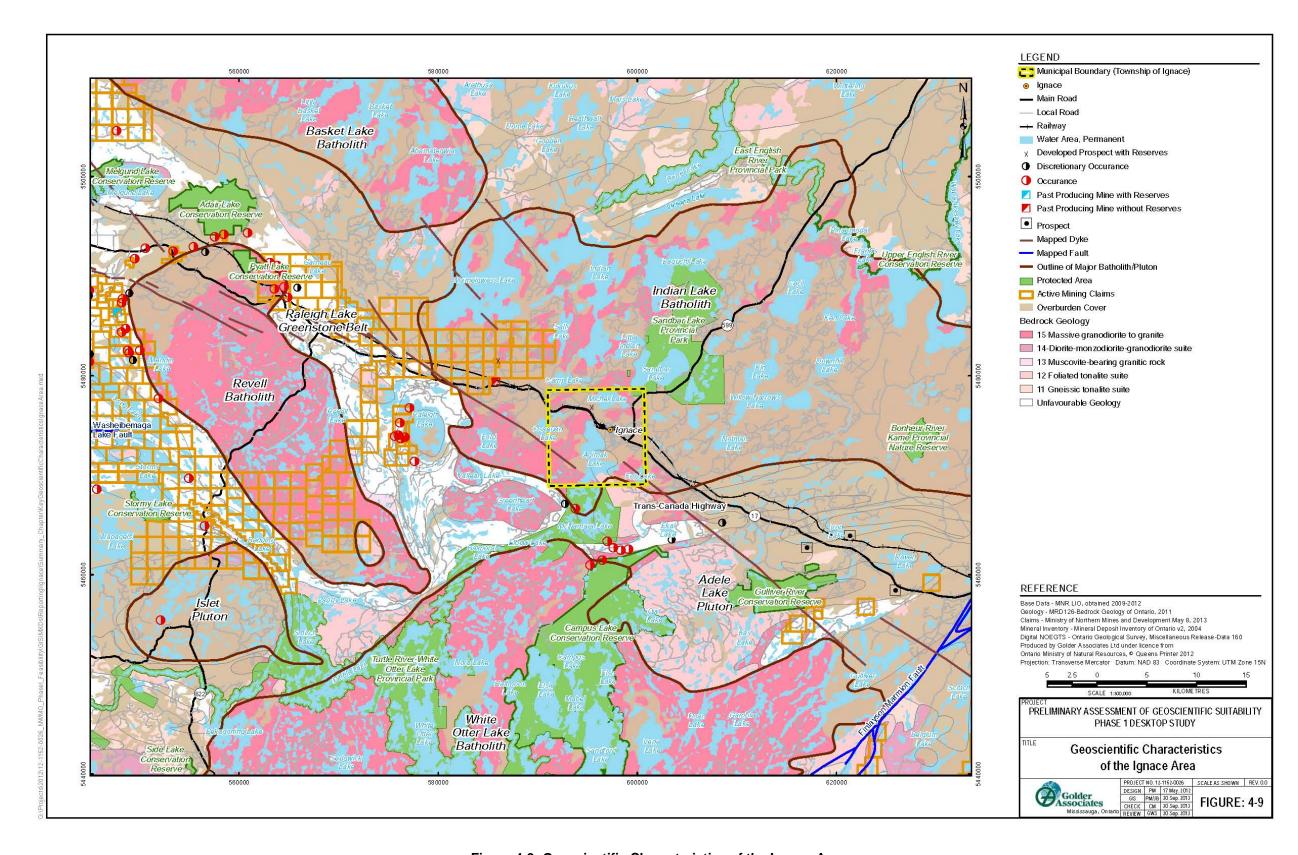


Figure 4-9: Geoscientific Characteristics of the Ignace Area

5. PRELIMINARY ENVIRONMENT AND SAFETY ASSESSMENT

5.1 Environment and Safety Assessment Approach

The objective of this preliminary assessment is to assess the potential to ensure the health and safety of people and the environment in the Ignace area, and to explore the potential to manage any environmental effects that might result from the Adaptive Phased Management (APM) Project. This is achieved by considering the following questions:

- 1. Is there anything in the natural environment that would preclude siting the repository somewhere in the lanace area?
- 2. If the repository is located somewhere in the Ignace area, would environmental effects which could not be managed be likely to occur during siting, construction, operation, or decommissioning and closure of the repository?
- 3. If the repository is located somewhere in the Ignace area, would postclosure health or environmental effects which could not be managed be likely to occur?

The assessment presented here takes into account the following factors:

- Safe containment and isolation of used nuclear fuel;
- Safe construction, operation and closure of the repository; and
- Potential to avoid ecologically sensitive areas and locally significant environmental and cultural features.

The assessment is conducted at a desktop level (i.e., based on readily available information). It is expected that surface natural environment information is not uniformly available within the Ignace area, so that a lack of identified features in some locations could simply be due to data limitations. It is also clear that there is limited information at typical repository depths, which limits the ability to make substantive comments on postclosure safety beyond those presented in the geoscientific assessment (Chapter 4). It is intended that suitability of potential siting areas will be further evaluated in a staged manner through a series of progressively more detailed scientific and technical studies. As part of these future activities, discussions with interested communities, surrounding communities, and Aboriginal peoples, as well as field studies, would be undertaken to aid in the characterization of environmental conditions.

The Initial Screening criteria include that there must be sufficient available land and that the available land must be outside protected areas, heritage sites, provincial parks and national parks (NWMO, 2010). This chapter begins to provide information on environmental features in the Ignace area, which may help inform the identification of potential suitable sites during subsequent stages of the site selection process.

The information presented in this chapter includes the following:

- General description of the environment;
- Assessment of potential effects on people and the environment in various project phases through closure and monitoring; and
- Assessment of postclosure safety aspects.

5.2 Description of the Environment

The environment and safety assessment is conducted within a defined geographic area around Ignace, referred to as the "Ignace area." For the purpose of this preliminary assessment, the area considered is the same as that selected for geoscientific assessment shown on Figure 4-1.

A detailed description of the environment for the Ignace area is provided in Golder (2013). Summary information is presented here.

5.2.1 Communities and Infrastructure

Figure 5-1 shows the location of the Township of Ignace within the regional area. Figure 5-1 also shows the infrastructure and major land use within the Ignace area, including the locations of parks, protected areas and Crown reserve lands.

The Township of Ignace is approximately 93 square kilometres in size, with a population of 1,202 (Statistics Canada, 2012). The settlement area is on the north shore of Lake Agimak, approximately 250 kilometres northwest of Thunder Bay and 110 kilometres southeast of Dryden, based on straight line distances (i.e., as the crow flies). More information on the Township of Ignace is provided in Chapter 7.

There are a number of Aboriginal communities and organizations in the Ignace area, including Lac Seul First Nation, Seine River First Nation and Wabigoon Lake First Nation. Métis Councils in the area include Atikokan and Area Métis Council, Kenora Métis Council, Northwest Métis Council and Sunset Country Métis Council as represented by the Lake of Woods/Lac Seul, Rainy Lake/Rainy River and Treaty 3 Traditional Territory Consultation Committee and Greenstone Métis Council, Superior North Shore Métis Council and Thunder Bay Métis Council as represented by Lakehead/Michipicoten/Nipigon Traditional Territory Consultation Committee and the Métis Nation of Ontario.

The Trans-Canada Highway (Highway 17) heads east-west through the community of Ignace, and Highway 599 heads northeast from the community. Highway 622 runs southwest from Highway 17 from between the settlement areas of Borups Corners and Raleigh. A rail corridor runs approximately parallel to Highway 17 through the study area, as does a natural gas pipeline. There are 230 kilovolt and 115 kilovolt transmission line corridors running through the area, paralleling Highways 17 and 599. The area is serviced by one municipal airport and a float plane dock. There are three operating landfills and a waste water treatment plant within the Ignace area.

Four provincial parks – Sandbar Lake, Turtle River-White Otter Lake, East English River and Bonheur River Kame Provincial Parks – and eight conservation reserves are located in the Ignace area.

The Ontario Archaeological Sites Database identifies 45 known archaeological sites in the Ignace area, with seven of these found within the Township boundaries. The potential for other archaeological and historical sites around Agimak Lake is considered to be high given the sites already documented within and around the lake. Sites identified at the periphery of the Ignace area include pictographs or rock paintings, pre-contact Aboriginal sites and Euro-Canadian sites. Local heritage sites would be further confirmed in discussion with the community and Aboriginal peoples in the area, should the community proceed in the site selection process.

Trapline Licence Areas are located in areas to the south of Highway 17.

As discussed in Section 4.3.7, water wells in the Ignace area obtain water from the overburden or shallow bedrock. The Ontario Ministry of the Environment (MOE) water well database contains 120 records in the Ignace area, ranging from 4.5 to 154 metres in depth (MOE, 2012). No potable water supply wells are known to exploit aquifers at typical repository depths in the Ignace area or anywhere else in northern Ontario.

5.2.2 Natural Environment

As described in Chapter 4, the geology of the Ignace area is dominated by the Canadian Shield. The Ignace area lies in the Severn Uplands, featuring the broadly rolling surfaces of Canadian Shield bedrock that occupies most of northwestern Ontario, either exposed at surface or shallowly covered with Quaternary glacial deposits. Terrains in the Severn Uplands contain numerous lakes, and the terrain of the Ignace area is typical in that regard.

The land surface around Ignace varies somewhat from the region in that there is considerable relief between the lakes in most areas, and elevation ranges from 368 metres above sea level, with lower elevations in the northeast and west, to 554 metres above sea level in the southeast. At the periphery of the Ignace area, the Hartman and Lac Seul moraines represent dominant topographic features. Geologically, the Ignace area is situated in the Wabigoon subprovince, which is part of the western region of the Superior Province of the Canadian Shield. The Ignace area is located on the southwestern edge of the Indian Lake batholith, an irregularly shaped granitic intrusion that covers approximately 1,366 square kilometres and extends well beyond the boundaries of the Ignace area. There are also other batholiths in the Ignace area.

The Ignace area has a primarily continental climate, with cold winters and mild summers with most precipitation falling in the form of summer showers and thunderstorms. Although winter snowfall amounts are moderate, they do not make up the majority of annual precipitation.

Figure 5-2 shows the significant natural features within the Ignace area, including watershed boundaries, significant ecological areas, wintering areas, calving and spawning sites, and nesting areas for known rare species. This information will be further developed in the future through discussions with interested communities and Aboriginal peoples, as well as field studies, should the community proceed in the site selection process.

The Ignace area is located within the Nelson River Drainage Area, which drains into the Nelson River basin, and eventually into Hudson Bay. While the Township of Ignace lies within the Upper English sub-basin, the surrounding areas to the west and south include the Wabigoon and the Central Rainy sub-basins. The Ignace area is abundant in lakes, which are interconnected by a network of rivers, such as the Wabigoon River, Bending River and Gulliver River.

There are three coolwater lakes located around the periphery of the Township of Ignace – Agimak, Michel and Osaquan – and a major coldwater fishery exists in Indian Lake, north of the Township of Ignace (MNR, 2009). The Ignace area supports recreational and commercial fishing, with species including walleye, northern pike, brook trout, lake trout, smallmouth bass, perch and whitefish (MNR, 2009; Township of Ignace, 2007).

Ignace lies in a transition zone between the Boreal and the Great Lakes-St. Lawrence Forest (Watkins, 2011). The two major surface soil types – clay and sand – support conifer and mixed

forest types with spruces, pines, cedar, tamarack, poplars, birch and ashes (Lawson, 2004). Forestry is a major industry in the area and the largest single land use, with more than 75 per cent productive forest. The Township of Ignace lies in the southwestern limit of the English River Forest Management Unit (Dryden District), managed by Resolute FP Canada Inc.

The region's forests provide habitat for wildlife, including game, fur-bearing mammals and birds. Management of featured species populations (e.g., moose), and concentration and nesting areas for raptors, herons and waterfowl, are a focus of the Ontario Ministry of Natural Resources (MNR) forest management planning in this area.

The Natural Heritage Information Centre (NHIC, 2012) identified one species observed within the Ignace area that is listed as Endangered (END), Threatened (THR) or Special Concern (SC) either under the Ontario *Endangered Species Act*, 2007, or the Federal *Species at Risk Act*, 2012. This is the grey fox. Using habitat range mapping, an additional 15 END, THR or SC species are identified to have a range that overlaps the Ignace area (ROM, 2012; Oldham and Weller, 2000; Cadman et al., 2007; Holmes et al., 1991). In particular, wolverine (provincially THR and SC nationally) and woodland caribou (THR provincially and federally), each have a current range that reaches the northern portion of the Ignace area. The ranges for provincially END eastern cougar and golden eagle also extend to the region, as does provincially THR lake sturgeon (northwestern Ontario population). Further data collection through site-specific surveys and potential discussions with interested communities and Aboriginal peoples would be needed to refine habitat use and suitability for these species, should the community proceed in the site selection process.

5.2.3 Natural Hazards

Natural hazards may be important with respect to operational and postclosure safety of the repository. Potential natural hazards that could occur in the Ignace area are described in the Environment Report (Golder, 2013). A preliminary qualitative assessment of potential natural hazards is summarized below.

- Earthquakes Low risk Located in a seismically stable region of the Canadian Shield and has a low seismic hazard rating (NRCan, 2010) (see Chapter 4 for additional information).
- Tornadoes/Hurricanes Low risk Located in an area with a low tornado frequency (<0.2 tornadoes per year/10,000 square kilometres), but where there is a potential for F2–F5 tornadoes (Sills et al., 2012) and is located outside the geographic area where hurricanes occur.
- Flooding Low risk General risk of flooding is low due to small catchment areas and modestly rugged terrain. Risk will vary based on specific location.
- Drought Low risk Risk of drought is low and unlikely to affect the viability of local water sources.
- Snow/Ice Low risk Total average annual snowfall is moderate (240 centimetres), and extreme snowfall events are uncommon.
- Fire Possible risk Forest fires occur in the area, although historically they have been less than 50 square kilometres in size and have affected only 3 per cent of the area over a 35year period.
- Landslide Low risk General risk of landslide is low due to stable slopes of modest gradients and low seismic hazard rating. Risk will vary based on specific location.
- Tsunami Negligible risk Low seismic hazard rating and absence of sufficiently large water bodies.

5.2.4 Environment Summary

Table 5-1 presents summary information for the Ignace area taken from the Environment Report (Golder, 2013).

Table 5-1: Summary of Environmental Features Within the Ignace Area

Environmental Feature	Summary
Protected Areas	
Known Heritage Sites (Including Archaeological Sites)	Yes
Provincial Parks, Conservation Reserves	Yes
Wetlands	Yes
Infrastructure	
Availability of Major Water Source Within 5 kilometres	Yes
Major and Minor Road Access	Yes
Major Utility Alignments	Yes
Nearby Communities	Yes
Land Use	
Water Body/Wetland Coverage	18%/7%
Active Agriculture	No
Active Forestry	Yes
Active Trapping and Hunting	Yes
Active Sport or Commercial Fishery	Yes
Natural Environment	
Potential Habitat Area for Endangered/Threatened/Species at Risk	Yes
Presence of Known Important Terrestrial Habitat Areas	Yes
Presence of Known Important Aquatic Habitat Areas	Yes
Areas of Natural and Scientific Interest (ANSIs) and Earth or Life Science Sites	Yes
Natural Hazards	
Occurrence of Forest Fires	Yes
Potential for Earthquakes	Low
Potential for Tornadoes or Hurricanes	Low
Potential for Flooding, Drought, Extreme Snow and Ice	Low
Potential for Landslides	Low

5.3 Potential Environmental Effects

This section presents the results of a high-level screening assessment performed to identify potential interactions between the project and the environment. The assessment considers:

- Activities associated with each project phase through closure and monitoring;
- Potential interaction of the activities with the environment;
- Environmental components that could be affected by the interaction;
- Potential effects of the interaction with the environmental components; and
- The potential for mitigation measures to avoid or minimize adverse effects.

The interactions, effects and mitigation measures are determined by reference to existing Canadian and international environmental assessments, and not through site-specific analyses. Lastly, a judgment of the significance of residual adverse effects is made assuming implementation of feasible management or mitigation.

Since specific candidate site(s) within the Ignace area have not been defined, the assessment reflects general conditions across the area. A full environmental assessment would eventually be completed for any preferred site once determined, in accordance with the *Canadian Environmental Assessment Act*, 2012.

The environment is described by individual environmental components, each of which represents physical, biophysical, or social features that could be affected by the project. Environmental components used to understand the potential for environment effects at this preliminary assessment phase are:

- Atmospheric Environment: air quality, noise, vibration and light;
- Subsurface Environment: geology, hydrogeology, and groundwater quality;
- Aquatic Environment: surface water quality, surface water quantity and flow, sediment quality, and aquatic habitat and communities including sensitive species;
- Terrestrial Environment: vegetation communities, soil quality, wildlife habitat and communities, natural heritage features and sensitive species;
- Radiation and Radioactivity: radiation dose to humans, including members of the public and project workers, and radiation dose to non-human biota; and
- Cultural Resources: Aboriginal heritage resources and Euro-Canadian heritage resources.

5.3.1 Potential Effects During the Site Selection Process

As explained in Section 1.5, the site selection process includes the identification of potential sites within the smaller number of communities and subsequent detailed investigations of preferred sites in communities that continue in the site selection process. These investigations will involve field surveys to better characterize the site-specific environment, including airborne geophysics, detailed geological mapping, drilling and testing of boreholes, and environmental surveys. Activities may include line cutting and temporary road construction activities to construct access routes to sites undergoing detailed evaluation.

Table 5-2 summarizes the generic project-environment interactions that could occur during the site selection process. These activities may result in environmental effects associated with noise, vegetation clearing for site access, drilling/blasting and increased traffic. Site-specific

project-environment interactions for the Ignace area would need to be evaluated during subsequent steps of the site selection process.

Implementation of an environmental management plan for these activities would be expected to reduce the effects. For example, drilling fluids associated with site exploration boreholes would be contained at the site and disposed of appropriately. In addition, the location of drill sites and the alignment of roads for access to drill sites (if required) would be determined collaboratively with the community and Aboriginal peoples, and be designed to avoid protected areas, habitat areas for species of conservation concern and heritage sites. Timing of construction activities would be controlled to mitigate effects on biota if any potential interactions are identified.

Overall, no project-environment interactions are identified that would prevent activities associated with site selection in the Ignace area.

Table 5-2: Potential Interactions With the Biophysical Environment During Site Selection Process

Environmental Component	Main Considerations	Is there Potential for an Effect?	Is Management and Mitigation Possible?	Are Significant Residual Effects Anticipated?
Atmospheric Environment	Vehicle emissions, dust, noise, light, vibration from blasting	Yes	Yes	No
Subsurface Environment	Change in groundwater quality and flow from site clearing and blasting	Yes	Yes	No
Aquatic Environment	Change in surface water quality and flow from site clearing, disturbance to aquatic habitat or biota from access construction, vibration due to blasting	Yes	Yes	No
Terrestrial Environment	Clearing and disturbance to terrestrial habitat or biota from access construction, noise, vibration from blasting, increase in traffic	Yes	Yes	No
Radiation and Radioactivity	None – no additional radiation beyond natural background	No	_	_
Cultural Resources	Disturbance of archaeological resources from clearing	Yes	Yes	No

5.3.2 Potential Effects During Construction

The Construction Phase comprises the development of the selected site, construction of facilities, utilities and infrastructure necessary to support development and operation of the project, and excavation of the underground facilities and some of the placement rooms. During this phase, surface and underground facilities will be installed and commissioned, and will be ready to begin receiving used fuel. This phase could take 10 or more years to complete. A general description of the facility is provided in Chapter 3. Site preparation and construction would occur following completion and approval of an environmental assessment under the *Canadian Environmental Assessment Act*, 2012, and after applicable permits have been obtained.

A substantial workforce would be expected. Since the Township of Ignace and its periphery contain a large area in which the repository could be located, accommodations for the temporary construction workers would be needed; the location of this camp would be determined collaboratively with the community, surrounding communities and Aboriginal peoples in the area. The accommodations could have capacity for up to 600 temporary workers, and include supporting facilities such as kitchen and dining areas (see Chapter 3). Planning of such accommodations and facilities would be undertaken collaboratively with the community and take into account opportunities for fostering well-being of the community and area as discussed in Chapter 7.

Lay-down areas with storage and yard facilities for materials and equipment will also be necessary. It is assumed that new access road and railway systems may be required to provide access to the project site.

Temporary infrastructure to support the construction workforce and activities, including sewage treatment, water supply, and waste management facilities, would be made available at the project site until permanent infrastructure (i.e., powerhouse, water treatment plant, sewage treatment plant, landfill) are established. Electricity for site preparation activities and for early construction activities is assumed to be provided by diesel generators. Heating for construction trailers and any temporary worker accommodations is assumed to use natural gas or propane.

During site preparation, the main activities would include clearing existing vegetation, levelling the site, and installing site drainage systems to manage surface run-off. Fuel storage and water storage tanks would also be located at the site to facilitate construction activities.

The major activity during construction would be the development of underground facilities. Repository construction begins with shaft sinking and full development of underground tunnels and service areas. This will include development of the Underground Demonstration Facility. The service shaft, waste shaft and upcast ventilation shaft would be excavated by controlled drill and blast techniques. Repository access tunnels would also use controlled drill and blast techniques or rock boring technology, designed to minimize damage to the surrounding rock. Once the shafts and access tunnels are complete, the first panel of placement rooms would be excavated. The remainder of placement room excavations would take place during the Operation Phase.

For a 4.6 million fuel bundle repository, storage of the excavated rock is expected to require an area of about 700 metres by 700 metres, with a height between 3 metres and 6 metres. A small portion of the excavated rock would be maintained on-site to support aggregate operations, with the balance transferred to the excavated rock disposal area, whose location would be

determined collaboratively with the community and area (Chapter 3). The disposal area will include a stormwater run-off pond to collect and manage the effluent before release to the environment in accordance with applicable regulatory requirements. Depending on the composition of the excavated rock and the consequence of its exposure to environmental conditions, some consideration may need to be given to the potential production of acid rock drainage. Any mitigating measures required will form part of the overall environmental management program that will be developed in detail in later steps of the site selection process.

The construction of both above ground and underground facilities will require dewatering, as well as surface water run-off management, during the construction stages. Intermediate and deep groundwater generated during dewatering will require treatment for dissolved solids (e.g., iron and manganese) prior to release into the environment, whereas shallow groundwater and surface water run-off is not likely to require significant treatment. Water taking and water discharge into the environment will be strictly managed in accordance with provincial regulations.

During this phase, it would also be necessary to construct the permanent surface buildings and complete installation of common services, including waste management systems, utilities, and process and potable water supplies. Given that landfill space in the Ignace area is limited, and taking into account that many existing local commercial facilities operate their own landfills, it is assumed that a landfill would be constructed and operated at the project site throughout the Construction, Operation, Extended Monitoring, and Decommissioning and Closure Phases. It is assumed that an aggregate (rock crushing) plant and a concrete batch plant would need to be established on-site, and then operate as necessary until the repository is closed.

Buildings and facilities that are designated to be within the Nuclear Security Protected Area of the complex would be surrounded by a security fence, and lighting would be provided along the fence and at building entrances. A perimeter fence around the entire complex would also be installed. The fenced portion of the site is anticipated to occupy an area of about 600 metres by 550 metres, with an additional fenced portion measuring about 100 metres by 100 metres located some distance away, housing a ventilation shaft. During this phase, water would be required primarily for drilling and excavation, for concrete mixing, and for worker drinking and personal use. Service water would be provided from a local, suitable source.

Current planning assumptions indicate the duration of this period would be about 10 years. The material requirements during this phase (water, cement, rock movement, traffic) would be of a scale and nature similar to other large mine or construction projects.

Table 5-3 summarizes the project-environment interactions that are expected to occur during the Construction Phase. This phase is the most disruptive to the biophysical environment. Construction activities may result in environmental effects associated with vegetation clearing, drilling and blasting, excavation, excavated rock storage, hardening of surfaces, placement of infrastructure, surface water and groundwater management, emissions from vehicles and equipment, dust, noise and increased traffic.

In-design mitigation measures and implementation of an environmental management plan would reduce the environmental effects. Measures may include selection of infrastructure and corridor locations to avoid protected areas, habitat areas for communities or species of conservation concern, and heritage sites. Equipment will be designed to control emissions to air and to reduce noise. Dewatering for subsurface construction, surface water drainage

management, operational and potable water supply, and waste water management would be designed and implemented in compliance with applicable regulations.

Within the Ignace area, it is anticipated, based simply on the amount of area, that sites exist that avoid protected areas, and therefore, site preparation and construction activities could be undertaken. Feasibility will be reliant on appropriate understanding of the environmental conditions at the site scale, in-design mitigation, and compliance with an environmental management plan designed around applicable legislation.

Overall, no project-environment interactions are identified that would prevent activities associated with site preparation and construction in the Ignace area.

Table 5-3: Potential Interactions With the Biophysical Environment During Construction

Environmental Component	Main Considerations	Is There Potential for an Effect?	Is Management and Mitigation Possible?	Are Significant Residual Effects Anticipated?
Atmospheric Environment	Vehicle and equipment emissions, dust, noise, light, vibration due to blasting	Yes	Yes	No
Subsurface Environment	Change in groundwater quality and flow due to withdrawal for supply, drawdown for drilling and construction dewatering, and management of run-off from hardened surfaces	Yes	Yes	No
Aquatic Environment	Change in surface water quality or flow, disturbance to aquatic habitat or biota due to placement of infrastructure and required water supply, vibration due to blasting	Yes	Yes	No
Terrestrial Environment	Clearing and disturbance to terrestrial habitat or biota from infrastructure or rock pile placement, noise, vibration from blasting, increase in traffic	Yes	Yes	No
Radiation and Radioactivity	Doses to humans and biota from radon and natural rock activity	Yes	Yes	No
Cultural Resources	Disturbance of archaeological resources from clearing, placement of infrastructure, blasting	Yes	Yes	No

5.3.3 Potential Effects During Operation

The Operation Phase includes the receipt, packaging and placement of used fuel in the repository. For a used fuel inventory of 4.6 million bundles, repository operations would last about 38 years (Chapter 3). Facility operations would only begin when all approvals, including a Canadian Nuclear Safety Commission (CNSC) operating licence, have been received.

All used fuel manipulations will take place in the Used Fuel Packaging Plant. This is a multistory reinforced concrete structure designed for receiving empty used fuel containers, receiving filled transportation casks, transferring used fuel bundles from the transportation casks to the used fuel containers, and sealing, inspecting and dispatching filled used fuel containers for placement in the repository. Each placement site would be sealed following container placement. Once all sites in a placement room are sealed, the entire room would be closed and sealed.

Most steps in the packaging process are remotely operated, taking place in radiation-shielded rooms. Radioactive areas are maintained at a slightly negative pressure to preclude the spread of contamination. Ventilation air is cleaned, filtered and monitored prior to leaving the facility. Radioactive releases during normal operation are anticipated to be a very small fraction of the regulatory limits.

To meet regulatory requirements, the safety analysis will investigate the consequences of upsets and accidents occurring during the Operation Phase. While the specific events to be analyzed will be defined in the future, such occurrences as loss of power, loss of ventilation and dropping of a container will be addressed to verify and demonstrate robustness of the design. Analysis of similar events at other proposed used fuel repositories indicates the consequences are anticipated to be well below the regulatory limits.

An environmental monitoring system will be established to monitor for environmental effects, to optimize facility performance and to demonstrate regulatory compliance. The environmental monitoring program would consist, as a minimum, of the following components:

- Groundwater Monitoring;
- Stormwater/Surface Water Monitoring;
- Air Quality Monitoring;
- · Meteorological Monitoring; and
- Seismic and Vibration Monitoring.

Maintenance of the equipment and facilities, including safety checks and inspections, would be routinely undertaken during this phase. Support activities that would be carried out include preparation of buffer, backfill and repository sealing materials used in borehole and placement room sealing, rock crushing and concrete mixing. The main external supplies would be the containers and the clay seal materials, which would be shipped through the area to the site.

The Operation Phase also includes continued excavation of additional placement rooms, which could involve drilling and blasting, tunnel boring, removal of rock and continued operation of the excavated rock stockpile area.

Raw water for the site would be sourced locally at the rate needed to meet the demands of site personnel, concrete production, sand production and dust control. Water is not required for cooling of the used fuel.

Sewage collected from all serviced buildings will be piped to a Sewage Treatment Plant for treatment to provincial standards prior to discharge.

Several ponds will be established to affect either process water or stormwater control. All the ponds will be lined over their base and embankments with polyethylene for protection and to prevent water infiltration into the ground. Collected flows will be quality monitored and treated as required before being directed to downstream process (e.g., aggregate crushing plant) or to the off-site discharge.

Low- and intermediate-level radioactive waste will be handled as separate waste streams. Active solid waste may be generated in the Used Fuel Packaging Plant, the Auxiliary Building and the active liquid waste treatment process. These wastes would consist of such things as modules from the incoming transport containers, filters, spent resins, and cleaning materials.

Active solid wastes that are not or cannot be decontaminated to free-release limits will be placed into approved transportation containers and shipped off-site to a licensed long-term management facility.

Active liquid waste may be generated in the Used Fuel Packaging Plant and the Auxiliary Building. These wastes would originate from decontamination of used fuel modules, cell wash downs, and the wet decontamination of irradiated fuel transport casks and containers. Active liquid waste would be managed in two facilities – a storage building and a waste treatment building, with the storage building incorporating secondary containment for spills or leaks. Most of these liquids will be cleaned on-site and returned to the environment with any residuals being sent to off-site disposal.

Monitoring would be conducted throughout the Operation Phase, including a period of time after the last used fuel containers have been placed prior to the start of decommissioning.

Activities could include emissions monitoring, environmental monitoring, repository performance monitoring, and maintenance activities. Postclosure monitoring is discussed in Section 5.4.

Table 5-4 summarizes the project-environment interactions that are expected to occur during the Operation Phase. Implementation of an environmental management plan, well-defined operating procedures, and followup on a comprehensive monitoring program would be expected to reduce the environmental effects.

Overall, no project-environment interactions are identified that would prevent operating the repository in the Ignace area.

Table 5-4: Potential Interactions With the Biophysical Environment During Operation

Environmental Component	Main Considerations	Is There Potential for an Effect?	Is Management and Mitigation Possible?	Are Significant Residual Effects Anticipated?
Atmospheric Environment	Vehicle and equipment emissions, dust, noise, light, vibration due to underground blasting	Yes	Yes	No
Subsurface Environment	Change in groundwater quality and flow due to withdrawal and dewatering, and management of run-off from hardened surfaces and the excavated rock pile	Yes	Yes	No
Aquatic Environment	Change in surface water quality or flow, disturbance to aquatic habitat or biota due to placement of infrastructure and required water supply, run-off from surfaces and the rock pile, and vibration due to underground blasting	Yes	Yes	No
Terrestrial Environment	Disturbance to terrestrial habitat or biota from infrastructure or rock pile placement/run-off, noise, vibration from blasting, increase in traffic	Yes	Yes	No
Radiation and Radioactivity	Doses to humans and biota from radon, natural rock activity and repository operation	Yes	Yes	No
Cultural Resources	Disturbance to local enjoyment of the area	Yes	Yes	No

5.3.4 Potential Effects During Decommissioning and Closure

The Decommissioning and Closure Phase of the project would begin once placement operations have been completed, sufficient performance monitoring data have been collected to support approval to decommission, a decommissioning licence has been granted, and the community has agreed to proceed to this phase. This phase would end when the repository has been sealed and all surface facilities have been decontaminated and removed. Monitoring would continue for a period of time as determined in discussion with regulatory authorities and the community. The main activities undertaken during this phase would include:

- Decontamination, dismantling, and removal of surface and underground infrastructure and facilities, including water intake structures;
- Sealing of tunnels, shafts and service areas;
- Sealing of all surface boreholes and those subsurface boreholes not required for monitoring;
- Closure of the on-site landfill; and
- Monitoring as necessary.

Once the repository is sealed and all buildings and facilities are removed, the area must be shown to meet regulatory limits for the agreed-upon end-state land use. This would include landscaping and restoration of natural habitat on the site.

Before the facility is closed, used fuel handling activities would cease, all the underground placement rooms would be sealed, and any related radiological emissions would stop. During closure, any residual radioactive materials would be removed. Structures used for radioactive work would be carefully dismantled to limit the amount of dust produced. Any radioactive soil would be managed in accordance with applicable regulations or guidelines. The radiological releases are anticipated to be a small fraction of regulatory limits and no greater than those during the Operation Phase.

Table 5-5 summarizes the project-environment interactions that are expected to occur during the Decommissioning and Closure Phase. The potential environmental effects are expected to be similar to those encountered during site preparation and construction, with the exception of the presence of residual radioactive materials.

The implementation of an environmental management plan specific to this phase of the project, along with continued occupational dose management programs, would reduce potential effects on humans and the environment. More generally, the net effect of the decommissioning would be to reduce the surface footprint of the repository and therefore would in general be beneficial to the environment after completion.

Overall, no project-environment interactions are identified that would prevent decommissioning and closing the repository in the Ignace area.

Table 5-5: Potential Interactions With the Biophysical Environment During Decommissioning and Closure Activities

Environmental Component	Main Considerations	Is There Potential for an Effect?	Is Management and Mitigation Possible?	Are Significant Residual Effects Anticipated?
Atmospheric Environment	Vehicle and equipment emissions, dust, noise, and light	Yes	Yes	No
Subsurface Environment	Change in groundwater quality and flow due to closure of system for withdrawal for supply and management of run-off from hardened surfaces and the rock pile	Yes	Yes	No
Aquatic Environment	Change in surface water quality or flow, disturbance to aquatic habitat or biota due to removal of infrastructure, run-off from the rock pile and required water supply	Yes	Yes	No
Terrestrial Environment	Clearing and disturbance to terrestrial habitat or biota from infrastructure or rock pile removal, noise, increase in traffic	Yes	Yes	No
Radiation and Radioactivity	Doses to humans and biota from radon and from residual radioactivity during infrastructure removal operations	Yes	Yes	No
Cultural Resources	Disturbance to local enjoyment of the area	Yes	Yes	No

5.3.5 Potential Effects During Monitoring

The conceptual project design makes provision for up to two periods of monitoring; however, specific details would be developed in collaboration with the local community. The first of these periods would occur during operation after the placement activities are completed and prior to the initiation of the Decommissioning and Closure Phase. The other monitoring period may occur during decommissioning. Activities during these monitoring periods could involve monitoring conditions in the repository itself, as well as monitoring environmental factors in the geosphere and biosphere (i.e., subsurface and surface environments).

Monitoring activities may require human presence. Such activities could include managing boreholes and acoustic monitors, and conducting air, water and biology surveys or sampling. These would likely use existing borehole sites and roads. When compared to the environmental effects associated with the earlier project phases, potential environmental effects associated

with conducting this monitoring are likely to result in fewer environmental effects and are therefore not discussed further.

Following site restoration and a period of monitoring, and with community agreement, a licence to abandon the site would be obtained. In this regard, "abandon" (a term that exists within the regulatory framework) means that the site would not require ongoing regulatory controls and licensing by the CNSC. While further monitoring would not be legally required, monitoring could be continued depending on arrangements with the local community. It is possible that permanent markers would be installed to inform future generations of the presence of the sealed repository.

5.4 Postclosure Safety

5.4.1 Postclosure Performance

In the repository design, the radioactivity is initially contained within the used nuclear fuel. The bulk of the used fuel (98 per cent) is solid ceramic uranium dioxide.

The used nuclear fuel is sealed in durable metal containers and placed in an engineered structure excavated deep within a stable rock formation. The layout of the repository would be a network of tunnels and placement rooms designed to accommodate the rock structure and stresses, the groundwater flow system, and other subsurface conditions at the site. A clay buffer material would surround each container, and backfill material and other seals would close off the rooms and fill the shafts.

The rock and deep groundwater that surround the repository would provide stable mechanical and chemical conditions that would promote containment of the wastes for long times.

After closure, the repository would initially (within about 100 years) heat up to a maximum temperature of around 100°C and then slowly cool back to ambient rock temperatures. Within several hundred years, natural groundwater within the rock would seep back into the facility and re-saturate the space in the clay buffer and room backfill. During this same period, the majority of the initial (and more radioactive) fission products in the used fuel would decay to stable, non-radioactive elements. However, the residual radioactivity is still hazardous, and would include long-lived fission products, actinides and uranium decay products.

The potential effects of the used fuel repository over the very long term would be from potential releases of radionuclides and other non-radioactive contaminants leached or dissolved from the placed used fuel. These contaminants could migrate into the bedrock and deep groundwater, and could eventually reach the surface environment.

5.4.2 Postclosure Assessment

To support the design and to check the long-term site safety, a postclosure safety assessment would be performed. In this assessment, computer models are applied to a suite of analysis cases to determine potential effects on the health and safety of persons and the environment. The assessment time frame extends from closure until the time at which the maximum impact is predicted, with a one-million-year baseline adopted based on the time period required for the used fuel radioactivity to decay to essentially the same level as that in an equivalent amount of natural uranium.

The postclosure assessment does not predict the future, but instead examines potential consequences from various postulated scenarios, ranging from likely to "what if." The Normal Evolution Scenario represents a reasonable extrapolation of the site and repository, and accounts for anticipated significant events such as glaciation. Sensitivity studies assume degraded performance of various components of the multi-barrier system to demonstrate the conclusions are not especially sensitive to uncertainties in the input information. Disruptive Scenarios postulate the occurrence of unlikely events leading to possible penetration of barriers and abnormal loss of containment.

Assessing the postclosure suitability of the Ignace area and specific sites therein for hosting the used fuel repository requires substantive site-specific information on the geology at repository depth. The suitability of the local geology for hosting a repository is discussed in Chapter 4. This geoscience assessment addresses factors such as:

- **Safe containment and isolation of used nuclear fuel** Are the characteristics of the rock at the site appropriate to ensuring the long-term containment and isolation of used nuclear fuel from humans, the environment and surface disturbances?
- Long-term resilience to future geological processes and climate change Are the rock formations beneath the siting area adequate, such that they will not be substantially altered by natural geological disturbances and events such as earthquakes and climate change?
- **Safe construction, operation and closure of the repository** Are rock conditions at the site suitable for the safe construction, operation and closure of the repository?
- **Isolation of used fuel from future human activities** Is human intrusion at the site unlikely, for instance, through future natural resource exploration or extraction?

At present, due to the limited information on the geology available at this stage in the assessment process, it is not possible to conduct a detailed postclosure safety assessment. Therefore, the current postclosure safety assessment conclusion is the same as the assessment presented in Chapter 4, where it is judged that there are geological units that are potentially suitable for hosting the repository within the Ignace area.

However, it is possible to draw on the results from a number of postclosure safety assessments examining similar but hypothetical sites and repository designs, in order to build confidence in long-term safety.

Four major postclosure safety assessments for a deep geological repository for used CANDU fuel, located at hypothetical sites on the Canadian Shield, have been carried out over the past 20 years (AECL, 1994; Goodwin et al., 1996; Gierszewski et al., 2004; NWMO, 2012). Similar studies assessing repository concepts in crystalline rock have also been published in other countries, notably Sweden (SKB, 2011) and Finland (Posiva, 2007). Although the geologic environment and details of the repository concept vary from study to study, all studies found that management of used nuclear fuel in a deep geological repository is a safe viable option for protecting humans and the environment from the associated long-term hazards. A brief summary of the scenarios analyzed in the Canadian postclosure safety assessments is provided to illustrate this point.

The most likely scenario by which any radionuclide from a deep geological repository can reach the biosphere is through transport from a failed or defective container through the water within the rock porosity. Due to the multiple engineered barriers and the relatively impermeable nature of the Canadian Shield at suitable sites, the analyses show that most of the radioactivity would remain trapped within or near the repository and decay away. The small amounts reaching the biosphere after thousands of years lead to maximum dose rates for suitable sites that are orders of magnitude below the regulatory dose limit (i.e., 1.0 milliSievert (mSv) per year) and the Canadian background dose rate (i.e., roughly 1.8 mSv/year).

The impacts can also be assessed by comparing the calculated concentrations or flux of any radionuclides migrating from the repository to the surface with the concentrations or fluxes of naturally occurring radionuclides. These comparisons indicate that the impacts of any migrating radionuclides would be less than the impacts associated with naturally occurring radionuclides.

The potential chemical toxicity hazard posed by a deep geological repository has also been examined (NWMO, 2012). While the used fuel does not contain hazardous chemicals, it is largely uranium (a heavy metal), and it contains small amounts of other elements that can be toxic in sufficiently high concentrations. Safety assessments indicate that the natural and engineered barriers can provide effective protection against transport of potentially hazardous elements from the repository.

In practical terms, there would be no noticeable effect at the site or surrounding environment.

5.5 Climate Change Considerations

5.5.1 Near-Term Climate Change

Due to the long duration of the project, it is prudent to consider how climate change might have an influence on the repository site.

Over the course of the project lifespan from site preparation to closure (approximately a century), regional climate parameters such as temperature, precipitation and wind could be altered. These changes could lead to, for example, an increase or decrease in surface waters, extent of forestry, local agriculture, storm frequency and intensity, or the frequency of forest fires

While such changes could affect the schedule, they will have essentially no effect on the safety of the repository during the Operation Phase. As noted earlier, water is not required to maintain cooling of the used fuel, so any interruptions to the water or power supply would have essentially no effect on public safety. The range in weather conditions would be taken into account in the design of surface facilities (e.g., by ensuring that the repository shaft collars are located above areas that could be affected by flooding).

Climate change could alter habitat suitability and availability for aquatic and terrestrial biota, with a shift in the composition of plant communities towards those better adapted to warmer conditions. This shift in forest type could, in turn, affect available habitat for boreal-oriented species. Development of re-vegetation plans at closure would take into account how plant community attributes may be altered in response to climate change.

During postclosure, the depth of the repository and the applied sealing measures essentially isolate the repository from all surface effects except glaciation, which is discussed in the next section.

5.5.2 Glaciation

The Canadian Shield has been covered by ice sheets for nine major glacial cycles over the past one million years. These cycles, with a period of approximately 100,000 years, are believed to be largely related to variations in solar insolation and the location of the continents.

The continents will not change position significantly over the next million years, and the variation in solar insolation is predictable based on known earth orbital dynamics. Studies indicate that over the next 100,000 years or so, the amplitude of insolation variations will be smaller than during the last glacial cycle (Berger and Loutre, 2002). It is also clear that the composition of greenhouse gases is presently significantly larger than usual. Such conditions could suppress the initiation of a glacial cycle for 50,000 years or longer. Beyond this time, a larger reduction in solar insolation is anticipated, and therefore a stronger trigger to initiate a new glacial cycle will occur.

While the timing of the onset of the next cycle cannot be determined, the first ice sheet advance over the repository site is not anticipated to occur within the next 60,000 years, with even longer delays (up to 500,000 years) proposed in some studies (Berger and Loutre, 2002; Archer and Ganopolski, 2005). This implies that a significant time period is available for radioactivity levels in the used fuel to decay prior to glacial onset.

The geology of the Ignace area is typical of many areas of the Canadian Shield. A review of the findings of previous field studies involving fracture characterization found that fractures below a depth of several hundred metres in a number of plutons in the Canadian Shield are ancient features. Subsequent stresses, such as those caused by glaciation, generally have been relieved by reactivation along the existing zones of weakness rather than by formation of large new fracture zones. The repository would be located to avoid or minimize contact with fracture zones.

Glacial/interglacial cycling will affect hydrogeological conditions in the overburden and shallow bedrock groundwater zones. Future ice sheets will cause significant changes in the surficial physical environment and the shallow groundwater zone in relation to the formation of permafrost, altered hydraulic pressures and flow rates, and penetration of glacial recharge waters. In low porosity, low permeability systems, geochemical and isotopic data suggest that only the upper, actively circulating groundwater system was affected by past glaciations, with deeper, denser, high-salinity waters largely unaffected.

The effects of glaciation on a deep repository have been assessed in the Glaciation Scenario study for a hypothetical site on the Canadian Shield (Garisto et al., 2010). The study shows that the net impact would not be significantly different from that associated with the assumption of a constant climate and the consequences would be well below regulatory limits.

Site-specific studies are necessary to understand potential effects over the long term that could occur because of the presence of the closed used fuel repository. Subject to these studies, it is assumed that the repository can be placed sufficiently deep that it would not be affected by glaciation.

5.6 Environment and Safety Findings

Based on the available environmental information and the anticipated project activities, no environmental conditions have been identified that would preclude siting the repository somewhere within the Ignace area. The assessment has identified some specific areas that would be excluded as they contain parks and protected areas. Subsequent to the identification of more specific potential siting areas, a more definitive environmental evaluation could result in the exclusion of additional areas based on such things as, for example, the presence of migration routes, the proximity to important habitats and cultural sensitivity. Discussions with interested communities, surrounding communities, and Aboriginal peoples, as well as field studies, would be needed to fully characterize the environmental conditions in these potential siting areas.

The findings also indicate that the Site Selection, Construction, Operation, Decommissioning and Closure, and Monitoring Phases will result in effects to the environment. Because many of these effects would be similar to other large industrial or mining projects, it is anticipated that the long-term interactions or potential environmental consequences can be managed or mitigated through a combination of in-design features, operating procedures, and implementation of a sound environmental management plan. These mitigating measures would be defined in later phases of the project as more information becomes available.

At present, due to the limited information on the geology at depth available at this stage in the assessment process, it is not possible to conduct a site-specific postclosure safety assessment. The current postclosure safety conclusion is therefore the same as the assessment in the geoscientific suitability chapter (Chapter 4), where it is judged that there are geological units that are potentially suitable for hosting the repository. Site-specific safety assessments would be created at later phases of the project when more information on the local geology becomes available.

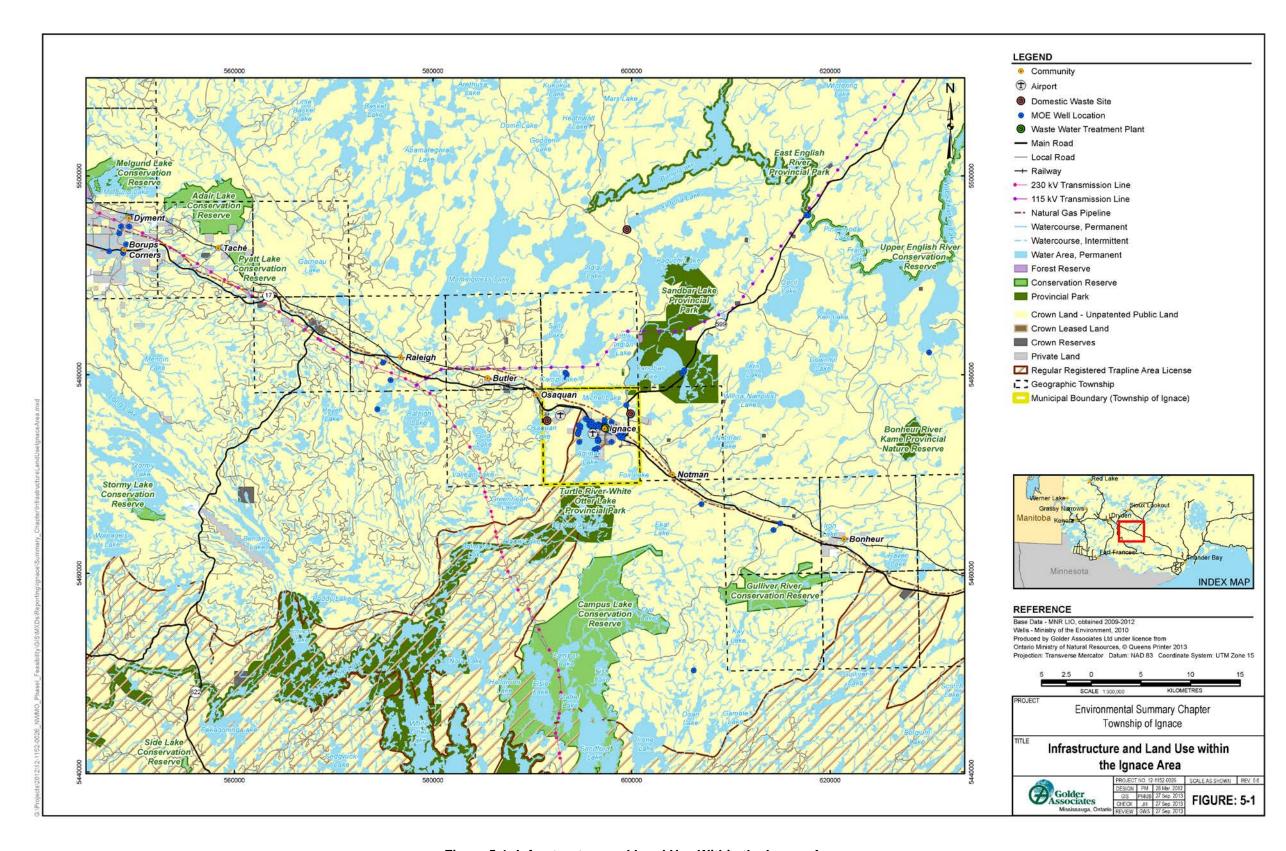


Figure 5-1: Infrastructure and Land Use Within the Ignace Area

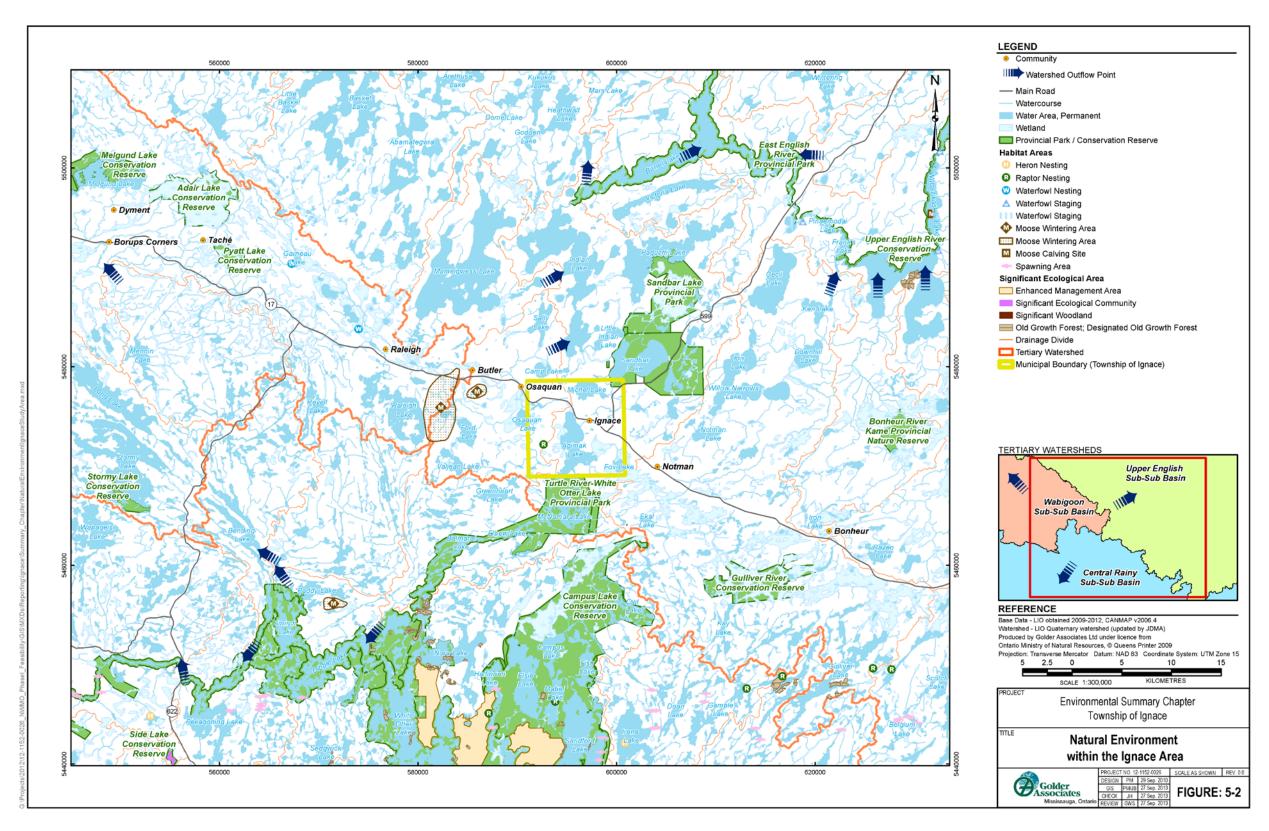


Figure 5-2: Natural Environment Within the Ignace Area

6. PRELIMINARY ASSESSMENT OF TRANSPORTATION

6.1 Transportation Assessment Approach

Canada's used nuclear fuel is currently located at seven interim storage sites located in four provinces. The ability to transport used nuclear fuel using existing or developing transportation systems is an integral element of a long-term management plan.

For more than 40 years, Canadian and international experience has demonstrated that used nuclear fuel can be transported safely and securely. The NWMO is committed to maintaining this high standard of safety and will meet or exceed regulatory safety requirements. The NWMO is employing the Adaptive Phased Management (APM) project management approach in planning and operating its transportation program. In support of this approach, the NWMO is monitoring and incorporating lessons learned from successful used fuel and radioactive material transportation programs in Canada and other countries.

The approach taken in preparing this chapter serves two functions. First, it describes the comprehensive transportation safety regulation and oversight processes that the NWMO will meet and how the NWMO plans to meet them. Second, it presents results of a desktop analysis that was prepared based on publicly available transportation information, supplemented by information provided by the community and observations during staff visits to selected communities. As part of Step 3 of the Siting Process, a feasibility analysis was prepared and focused on the following question: "Can a transportation route be identified or developed for the safe and secure transportation of used nuclear fuel to the site from the locations at which it is stored?" The findings of the transportation assessment on the feasibility of locating the APM Project in the Ignace area are presented at the end of the chapter.

In reviewing the available and/or developing transportation infrastructure, there is no intent to select a preferred mode of transportation or a preferred route, or to commit to specific operational details related to a future transportation system. These activities will be addressed through a future dialogue with federal, provincial, and local authorities, and communities along potential transportation routes as a large group with a shared interest.

6.2 Regulatory Framework

The safe and secure transportation of used nuclear fuel is regulated through a comprehensive, multi-agency framework of regulations, oversight and inspections. The process builds on the legal and traditional roles of federal, provincial and local agencies.

The responsibility for regulating the safe transportation of used nuclear fuel in Canada is jointly shared by the Canadian Nuclear Safety Commission (CNSC) and Transport Canada. The *Nuclear Safety and Control Act*, 1997, the *Packaging and Transport of Nuclear Substances Regulations* and the *Nuclear Security Regulations* authorize the CNSC to regulate all persons who handle, offer for transport, transport or receive nuclear substances. The *Transportation of Dangerous Goods Act*, 1992, and Transport Canada's *Transportation of Dangerous Goods Regulations* regulate the safe commercial transport of listed hazardous goods, including used nuclear fuel.

The CNSC and Transport Canada regulations follow the International Atomic Energy Agency's (IAEA) Safety Standards Series regulations (Safety Requirements No. TS-R-1) (IAEA, 2000).

The CNSC and Transport Canada regulations cover the certification of the package design, the licence to transport, security planning, training requirements for the shipper and transporter, emergency response planning and communication procedures. These requirements are in addition to the normal commercial vehicle and rail operating and safety regulations and are similar to those used internationally. Packages designed for the transport of used nuclear fuel in Canada must be certified and licensed by the CNSC.

The provinces are responsible for developing, maintaining and operating the road infrastructure, for conducting safety inspections of the commercial vehicles and their drivers, and for law enforcement. Local governments provide traffic law enforcement and emergency response resources in the event of a transportation incident. The interaction and co-operation between these agencies provide for a comprehensive regulatory and oversight process, ensuring the safe and secure transportation of used nuclear fuel.

6.2.1 Canadian Nuclear Safety Commission

The *Nuclear Safety and Control Act*, 1997, established the CNSC as the responsible agency for regulating possession of radioactive materials; for the design, testing, and certification of transport packages; and for regulating the safe and secure transport of nuclear substances in Canada. The CNSC works closely with Transport Canada in creating safety regulations, reviewing transportation operations, transport security and emergency response plans, training of the persons involved in transporting radioactive substances, and the oversight of radioactive material shippers.

The CNSC's *Packaging and Transport of Nuclear Substances Regulations* and *Nuclear Security Regulations* set out a comprehensive framework for the transportation of radioactive material, including the package design requirements, operational controls during transport, security from threats, loading and unloading, and inspection and maintenance requirements for the package. The regulations also require quality control at every step of the transport process.

The CNSC establishes the criteria and certifies the design of all Type B transport packages (the type required to transport used fuel), including those to be used by the NWMO. The CNSC requires that a Type B package pass strict testing which simulates transportation accident conditions, such as the package being in a collision, being hit by sharp objects, being engulfed in a petroleum fuel fire and being submerged in 200 metres of water. During these tests, the package must be able to meet the public protection requirements for the radioactive material while in transport.

6.2.2 Transport Canada

The *Transportation of Dangerous Goods Act*, 1992, and the *Transportation of Dangerous Goods Regulations* regulate the transportation of all dangerous goods within Canada, including the classification, packaging, labelling, documentation, safe handling, emergency response planning, training, and conveyance of such goods. In order to perform this function, Transport Canada has classified all dangerous goods into one of nine classes. Used nuclear fuel is designated as Class 7, "Radioactive Material."

The Transport Canada regulations prescribe the labels and safety marks that must be placed on any package and vehicle while transporting dangerous goods. These labels and placards provide valuable information to emergency responders when they respond to an accident and assist them in determining what safety precautions are needed as they carry out their life-saving and firefighting duties. Transport Canada requires that all persons handling, transporting, and/or

offering to transport dangerous goods must be trained in the safe handling of the materials as applicable to their assigned duties.

Transport Canada and provinces have a shared responsibility for the safety of trucks and their operators. For highway vehicles, this includes the licensing of vehicles, vehicle safety inspections, and the qualification and hours of service requirements for operators. For rail, Transport Canada inspects the operating companies for compliance with vehicle, operations, signals, track, motor, and crew safety regulations. The provinces, through an Administrative Agreement process, have taken the lead for enforcing compliance with Transport Canada's safety requirements.

6.2.3 Provincial and Local Safety Responsibilities

The provinces have the legal authority for regulating all highway transportation functions, and through the Administrative Agreement with Transport Canada, they can enforce safety regulations for Class 7 shipments. Along with Transport Canada, the provinces enforce vehicle and driver safety through both scheduled and random inspections.

Provinces also develop, maintain and operate the provincial highway systems over which the NWMO shipments will travel. Some of these systems have operating limitations caused by weather, soils, highway geometry, tunnels, and bridges. As the provinces adopt their transportation improvement plans, some of these limitations may be addressed, thereby improving the system safety.

Local governments, through their first responders, provide the initial resources when responding to emergency and law enforcement incidents. They are also enabled to enforce local and provincial regulations governing safety and commercial vehicle operation. Local communities are responsible for developing, operating and maintaining local streets and roadways.

6.3 Transportation Safety

The NWMO will be the responsible party for shipping Canada's used nuclear fuel to a repository. The NWMO is planning on using the Used Fuel Transportation Package (UFTP) for the transport of used fuel. In July 2013, the CNSC re-certified the UFTP as meeting their current regulations (CNSC, 2013).

6.3.1 Used CANDU Nuclear Fuel

CANDU nuclear fuel is a solid uranium dioxide ceramic pellet and is used to produce electricity for Canadians. The pellets are placed into a corrosion-resistant metal tube of a zirconium alloy. Typically, 37 of these tubes are held together in a cylindrical array called a fuel bundle. After the fuel bundle expends its heat producing energy, it is removed from the reactor and placed in a pool of water similar to a swimming pool to cool. Additional information on used nuclear fuel is provided in Section 3.2.

The radioactivity of used fuel drops quickly following removal from the reactor. After being out of the reactor for seven to 10 years, the radioactivity has decayed by 99 per cent, and the fuel bundles are placed into interim dry storage containers. The fuel is held in these containers until readied for transport to a repository. Based on the current Preliminary Waste Acceptance Criteria, the used fuel accepted for transport to the repository facility will have been out of the reactor for 10 years or more.

6.3.2 Used Fuel Transportation Package

The NWMO will be transporting the used fuel bundles to the APM repository facility in the Used Fuel Transportation Package (UFTP), which will be certified by the CNSC using the current regulations at the time of shipment.

To be certified, the UFTP must pass a series of performance tests as specified in the CNSC regulations, thereby demonstrating its ability to withstand severe impacts, fire and immersion in deep water¹. These tests are designed to ensure that the radioactive material is not released during a transportation accident and that radiation levels outside the package are well below the regulatory dose limits.

The UFTP is a cube about 2 metres in size (see Figure 6-1). When filled, the UFTP will carry approximately 5 tonnes of used CANDU fuel. The total package weight, when filled, is about 35 tonnes. As shown in Figure 6-1, the UFTP can hold a total of 192 bundles of used CANDU fuel in two storage racks, which are called modules. The UFTP body is manufactured from a single piece of stainless steel with walls approximately 27 centimetres thick.

The seal between the cask lid and body is provided by a double gasket, and the lid is attached with 32 bolts. Seal integrity is tested prior to and after each shipment.

84

¹ For more information on package performance tests, see http://nuclearsafety.gc.ca/eng/licenseesapplicants/packagingtransport/certification-process-for-transport-packages.cfm.

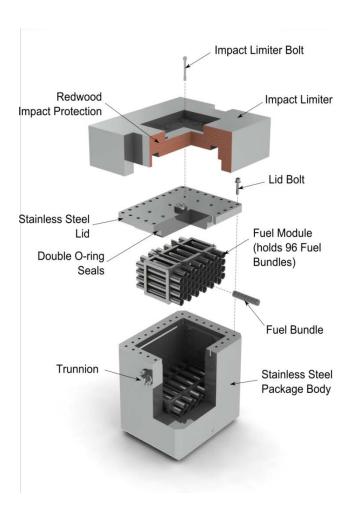


Figure 6-1: Used Fuel Transportation Package

6.3.3 Commercial Vehicle Safety

Commercial vehicle and driver safety are important to the NWMO. All commercial vehicles carrying dangerous goods are subject to Transport Canada safety requirements and inspection. NWMO vehicles will be inspected for safety defects at the points of origin and destination. They are also subject to scheduled and random safety inspections by Transport Canada and the provinces as they travel the roadways. This is standard practice within the Canadian transport industry and for radioactive material shipments internationally.

6.3.4 Radiological Safety

Packages used to transport used fuel are designed in accordance with the requirements prescribed by the CNSC's *Packaging and Transport of Nuclear Substances Regulations*. The CNSC regulations are based on standards set by the IAEA and tested through use and practice. The objective of the regulations is to ensure that the radiation levels from the package will allow safe handling and transport, and in the event of an accident, the package will prevent a radiological release that exceeds applicable regulatory criteria.

The packages are designed to shield radiation such that levels on the outside of the package are below regulatory limits. Through procedures minimizing the handling of the package, the total radiation dose to the handling and transport personnel can be kept at a low level. Experience from existing shipments both within Canada and internationally demonstrates that this goal can be readily achieved.

6.3.5 Radiological Dose

Radiation is found in many forms. People are exposed to natural background radiation every day from the ground, building materials, air, food, outer space (cosmic rays), and even from elements occurring naturally in the body. The CNSC *Radiation Protection Regulations* have set an annual radiation dose limit of 1 milliSievert (mSv) per year for members of the public to limit exposure from nuclear-related activities. The radiation dose is about half of the average background radiation dose received by Canadians (1.8 mSv/year). For comparison, the typical dose received from one dental X-ray is approximately 0.01 mSv.

Radiological doses to the public from used fuel transport have been calculated for members of the public. Three scenarios were identified to estimate radiological doses to the public:
1) residents along the transport route; 2) persons sharing the transport route; and 3) persons sharing the refueling and rest stops. The highway mode was conservatively chosen as the example since the shipments will be sharing the roadway and refueling stops with the public, and there will be a larger number of shipments using this mode.

Table 6-1 shows the annual maximum individual dose to the public for each of the three scenarios (Batters et al., 2012). In all cases, the maximum individual dose to the public under routine transport and accident conditions is well below the regulatory public dose limit of 1.0 mSv per year.

Table 6-1: Maximum Public Individual Dose Due to Used Fuel Transporte	d b	by	y R	oac	ı
---	-----	----	-----	-----	---

Annual Dose	Distance to Package	Frequency (Per Year)	Dose (mSv/year)	Assumptions/Comments
During Transport				
Resident Along Transport Route	30 m	620 shipments	0.000 013	Person living 30 m from route exposed to all 620 shipments (including 1 unplanned stop).
Public in Vehicle Sharing Route	10 m	2 shipments	0.000 22	Person in vehicle 10 m from transport package for 1 hour twice per year.
During ½-Hour Rest Stop				
Public in Vicinity at Rest Stop	15 m	31 shipments	0.000 12	Trucks alternate between 10 rest stops. Person present at given stop 5 per cent of time (i.e., 5 per cent of shipments).

The NWMO is committed to protecting its workers, drivers, and the public, and will apply the "As Low As Reasonably Achievable (ALARA) principle" in the design of the transportation system and during operations. This includes the proper use of shielding and dosimetry combined with the application of radiation control techniques and operating procedures. As part of the NWMO's transportation planning process, additional dose studies will be conducted for workers (i.e., drivers, inspectors, emergency responders).

6.4 Used Fuel Quantities and Transport Frequency

The baseline used fuel inventory being used for the APM feasibility studies is 4.6 million fuel bundles (Garamszeghy, 2012). The distribution of the fuel bundles is provided in Table 6-2. Using the UFTP package, the NWMO Transport Program anticipates it will require about 24,000 truck trips over 38 years to move the inventory to the repository site.

The APM facility is designed to process approximately 120,000 used fuel bundles per year, which equates to receipt of approximately 620 UFTPs per year. However, the total number of shipments will depend on the chosen transport mode. For instance, a tractor-trailer can transport one 35-tonne UFTP at a time; whereas, rail shipments may contain multiple UFTPs in a single train.

Owner	Number of Used Fuel Bundles
Ontario Power Generation	4,026,000
Atomic Energy of Canada Limited	32,600
Hydro-Québec	268,000
New Brunswick Power	260,000
TOTAL (rounded)	4,600,000

Table 6-2: Estimated Used Fuel Quantities by Owner

6.5 Used Fuel Transportation Experience

Used nuclear fuel has been transported routinely in Canada since the 1960s, with over 500 used nuclear fuel shipments having been made to date (Stahmer, 2009). Since the closing of AECL's reactor at Rolphton, Ontario, the number of used fuel shipments has averaged between three and five shipments per year.

Used fuel shipments are common in other countries such as the United Kingdom, France, Germany, Sweden and the United States. Over the past 40 years, worldwide there have been more than 23,000 shipments of used fuel. Great Britain and France average 550 shipments per year, mainly by rail. In the United States, used fuel shipments take place mainly by road and total approximately 3,000 shipments to date. In Sweden, approximately 40 trips by water are made between the reactor sites and the central storage facility each year.

There have been no serious injuries, fatalities or environmental consequences attributable to the radioactive nature of the used nuclear fuel being transported since the establishment of the IAEA Transport Regulations over 50 years ago.

6.6 Transportation Operations

6.6.1 Responsibility

The NWMO will have overall responsibility for transportation of used nuclear fuel to the repository. This includes planning, licensing, training, safe operation, security, and tracking of all shipments. The NWMO will work with the CNSC, Transport Canada, the provinces and local agencies to ensure workers and first responders are adequately trained prior to commencing shipments. The NWMO will ensure that all transportation equipment, packages and transportation activities (whether for road and rail shipments) meet regulatory requirements.

The NWMO transportation process is planned to begin with loading the used fuel into the UFTP by the fuel owner. The NWMO will certify that the packages are loaded in accordance with CNSC and Transport Canada regulations. Upon dispatch, the vehicle and drivers will be subject to a safety inspection. The vehicle, UFTP and driver would also be inspected at the repository.

The driver of the vehicle will be responsible for cask safety during transport. The driver will ensure that all documentation, labelling and safety requirements have been met prior to departure and continue to be met en route. An escort travelling with the vehicle will be responsible for the physical security of the package and vehicle, communications, tracking, and monitoring of the locks and seals.

First response to radiological emergencies will be provided by trained first responders in accordance with the command and control process described in the Emergency Management Framework for Canada, local and provincial plans, and existing mutual aid agreements. The NWMO will provide an emergency response plan to the CNSC, Transport Canada and the provinces. The NWMO will co-ordinate its planning with the provinces and first responders along the designated routes to provide used fuel specific training and conduct exercises. It is anticipated that the existing agreements between nuclear facilities in Ontario, Manitoba, Quebec and New Brunswick will be expanded to accommodate the requirements of NWMO shipments.

6.6.2 Communications

A NWMO central command centre will provide a single point of contact for all transportation-related communications. This allows quick access to shipment information and tracking, and would serve as a single point of contact for incident commanders, the CNSC, and Transport Canada. Communications during a trip would be in accordance with a Transportation Security Plan, which will be approved by the CNSC.

The function of the transport command centre is expected to be roughly the same for all shipments, independent of mode. The centre will be responsible for tracking all shipments and normal vehicle communications, and in the event of a transport incident, it will be the primary contact for incident commanders. The transport command centre will notify local emergency response agencies for assistance, such as the local police, fire, and the emergency response teams. There will also be a return-to-normal operations and recovery plan to address those activities needed to return the shipment to normal operations and complete the trip to the repository.

6.6.3 Security

Security is focused on preventing diversion, physical damage or sabotage of the UFTP. Security will be multi-layered, consisting of a combination of: intelligence gathering; engineered, deterrent and response measures to protect the UFTP; the use of information safeguards to protect shipment information; and multi-agency response agreements.

Security provisions during transportation will ensure that the used nuclear fuel will receive adequate physical protection against threats and will be in accordance with the requirements of the CNSC's *Nuclear Security Regulations* pursuant to the *Nuclear Safety and Control Act*. The CNSC Regulatory Guide G-208 "Transportation Security Plans for Category I, II or III Nuclear Material" (CNSC, 2003) will be used for guidance to establish and implement Transportation Security Plans.

6.6.4 Emergency Response Planning

Emergency response resources include local law enforcement, firefighting, first responders, medical triage, and leaders of affected communities. The NWMO will work with the CNSC, Transport Canada, the provinces and local responders to encourage co-operative emergency response planning, and to identify and address training and exercise needs.

The NWMO will work with the CNSC and local response agencies to co-ordinate planning and preparedness activities based on the CNSC's *HazMat Team Emergency Response Manual for Class 7 Transport Emergencies (INFO-0764, Rev. 2)* (CNSC, 2009) and Transport Canada's *Emergency Response Guidebook* (Transport Canada, 2012). Additionally, the NWMO will incorporate the current *Emergency Management Framework* (Public Safety Canada, 2011) guidance agreed to by Public Safety Canada and the provinces and local response agencies.

6.7 Transportation Logistics to Ignace

Figure 6-2 presents a generalized description of the highway and railroad transport processes for used nuclear fuel from interim storage sites to an APM repository site. An APM repository site located near Ignace would be accessible by truck via existing roadways and a service road to the receiving facilities.

If rail is a preferred mode, rail service could be extended from the existing switch yard in Ignace to a service spur leading to the receiving facility at the repository (see Figure 6-3).

Ignace straddles Highway 17 of the Trans-Canada Highway (Main Street) and is located on the cross-continental railroad operated by the Canadian Pacific Railway (CPR). Both systems are maintained to the highest standards and are important to the interprovincial movement of goods and services.

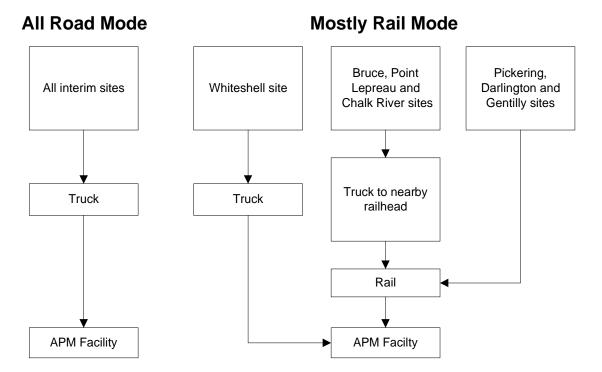


Figure 6-2: Example Transport Processes for Used Nuclear Fuel




Figure 6-3: Highway 17, Trans-Canada Highway and CPR Switch Yard in Ignace

6.7.1 Existing Transport Infrastructure

Travel distances from the interim storage sites to a repository site near Ignace, Ontario, are summarized by mode of transportation in Table 6-3.

Table 6-3: Transport Summary From Interim Storage Sites to Ignace, Ontario

Transport Scenario	Transport Mode	Number of Shipments	Return Distance (Kilometres)
All Road	Road	24,000	84,130,000
Mostly Rail	Road	11,700	1,790,000
Mostry Raii	Rail	2,400	8,387,000

6.7.2 Road Transport From Interim Storage to a Repository

The shortest transport routes and associated distances for road transport are provided in Table 6-4. In general terms, the road system begins at the interim storage site and uses local roads to access the national highway system. The national highway system includes Highway 17 of the Trans-Canada Highway, which passes through Ignace, Ontario. As planned, an existing local access road would be used or a new road constructed to provide access from Highway 17 to the repository site.

In Step 3 of the APM Siting Process, the following transportation question is to be answered:

"Can a transportation route be identified or developed for the safe and secure transportation of used nuclear fuel to the site from the locations at which it is stored?"

To address this question, the following road transportation characteristics were considered:

- 1. Is there a continuous public road system connecting the interim storage facilities to the community capable of supporting an average of two heavy trucks per day for the duration of a 38-year transportation campaign?
 - a. Are there design, operating or structural deficiencies which would limit the use of a segment of the roadway system by heavy trucks (i.e., weight limits for bridges, narrow lanes, etc.)? If so, is there a transportation improvement program in place to address those deficiencies?
 - b. Are there two or more serviceable routes providing access from the interim storage facilities to the community? (Required by the *Nuclear Safety and Control Act.*) If not, is one planned?
 - c. Are there travel limitations regarding the use of the roadway by heavy trucks due to reoccurring weather or seasonal conditions?
- 2. Are there emergency response resources for those roadways providing access from the Canadian national roadways to the community, and what are their capacities?

Table 6-4: All Road Transport From Interim Storage Sites to Ignace, Ontario

Interim Storage Site	Distance Site to Repository (Kilometres)	Number of Shipments	Return Distance (Kilometres)
1 – Whiteshell	420	2	1,700
2 – Bruce	1,680	10,220	34,340,000
3 – Pickering	1,650	4,150	13,700,000
4 - Darlington	1,650	6,720	22,180,000
5 - Chalk River	1,500	30	90,000
6 - Gentilly	1,950	1,500	5,850,000
7 - Point Lepreau	2,750	1,450	7,975,000
Totals (rounded)		24,000	84,130,000

In this assessment, transportation distances are determined by the shortest routes between the interim storage sites and the repository. Preferred routes will be determined by the NWMO in co-operation with local communities and those communities located along the transportation corridor.

Truck access from the interim storage sites to Ignace, Ontario, can be accomplished entirely by existing roadways. Based on the Ontario Ministry of Transportation records, there are no significant impediments to travel between the interim storage sites and Ignace area. The average daily travel (vehicle) count for the Ignace segment of Highway 17 is 1,900 vehicles per day (MTO, 2009). Two trucks a day more to the existing traffic count would be a small addition (0.1 per cent).

The Ontario Ministry of Northern Development and Mines Northern Highways Program (MNDM, 2012) includes the twinning of Highway 17 along selected segments between Thunder Bay and the Manitoba border. The program also includes resurfacing projects in the Ignace area, and the replacement and rehabilitation of bridges, including a bridge over the Gulliver River, east of Ignace.

The local road system within Ignace supports the current residential uses and in general is not built to support large trucks on a routine basis. Therefore, local road upgrades and/or an access road would be required to service a potential repository site.

Ignace is accessible via an alternative route, although it involves additional mileage. The alternative route is Highway 11, west to Route 502, north on Route 502 to Dryden, and then east on Highway 17, entering Ignace from the west.

Emergency response resources are provided by the Ignace Fire Department, the Ignace Ambulance Service and the Ontario Provincial Police. The Mary Berglund Community Health Centre provides clinic-level health-care services. A Regional Health Centre with a trauma unit is located in Dryden, about 110 kilometres west on Highway 17.

6.7.3 Railroad Transport From Interim Storage to a Repository

In answering the question, "Can a transportation route be identified or developed for the safe and secure transportation of used nuclear fuel to the site from the locations at which it is stored?", the following rail transportation characteristics were considered:

Is there a continuous rail system connecting the interim storage facilities to the community capable of supporting an average of one 24- to 28-car train per week for the duration of a long-term shipping campaign?

- 1. Are there design, operating or structural deficiencies which would limit the use of a segment of the railway system by heavy trains (i.e., weight limits for bridges, track condition, sharp curves, steep grades, etc.)? If so, is there a plan in place to address these deficiencies?
- 2. Are there two or more serviceable routes providing access from the interim storage facilities to the community? (Required by the CNSC for security reasons.) If not, is one planned?
- 3. Is there an operating intermodal facility near the interim sites or the community? If not, could one be developed?
- 4. Are there travel limitations regarding the use of the railway consisting of heavy cars due to reoccurring weather or seasonal conditions?

Canadian Pacific Railway (CPR) operates a Class 1 double track (highest level of service) from Thunder Bay through Ignace to Winnipeg, Manitoba. The shortest transport routes and associated distances for mostly rail mode transport are provided in Table 6-5.

A double-ended switch yard located north of Main Street has seven classification tracks, a turnaround track and a through-traffic bypass. The yard also serves as a maintenance staging area for the Ignace Subdivision of the CPR.

Rail service between the interim storage sites, via an intermodal transfer near the storage sites, and Ignace is also feasible. The switch yard in Ignace offers an opportunity to construct either an intermodal transfer facility or to construct a switch for a local line providing service directly to the repository site.

Table 6-5: Mostly Rail Transport From Interim Storage Sites to Ignace, Ontario

Interim Storage Site	Distance Site to Repository (Kilometres)	Number of Shipments	Return Distance (Kilometres)
1 – Whiteshell	420 ^a	2	1,700
2 Dw	80 ^b	10,220	1,635,000
2 – Bruce	1,720	1,020	3,509,000
3 – Pickering	1,530	420	1,285,000
4 - Darlington	1,560	670	2,090,000
Challe Diver	120°	30	7,200
5 – Chalk River	1,310	3	7,900
6 – Gentilly	2,160	150	648,000
7 Deintleman	50 ^d	1,450	145,000
7 – Point Lepreau	2,820	150	846,000
Totale (reunded)	Road	11,700	1,790,000
Totals (rounded)	Rail	2,400	8,387,000

Notes:

The NWMO's rail transportation requirement would be equivalent to one train per week with 10 to 12 UFTPs (an estimated total car count of between 24 and 28 cars (with buffer cars), 2 power units and a security car). Canadian railroads have endorsed the Association of American Railroads' OT-55 Recommended Railroad Operating Practices for Transportation of Hazardous Materials (AAR, 2013; AAR, 2009); therefore, the used fuel trains could be operated as key trains, with an 80 kilometres per hour speed limit and special operating procedures.

To address the need for alternative routing, the Canadian National Railroad operates a trans-Canada rail line north of Ignace. Trains could use the northern route and transfer the transportation packages to trucks at Red Lake or Sioux Lookout for the trip to a repository. This option does add mileage to the routing.

6.7.4 Weather

There are no vehicle weight restrictions on Highway 17 during the spring thaw months. Similarly, no weather or seasonal restrictions were identified for rail transport to Ignace, Ontario.

^a Road mode from Whiteshell to repository site near Ignace

^b Road mode from Bruce to railhead near Goderich

^c Road mode from Chalk River to railhead near Mattawa ^d Road mode from Point Lepreau to railhead near Saint John

Bold text indicates road mode transportation; rail mode transportation is shown in plain text.

6.7.5 Carbon Footprint

Carbon footprint is a representation of the impact transportation has on the environment. Greenhouse gas emissions produced by the transport of used fuel from the interim storage facilities to the repository site have been calculated for both the all road and mostly rail transport scenarios.

All road transport of 4.6 million fuel bundles from the interim storage sites to an APM facility near Ignace, Ontario, would produce approximately 2,630 tonnes of equivalent carbon dioxide emissions per year. Over the 38-year operating period of the APM facility, the all road transport of used fuel would produce approximately 101,000 tonnes of equivalent carbon dioxide emissions.

Transport by mostly rail mode would produce approximately 1,350 tonnes of equivalent carbon dioxide emissions per year.

In comparison, an average car produces approximately 5.1 tonnes of equivalent carbon dioxide emissions per year. Emissions from intermodal handling activities are assumed to contribute about 2 per cent of total emissions.

6.7.6 Conventional Accidents

It is important when discussing safe transportation to make a distinction between radiological incidents and traffic accidents. Incidents are controlled through the design of the transportation package and execution of operating procedures. Based on international experience, the design of the container, coupled with rigorous operating procedures, is sufficient to prevent any incident from occurring. Conventional traffic accidents are random and unexpected. Therefore, they are considered as part of the planning process and quantified using statistical analyses based on the distance travelled.

In 2009, the Ontario Ministry of Transportation reported a traffic accident rate of 1.7 collisions per 1 million kilometres travelled for Ontario (MTO, 2009), one of the lowest rates in North America.

Accident frequency is proportional to the distance travelled. Using a return distance of 84.1 million kilometres, about 143 road collisions have been estimated over the 38-year operating period of the APM facility.

6.7.7 Transportation Costs to Ignace

This section considers the used nuclear fuel transportation logistics from the existing interim storage sites to a hypothetical APM repository site located near Ignace, Ontario, to estimate transportation costs. Existing surface mode transport infrastructure and transport distances from the interim used fuel storage sites to Ignace by road mode for a reference case used fuel inventory of 4.6 million bundles are examined.

A summary of the transport costs (based on the APM repository design and cost estimate prepared for financial planning purposes) from the interim used fuel storage sites to a hypothetical APM repository site located near Ignace, Ontario, for road and rail mode of transport is provided in Table 6-6. The cost of transporting used nuclear fuel from the seven interim storage sites to Ignace is projected at \$1.26 billion over the 38-year campaign (in

constant 2010 \$). The variance is \$173 million over the base case estimate, or 16 per cent higher.

Table 6-6: Used Fuel Transportation Program Costs – 4.6 Million Bundles

Total Cost	Transportation to Ignace	Variance to Reference Cas				
Package Loading and Transportation	\$1,260,000,000	\$173,000,000	16.0%			
Cost Breakdown						
Route and System Development	\$19,000,000	\$0	0%			
Safety Assessment	\$5,290,000	\$0	0%			
Capital Equipment and Facilities	\$376,000,000	\$49,600,000	15%			
Operations	\$669,000,000	\$115,000,000	21%			
Environmental Management	\$8,400,000	\$0	0%			
Decommissioning	\$50,500,000	\$7,820,000	18%			
Program Management	\$127,000,000	\$0	0%			
Note: ^a All costs are rounded to three significa	nt digits					

6.8 **Transportation Findings**

This transportation assessment includes two major components: a description of regulatory oversight, including how the requirements are being met by the NWMO transportation program; and a desktop analysis of transportation logistics assuming available transport infrastructure. If the APM Project were to be located in the Ignace area, the repository would be accessible by truck and railroad using existing roadways and railways. It is assumed that the necessary connecting road, railway and intermodal infrastructure would be constructed, thereby providing access from existing storage sites to the repository. Improvements to the transportation and intermodal infrastructure would be reviewed in detail in Phase 2 studies, should the community continue in the site selection process.

Ignace is located on Canadian Highway 17 between Thunder Bay, ON, and Winnipeg, MB. Highway 17 is one of Canada's two east-west intercontinental highways and is maintained to the highest level of serviceability. The Ontario Ministry of Transportation's current highway investment program includes twinning the lanes, upgrading bridge structures and pavement preservation for the Ignace region. Given this commitment to maintenance and construction, Highway 17 would support repository construction, operations and closure. The average vehicle travel for the Ignace segment of Highway 17 is 1,900 vehicles daily.

If ancillary businesses and services locate near the repository (package manufacturing, testing labs, vehicle maintenance, etc.), the delivery of materials and shipment of finished goods would have high-speed access to the rest of Canada. The highway would also facilitate the safe and efficient commuting for workers from around the region, including Dryden and Thunder Bay.

Ignace is also located on the Canadian Pacific Railway's trans-Canada route, which provides Class 1 double-track access to the community. CPR's current investment and maintenance commitment for this section of track would support the highest level of access and service. The Ignace switching yard is underutilized at this time and has the potential capacity for locating an intermodal transfer facility or a local switch serving the repository site. Minimal additional investment would be required to provide the infrastructure required by the NWMO.

The transport of used fuel is a highly regulated activity. The NWMO's transportation program is being developed to meet all aspects of the regulations, including packaging, radiological security, emergency response and conventional vehicle safety requirements.

Beyond Safety – Potential to Foster Community Well-Being With the Implementation of the Project Now and in the Future

As discussed in the previous chapters, any site that is selected to host the Adaptive Phased Management (APM) Project must be demonstrated to be able to safely contain and isolate used nuclear fuel, protecting humans and the environment over the very long term. The preferred site will need to address scientific and technical siting factors that acknowledge precaution and ensure protection for present and future generations. The previous chapters have explored, in a preliminary way, the potential to meet the safety-related requirements of the project. These requirements are fundamental, and no siting decision will be made that compromises safety.

Once confidence is established that safety requirements can be met, the potential for the project to help foster the well-being, or quality of life, of the local community and area in which it is implemented becomes an important consideration. At this stage of study, Preliminary Assessments in this area are designed to explore the potential for the project to align with the vision and objectives of the community, and potential to help the community to advance to the future it has set out for itself. It is understood that this project may not align with the vision and objectives of all communities. For this reason, Preliminary Assessment in this area is an important input to the siting decision. The ability of the community to benefit from the project, and the resources that would be required from the NWMO to support the community in achieving this benefit, would be a consideration in the selection of a site after all safety considerations have been satisfied. The project will only be implemented in an area in which well-being will be fostered.

The project offers significant employment and income to a community and surrounding area, including the opportunity for the creation of transferable skills and capacities. However, with a project of this size and nature, there is the potential to contribute to social and economic pressures that must be carefully managed to ensure the long-term health and sustainability of the community and area. Surrounding communities and Aboriginal peoples in the area will need to be involved in decision-making. The project can only be implemented with the involvement of the interested community, surrounding communities and Aboriginal peoples working together in partnership to implement the project.

Preliminary Assessments at this phase of work focus on the potential to foster well-being through the project in the community that has expressed interest and entered the site selection process. Should the community be selected to proceed to more detailed studies, the next phase of work will begin to explore the potential for the project to also align with the vision and objectives of surrounding communities and of the Aboriginal peoples in the area, as well as their interest in implementing the project together.

The NWMO will continue to look to Aboriginal peoples as practitioners of Traditional Knowledge to help, to the extent they wish, to guide the decisions involved in site selection, and ensure that the factors and approaches used to assess the potential to contribute to the well-being of the community, surrounding area and Aboriginal peoples appropriately interweave Traditional Knowledge throughout the process.

Learning to date from preliminary studies, and engagement with the community, is summarized in the chapter that follows.

7. PRELIMINARY SOCIAL, ECONOMIC AND CULTURAL ASSESSMENT

7.1 Approach to Community Well-Being Assessment

This chapter provides a preliminary overview of the potential for the project to foster the well-being of the Township of Ignace, Ontario. More detailed information can be found in the Ignace Community Profile (SENES, 2013a) and Community Well-Being Assessment report (SENES, 2013b). The overview uses a community well-being framework to understand and assess how the Adaptive Phased Management (APM) Project may affect the social, economic and/or cultural life of Ignace. It also discusses the relative "fit" of the APM Project for the community and the potential to create the foundation of confidence and support required for the implementation of the project.

A number of factors were identified as minimum criteria to consider in the multi-year process of study to assess the potential to foster well-being (NWMO, 2010a).

- Potential social, economic and cultural effects during the implementation phase of the project.
- Potential for enhancement of the community's and the region's long-term sustainability through implementation of the project.
- Potential to avoid ecologically sensitive areas and locally significant features.
- Potential for physical and social infrastructure to adapt to changes resulting from the project.
- Potential to avoid or minimize effects of the transportation of used nuclear fuel from existing storage facilities to the repository site.

Factors identified by Aboriginal Traditional Knowledge will help inform this assessment. In order to ensure that a broad, inclusive and holistic approach is taken to assessment in these areas, a community well-being framework was identified to help understand and assess the potential effects of the APM Project. This framework was used to help explore the project, understand how communities and the surrounding area may be affected were the project to be implemented in the area, and identify opportunities to leverage the project to achieve other objectives important to people in the area.

The framework encourages exploration of the project through five different "lenses."

- **People or Human Assets** How might the implementation of the project affect people?
- **Economics or Economic Assets** How might the implementation of the project affect economic activity and financial health of the area?
- *Infrastructure or Physical Assets* How might the implementation of the project affect infrastructure and the physical structures that the community has established?
- Society and Culture or Social Assets How might the implementation of the
 project affect the sense of belonging within the community and among residents, and
 the services and network of activities created to serve the needs of community
 members?
- Natural Environment or Natural Assets How might the implementation of the project affect the natural environment and the community's relationship with it?

In Phase 1 of this assessment, which is the focus of this report, the intent is to explore the potential to foster the well-being of the community, and for this reason, the subset of factors and considerations related to the community are addressed at this time. Regional considerations are noted where early insight is available; however, more detailed work would be conducted in Phase 2 should the community be selected to proceed to this phase of work.

Throughout the discussion, there are references to "the surrounding area." For the purpose of this discussion, the surrounding area is roughly defined by the interrelationships with the nearby communities and patterns of activity by community members (such as shopping, leisure and other economic activities). Input to understanding the surrounding area was received through the ongoing discussions and meetings with community members and would be refined through further engagement in subsequent phases of work.

7.1.1 Activities to Explore Community Well-Being

Dialogue with interested communities and those in the surrounding area is needed in order to begin to identify and reflect upon the broad range of effects that the implementation of the project may bring. In concert with the community, the NWMO worked to develop an understanding of the community today, and its goals and aspirations for the future. To this end, information has been assembled and studied through a variety of means, including a visioning exercise, engagement activities, community visits and tours, briefings, one-on-one discussions, consultant observations, Community Liaison Committee meetings, open houses, and the development of a community profile.

7.1.2 Assumptions of the APM Project – Drivers of Community Well-Being

The APM Project is currently in the early stages of design, and for this reason, there remains flexibility in the nature and scope of its implementation. This provides an opportunity for the project to be structured and operated in a manner that suits the conditions and aspirations of the community and surrounding area. However, it is important at this early stage of the preliminary assessment to understand the potential implications of the project on the community and its surrounds. This requires some basic assumptions about the project and initial effects. The starting assumptions for this preliminary assessment include the following:

The on-site labour workforce required by the APM Project is in the range of 400 to 1,200 jobs, and further jobs (indirect and induced) and community wealth creation will result from project spending for goods and services and employee income spending (NWMO, 2012). The following table summarizes the estimated number of direct, on-site jobs throughout the life of the APM Project, which spans over 150 years.

Table 7-1: On-Site Workforce

APM Phase	Number of Years (Approx.)	Direct Jobs per Year (Approx.)	Primary Skills Required
Construction	10	400–1,200	Mining, engineering, geoscience, safety assessment, manufacturing, construction, trades, project management, social science, engagement, communication, transportation
Operation	30 or more	700–800	Mining, engineering, geoscience, safety assessment, manufacturing, trades support, project management, social science, engagement, transportation
Extended Monitoring	50 or more	100–150	Geoscience, safety assessment, mining
Decommissioning and Closure	30	200–300	Mining, construction, trades, geoscience, safety assessment, regulatory affairs
Long-Term Monitoring	100 or more	25–50	Environmental, health and safety monitoring

- 2. Realization of employment benefits within a community will depend on a variety of factors such as:
 - a. Preference for local hiring and sourcing from local businesses;
 - b. Training of local residents for positions in the project or in supporting services; and
 - c. Planning to prepare for and leverage future opportunities.

This project will be implemented through a long-term partnership involving the community, neighbouring communities and Aboriginal peoples in the area, and the NWMO. Only through engagement, dialogue and collaboration will the NWMO ensure that needs are addressed at each stage of the process, and identify the specifics of how a partnership arrangement could work. For illustration purposes only, employment opportunities could be in the order of hundreds of new jobs (direct, indirect and induced) within the local area (AECOM, 2010). However, it will be up to the community to determine the nature and scope of how it wishes to grow in discussions with the NWMO.

3. The NWMO is committed to working with communities and those in the surrounding area to optimize the benefits that will positively contribute to the overall well-being of the area.

The following figure provides a graphical representation of the direct and indirect effects that may result from the siting of the APM Project. The figure illustrates how the project could be the impetus for growth in population, business activity and municipal finances.

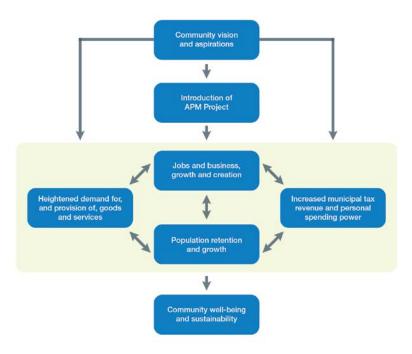


Figure 7-1: Direct and Indirect Effects From the Project

7.2 Community Well-Being Assessment – Implications of the APM Project for Ignace

The potential effect of the project, should it be implemented in the Ignace area, on the people, economics, infrastructure, social assets and natural environment of Ignace is discussed below. The discussion starts with an overview of the aspirations and values of Ignace, as the NWMO has come to understand them. This understanding of well-being from the community's perspective is the starting point for the assessment and informs the discussion throughout.

7.2.1 Community Aspirations and Values

The Township of Ignace has expressed explicit values, aspirations and desires for its community. These have been documented in the Ignace Community Profile (SENES, 2013a) and various other community reports, including a community visioning exercise (gck, 2012; Township of Ignace, 2009). Key themes are summarized in this section. The preliminary assessment, which is the topic of this chapter, is measured against these values and aspirations.

- The community has expressed an overriding desire to grow in terms of population, business activity, and employment and career opportunities. Discussions with community leaders and residents suggest a desire to at least regain its former peak population of over 2,200 residents.
- The community aspires to reverse the out-migration of youth and skilled labour. It is recognized by the community that this can only be achieved if employment and career opportunities are present. A key aspiration is to retain its youth.
- 3. The community desires a diversified economic development strategy that leverages the natural resources of the region and safeguards the environment.

These values and aspirations are aligned with the Township of Ignace's four strategic objectives (Township of Ignace, 2009).

- A. Capital Investment Ignace will ensure the infrastructure are identified and priorities established on an ongoing basis so that assessments and planning steps are in place to guarantee flexibility and responsiveness to government funding programs and to support economic development initiatives.
- B. Business Investment Readiness Ignace will encourage a diversified approach to business development, support entrepreneurship, and promote the notion that local associations and the private sector must drive the development process with the assistance of municipal staff.
- C. Tourism and Community Development Ignace will offer tourism-industry support, and pursue community development initiatives such as beautification, recreational and cultural programming and events, and youth-focused initiatives.
- D. Adopt Sustainable Development Principles Municipal sustainability planning is an opportunity to proactively address challenges of participative governance that protects ecological integrity, and moves the community towards cultural and social cohesion.

In conversations, community leaders and representatives emphasized that stable and reliable employment creation is much sought after, and they recognize that tourism, while important, cannot be the sole driver of community well-being in this regard.

The following sections describe the implications of the APM Project for each of the community well-being "lenses" or asset categories.

7.2.2 Implications for Human Assets

Since 1981, Ignace has experienced a major decline in its population. This has also been the trend in most small communities in northern Ontario. Many of these towns have historically been dependent on resource-based industries and have all been susceptible to "boom-bust" cycles. Mass migration has occurred from northern communities to other centres with growing workforce needs with populations in search of more diverse and reliable employment.

Ignace is no exception to this trend. Since 1981, the population has declined by 50 per cent, mostly by youth and young families seeking other employment opportunities. In addition, inmigration has been on the part of retirees looking to enjoy the peaceful nature of the community and its beautiful natural environment. The loss of youth and increased proportion of retirees have contributed to an aging population and loss of workforce. This decline is driven by a lack of economic and employment opportunities. Information gained from discussions with community leaders and residents indicate that if job opportunities did exist in the area, many of the youth and other residents might be willing to return to or remain in Ignace. However, with few job opportunities, the population has and will continue to experience attrition.

Population decline is the primary issue of concern for the community. Ignace has expressed a desire to at least double its current population by attracting former residents back to the community, retaining its current population and attracting new residents to the area. This will be primarily driven by economic opportunities. Without the jobs to attract potential residents, the population will continue to decline.

Residents in Ignace appear to possess a range of skills that are directly transferable between industries. The workforce is very adaptable as shown in past and recent times, and they have the ability to quickly learn new skills and move within industry sectors or cross into new sectors. Additionally, many individuals are self-employed, and this in itself demonstrates the strong entrepreneurial nature of the population. They are trained, educated and have experience in trades and resource-based industries. However, in parallel with population trends, the overall labour force has been in decline as well, and there is a desire to reverse this trend.

Education levels have increased over time, indicating that despite a decreasing population, more people are attaining a higher level of education. While there are no post-secondary institutions in the town itself, there are opportunities nearby, as well as the availability of a large range of distance education options for residents. However, elementary and secondary school, and French school enrolments have been declining in step with the fall in population. Accompanying the enrolment decline, there has been significant, concomitant attrition in staff numbers. The population is simply not there to sustain enrolment and staff levels and to enable the educational programming desired by the current community.

With respect to health and safety facilities and services, the needs of the community are being adequately met at the present time. A range of primary health care is immediately available in the community, with other needs being met elsewhere. There are rotating medical staff to service primary health-care needs, while more specialized care must be sought in neighbouring communities, typically in Dryden or Thunder Bay. Emergency response services (fire, policing) currently meet the needs of the community, and residents generally feel safe and secure in their community.

The APM Project has the potential to have a positive effect on the Human Assets of Ignace. The project will bring direct, indirect and induced jobs. Jobs are the backbone of population growth. The APM Project is a long-term project, with a much longer lifespan than other resource-based developments typical of northern Ontario. It has the potential to be a driver for population retention and growth. While it is expected that some people involved in the construction and operations of the project will chose to reside in other (larger) communities such as Dryden, preliminary economic modelling suggests that hundreds of jobs could be held by persons residing in Ignace (AECOM, 2010). With additional community development and support provided by the NWMO, it is possible that these job numbers could be increased. These new jobs will bring spouses, partners, and families, and so it can be expected that the population in Ignace could increase significantly, which is a community aspiration. The increased population will be a boost to Ignace, and a catalyst for spinoff growth and development, which is the priority aspiration for the town at the present time.

Skills and labour supply would likely diversify and expand with the increased population and as a result of the on-site and in-community job opportunities. Indirect and induced jobs will also create opportunities for skills diversification and attract new residents with different levels of expertise. The APM Project will capitalize on the existing labour force skills and expertise and attract other highly educated and skilled workers. The project will provide opportunities for skilled workers and ongoing training, as well as opportunities for the next generations to pursue education paths to take advantage of careers associated with the project. There are major and positive educational benefits from the APM Project, including an increased population driving expanding enrolment and educational programming opportunities and potential partnerships with post-secondary institutions. It is further expected that the APM Project will include an international Centre of Expertise and thus attract attention from around the world.

While the APM Project and the associated increase in population will place heightened demand on existing health and safety facilities and services, there is a further potential to expand and improve the existing levels of service by attracting new specialized health-care professionals to the area who could provide the resources to better serve and support all age groups in the community. Proper planning would need to take place to ensure that potential increased social issues (generally associated with any large project that substantially increases local populations) are mitigated and that all age groups in the community are supported.

In summary, it can be expected that the APM Project would bring positive net benefits to the Human Assets of Ignace were the project to be implemented in the area. It would help the community realize its aspirations and goals, and it would drive development and expansion in other aspects of its community well-being.

7.2.3 Implications for Economic Assets

Over the last decade, Ignace has experienced a number of business closures and downsizings, and as a result, there has been a major loss of jobs. A 2009 (Lederer, 2009) report estimated that unemployment in the community was running at 27 per cent. These circumstances have triggered an out-migration of population and households as people look for jobs elsewhere. It has also precipitated a situation among a number of remaining households where key wage earners outwork in other communities across northern Ontario and further afield, including Alberta.

The loss of employment opportunities is acutely felt by young people looking to enter the workforce and as a result out-migration is high within this demographic as they look to start their careers in other locations. The prospect of their return to the community is slim unless there is local and sustained job growth.

Household incomes have been rising for some, particularly for those with a member able to find high-paying outsource work beyond the community. For others, with the loss of local jobs and a dependency on these jobs, there has been a corresponding diminishment of household income. This further dampens local expenditures for household goods and services and results in a decline in activity for community retail and service businesses. Store closures are evident in the community, and for a number of those businesses that remain, the prospect of shutting down or selling out looms large given the current economic and social climate.

Declining economic circumstances in the private sector ripple into the public sector, and at the present time, the municipality faces a number of fiscal challenges. The tax base is heavily dependent on residential assessment as there are few industries and a weak commercial fabric. The municipality has been forced to make significant budget cuts for services, facilities and staff. The tax arrears situation, a problem in the past, is improving, giving the municipality better ability to handle reduced operating expenditures and long-term capital debt. A potential pressure on the municipality's finances is the near-term need to rehabilitate or perhaps replace the community's sewage treatment facility.

The community is well aware of the difficult economic circumstances it faces, and it has an economic development committee that is actively looking to attract new businesses to the area and help retain those businesses that are present. The major near-term opportunity is the reopening of the Resolute forest mill in 2013/2014. It is estimated that this could generate over 100 local jobs.

Tourism has long been a part of the local economy, but at present, the industry is in a period of adaptation rather than growth as it seeks to restructure in light of changing market circumstances. The weak American economy has reduced their market, and further shrinkage has occurred as the traditional demographic within this market has aged to the point where long-time patrons are no longer able to travel. Further pressures and need for adaptation face the industry as younger age groups want a different tourist product and are willing to look further afield to acquire it. Although the project would have to have a very strong safety case, preconceived ideas among tourists could diminish the attractiveness of the area in their eyes, potentially affecting tourist activity in the area. This is the concern of some tourist camp operators. However, other operators see the potential for the creation of new tourism business opportunities with the influx of population and increased visitation to the area. From an economic development perspective, tourism is seen as an important industry sector going forward, but there is a realization that tourism by itself is not sufficient to stabilize and grow the economic fortunes of the community.

Should the APM Project locate in the Ignace area, the net economic effects will be positive. A key attribute is the direct and indirect job creation and career opportunities it will bring to the community. Further induced employment will also occur in the community as a result of income spending by direct and indirect workers. The presence of long-term, well-paying job opportunities will change the economic complexion of the community. Out-migration will slow as residents will be able to find work locally. In-migration will happen as Ignace will become an employment centre. Residents with jobs and money means household incomes will climb, and concomitantly, so will household expenditures. More households and greater expenditures open up market opportunities for local businesses to service the expanding needs of a growing and more affluent population. These conditions will in turn help to reverse the decline in existing businesses and also bring new business into the community, thereby adding to the vitality and diversity of the local retail service fabric. This helps to address a key plank of the community's aspirations.

The economic buoyancy created among residents and local businesses will have positive implications for municipal finance. The assessment base will grow, and it will be more equitably spread across industry, residential and commercial components. Although operating costs and capital requirements will rise given growth in the community and the associated increase in demand for services, careful financial management should ensure that short- and long-term costs can be better covered by a stronger municipal revenue base.

Economic development in an expanding community is a much easier task than it is in one that is declining. The APM Project is of a scope, scale and longevity that businesses will be attracted to the community to take advantage of the opportunities for the supply of goods and service to the project itself and the population it has brought into the community. Were the APM Project to be located in the area, Ignace will need to be proactive in looking at where new businesses can locate and the support services that they will require for long-term operation.

The effect of the APM Project on tourism has the potential to be both positive and negative. In the short term, initial concerns about safety of the facility and potential impact on the environment may make the area less attractive to clientele which have historically frequented the area, until a greater understanding of the project has developed among them. Conversely, the population that migrates to the community to take advantage of jobs and the visitors who come to the community to study the facility may present a whole new market for local tourist operators. Given concerns in the tourism sector around the potential for negative perceptions,

there is a need for collaboration between community and industry representatives and government officials to alleviate concerns and explore opportunities for project-related business.

Relative to current circumstances, the APM Project appears to present Ignace with the potential for a strong economic uplift. However, this uplift would need to be carefully planned for and managed if the community is to realize its full potential. The community would need support to ensure that it is "project ready." In order for Ignace to optimize project benefits, it would be helpful to support education and training of the labour force, municipality, and residents, and provide advice to businesses on project opportunities.

7.2.4 Implications for Infrastructure

The ebb and flow of economic conditions in Ignace over the last few decades have had a profound effect on the attributes of the Physical Assets. During the time of economic prosperity in the late 1980s and early 1990s, the housing stock in the community grew to accommodate an influx of workers and new households. As economic fortunes however declined, people left the community, and their houses were put up for sale. Some of these were purchased, but many fell vacant, and when the prospect of a sale became unlikely, many of these fell into tax arrears and were eventually taken over by the municipality. With a growing portfolio of vacant properties on its hands, the municipality was anxious to quickly move these properties out of its ownership into the hands of purchasers who would pay taxes. Accordingly, the properties were put on the market at heavily discounted prices, and over time, most were absorbed. A few were purchased by residents, but many were purchased by outsiders in search of low-cost housing. Retirees from across the region were particularly attracted to the community by the prospect of acquiring a low-cost home in an attractive natural location. There are also a number of serviced lots available for residential development.

The decline in economic fortune in the community has persisted for many years, and ongoing business closures and downsizing have resulted in continued population decline and a steady stream of properties being put on the market. Discussions in the community indicated that there are over 70 listed properties, which is in excess of 10 per cent of the total housing stock. The matter of tax arrears persists, but has improved from the year pervious according to the 2011 (most recently available) Financial Information Return.

In terms of environmental services, Ignace has strong capacity with its water treatment plant and landfill. The water treatment plant built in 2009 is in excellent condition and has capacity to handle a population of 5,000 residents. The landfill at current rates of usage has an anticipated lifespan of 80 years. The one issue on the horizon with respect to environmental services is the sewage treatment plant, which is outdated and is in need of near-term refurbishment, possibly replacement.

Ignace is served by three modes of transportation. Road and rail transportation is afforded to the community by it respectively sitting astride the Trans-Canada Highway and the CPR mainline. Moreover, in conjunction with the rail line, the community also has a rail yard within its borders. Air transportation is afforded by an unstaffed 1,080-metre asphalt airstrip and a float plane base. Regional bus service for the community is provided by Greyhound, and a local taxi service caters to in-community transportation needs.

The APM Project has the potential to create net positive benefits on the physical assets of Ignace. In terms of housing, the APM Project will bring an influx of individuals and families to the community who will quickly absorb the available or vacant housing stock. At the same time, a variety of new housing can be expected to be developed to further accommodate the rental and

ownership needs of individuals and families. The absorption of new and existing homes will reinforce property prices, increase tax rolls and remove properties from tax arrears.

Although there is a strong upside for housing with the APM Project, there is also a potential downside that needs to be carefully managed. If demand strongly outstrips supply price, escalation will occur and the complement of affordable housing may be very low. A further note of caution with respect to housing is that supply limitations, particularly during the construction phase, may see a strong uptake of motel rooms by workers with the consequence that tourists and travellers might be displaced. Over the course of the undertaking, attention will need to be carefully focused on maintaining an equitable housing supply/demand balance, as well as protection of tourist/traveller accommodations and other related services, to prevent unwanted consequences in that industry.

The community has water treatment and landfill capacities to handle growth. The waste water treatment plant on the other hand will need to be upgraded/replaced to accommodate community growth spawned by the project.

Ignace has strong transportation infrastructure given the presence of the Trans-Canada Highway and the CPR mainline and yard. Air traffic generated by the APM Project could provide impetus to upgrade the airstrip possibly to the point of handling scheduled commercial flights. The float plane base may also see expanded use.

The community and the NWMO would need to work co-operatively to effectively plan, build, operate and manage each of the physical asset components were the project to be implemented in the area.

7.2.5 Implications for Social Assets

Recreational facilities and programs are generally a major source of pride for communities in northern Ontario and serve as a social hub and focal point. They also provide opportunities to foster young talent in sports and recreation, and have other benefits for the social, physical and emotional well-being of the population. Ignace is no exception, as the recreational facilities and programs are very important to all age groups in the community. Of note is the community's ice rink, as hockey and figure skating are integral to the social fabric of Ignace. Silver Tops, the community's senior citizens social club, is also very active and provides a major service to the retired population. The rink, however, has recently experienced a reduction in its ice time due in part to decreased participation and also insufficient funding for extended hours of operation. The facilities and programs in the area face potential challenges linked directly to Ignace's declining population. As out-migration and attrition continue to occur, participation rates will decrease, as will the tax base to support these facilities and programs. Based on community discussions, sustaining these facilities and programs are increasingly challenging.

The social services and organizations in the community also have a similar profile. They are a source of pride and provide a range of services to Ignace. They involve a number of volunteers and serve to bolster the well-being of the community. As with the recreational facilities and programs, community discussions indicate that with declining participation, sustaining the human resources needed to operate the social services and organizations is difficult.

Ignace is characterized by a strong sense of community pride. It is close-knit with strong support for its municipal leadership. The community is hopeful about its future in the face of a declining population and decreasing employment opportunities. It is actively pursuing economic ventures to help boost its economy and grow its population. The reopening of the Resolute forest mill is a

case in point. The population has become less stable over time. However, with the out-migration of youth and in-migration of retirees, it is a community with strong identity and cohesion, but is also one that is in flux.

The APM Project would have a net positive benefit on the Social Assets of the community were it to be implemented in the area. With respect to the community recreational facilities and programs and also the social services and organizations, the increased population associated with the APM Project would be expected to increase demand on these resources. However, this increased population would also be expected to heighten participation rates and create a larger base of human resources for volunteers. Increased funding and participation would allow Ignace to upgrade and expand its recreational and social programs. Based on discussions with the community, the project would be expected to have a positive influence on the dynamics of the community by providing a more stable population base through the retention of younger families and youth and by providing the ability to support its middle-aged and senior populations. This speaks to the character of Ignace as a tight-knit and proud community.

7.2.6 Implications for Natural Environment

The natural environment is a source of pride for the community of Ignace. There are a number of provincial parks and conservation reserves in the area. Sandbar Lake Provincial Park is the only park that has user facilities and that monitors visitation. Visitation to this park has been increasing in recent years, and the park attracts visitors from the local area, elsewhere in Ontario, within Canada and even internationally. A number of natural areas and features of significance are also present in the area, and all provide active and passive recreational opportunities for locals and visitors. In the heart of Ontario's "sunset country," Ignace is surrounded by wilderness and natural features that create a strong sense of place for its residents.

As outlined in Chapter 5, initial studies on the potential environmental effects associated with the project suggest that the APM Project is unlikely to have any significant negative effect on the natural environment which makes up the parks and protected areas near the community, taking into account the mitigation that will be applied. In principle, there is the potential that visitation at Sandbar Lake Provincial Park may experience some decline with the presence of the facility as some may be less likely to visit the area. However, there are many examples of Provincial Parks that are situated close to or nearby nuclear facilities (i.e., Darlington, MacGregor Point and Inverhuron Provincial Park) where visitation has not been affected. It is expected that through working with park managers and clearly communicating with the public, any negative perceptions can be mitigated, and project activity may even be leveraged to take advantage of increased population growth and visitation associated with the project. Further study is required to better understand and predict the potential effects of the project on visitor perception and use of the area.

As would be the case with any large project, natural areas might be affected during the construction and operation phase of the project. As outlined in Chapter 5, effective mitigation and environmental protection measures will ensure that the overall environmental integrity of the area is maintained. It is understood at this point in time that no significant environmental effects are likely during the construction, operation, and decommissioning phases of the used fuel repository itself, taking into account the mitigation that will be applied.

The project contains some flexibility with respect to on-site building designs and energy use to be consistent with broad environmental and social values. For example, the ability to use

renewable sources of electric power, where feasible, coupled with energy-efficient building designs might limit the overall carbon footprint of the project.

7.2.7 Summary of APM and its Implications for Ignace

Based on the foregoing discussion, the APM Project has the potential to be a very good fit for the community of Ignace. The APM Project has the potential to enable the aspirations of the community, and through this, foster well-being, as Ignace defines it. Based on discussions within the community, it is understood that the APM Project would provide economic growth, and stabilize and grow the population.

Ignace is well-suited to take on additional growth. It has a desire to grow, and it has some surplus housing stock, and a basic complement of municipal and transportation infrastructure and educational facilities. Its residents are familiar with large resource-development projects and possess some of the skills that would be required for the implementation and operation of the APM Project. The transportation networks are a large benefit for the APM Project, with direct access to highway, rail and air resources.

It is recognized that some tourist operators are sensitive to the APM Project. However, others can see positive implications for the tourist industry as a result of increased population and tourism visitation to the area. Some natural areas may be affected by the project. Further dialogue and effective mitigation and environmental protection measures would ensure that the overall environmental integrity of the area is maintained.

Table 7-2: Overall Community Well-Being Implications

Criteria/Measures	CWB Is Enhanced When	Current Ignace Pro	file	Possible Ignace Profile V Project	Vith APM	Observations and Implications
OVERALL CWB IMPLICATIONS:						
Human Assets	Population growth occurs, and youth are retained in the community.	Declining	—	Enhanced		 APM Project would bring population growth, which is the key priority and aspiration for the community. Youth would be retained through increased employment opportunities, and new residents would be attracted to the area. Educational and health-care resources would be enhanced, and new facilities could be developed.
Economic Assets	Employment opportunities are available, and tax base increases to fund community services and facilities.	Declining	—	Enhanced		 There will be increased employment opportunities and a more diverse range of jobs. Increased funding through a wider tax base would provide additional financial resources for Ignace to fund its infrastructure projects, educational developments, community and recreational facilities and programs, and social services and organizations. The increased jobs from the APM Project would be the catalyst for Ignace to enhance its community well-being.
Infrastructure	Infrastructure is maintained or improved to meet the needs of the community.	Declining	—	Enhanced		 The APM Project, while placing increased demands on some of the infrastructure and services, would overall provide increased funding to improve and enhance existing services.
Social Assets	Opportunities exist for recreation and social networking. Community is cohesive, and community character is enhanced.	Declining	—	Enhanced		 The community would see an overall benefit to its Social Assets through increased participation and funding to its recreational facilities and programs, as well as its social services and organizations. With proper planning and communication, no serious social divisions would be expected to occur in the community. Interest in the project appears to be very positive, and the community is largely cohesive on this issue.
Natural Environment	Natural areas, parks and conservation reserves are preserved and maintained for use and enjoyment.	Positive		Environment – Integrity Maintained		 Some natural areas might be affected by the APM Project. Effective mitigation and environmental protection measures will ensure that the overall environmental integrity of the area is maintained. It is understood at this point in time that no significant environmental effects are likely during the construction, operation, and decommissioning phases of the used fuel repository itself.

Legend	
Declining – Negative	(
Neutral – Stable	
Environment – Integrity Maintained	
Increasing – Enhanced – Positive	\Rightarrow
Uncertain	Δ

7.3 Criteria to Assess Factors Beyond Safety – Summary in Ignace

The previous discussion has taken a holistic approach to the assessment, taking into account the aspirations of the community and the implications of the project for community well-being. The NWMO acknowledges that the process of assessment of community well-being needs to be collaborative and reflective of the community. Before initiating the siting process, and beginning to engage interested communities in the assessment process to understand their aspirations, the NWMO identified five evaluation factors which, at a minimum, would need to be addressed (NWMO, 2010a). Table 7-3 draws on information outlined in the previous discussion to understand the potential to foster well-being in Ignace against these original factors. The table summarizes preliminary findings about the implications of the APM Project, were it to be implemented in the community, on various factors of well-being. For many evaluation factors, four measures are used: maintained, enhanced, diminished, or uncertain. For other evaluation factors, two measures are used: yes, or no. The overall conclusion using these evaluation factors and the understanding that has emerged to date is consistent with that outlined in the previous sections.

Over the course of discussions and conversations, the community identified a number of other important areas for consideration. The community expressed a strong desire to better understand how to engage neighbouring communities, communities on transportation routes, and in particular, area Aboriginal communities. Ignace realizes that it would be essential to develop relationships with all the foregoing to support the implementation of the project.

Table 7-3: Summary Table of Criteria to Assess Factors Beyond Safety

Factors Beyond Safety	Evaluation Factors to Be Considered	Potential Effect of APM Project	Discussion Based on Preliminary Assessment
Potential social, economic and cultural effects during	Health and safety of residents and the community	Maintained	 There is a strong safety case as outlined in Chapter 5; however, the community is eager to learn more about safety and health considerations to enhance their confidence in the safety of the project.
the implementation phase of the project, including factors	Sustainable built environments	Enhanced	Community infrastructure and built fabric will be enhanced through project activities and investments in the community.
identified by Aboriginal Traditional Knowledge	Sustainable natural environments	Maintained	 Some natural areas might be affected by the APM Project. Effective mitigation and environmental protection measures will ensure that the overall environmental integrity of the area is maintained. It is understood at this point in time that no significant negative environmental effects are likely during the construction, operation, and decommissioning phases of the used fuel repository.
	Local and regional economy and employment	Enhanced	 Significant employment and population growth will occur in Ignace and surrounding communities – hundreds of new jobs might be created in Ignace. With these jobs comes the potential to double the current population of Ignace. New opportunities would be created for local businesses to serve the project and growing population.
	Community administration and decision- making processes	Enhanced	 Local leadership has demonstrated interest in the project, and going forward, it is expected that local leadership will ensure residents have opportunities to learn more and engage in community decision-making.
	Balanced growth and healthy, livable communities	Enhanced	 Ignace has aspirations to grow its population and economy as platforms for its sustainability plan. The APM Project appears to be a fit with community objectives and aspirations in this regard.
Potential for enhancement of the community's and region's long-term sustainability through implementation of the project, including factors identified by Aboriginal Traditional Knowledge	Health and safety of residents and the community	Maintained	 There is a strong safety case as outlined in Chapter 5. Engagement of surrounding communities is beginning, and further dialogue will be required to understand and address questions and concerns about safety and health considerations related to the repository and transportation of used nuclear fuel.
	Sustainable built environments	Enhanced	 Infrastructure and built fabric will be enhanced through project activities and investments in the community and surrounding areas.
	Sustainable natural environments	Maintained	 Some natural areas may be affected by the project. Effective mitigation and environmental protection measures will be required to ensure that the overall environmental integrity of the area is maintained.
	Local and regional economy and employment	Enhanced	Substantial employment and economic development opportunities would extend to the surrounding region.
	Community administration and decision- making processes	Enhanced	 Engagement of surrounding communities has been initiated and is ongoing. Some surrounding community leadership have demonstrated interest in the project, and going forward, it is expected they will be able to make informed and effective decisions.
	Balanced growth and healthy, livable communities	Enhanced	 Engagement of surrounding communities has been initiated and is ongoing. Surrounding area communities are collectively seeking economic development and growth in the region. The APM Project generally appears to be in alignment with these aspirations.
Potential to avoid ecologically sensitive areas and locally significant features, including factors identified by Aboriginal Traditional Knowledge	Ability to avoid ecologically sensitive areas and locally significant features	Yes	 As outlined in previous chapters of this report, the area contains many suitable sites for the project, thus providing flexibility in selecting specific sites that can avoid ecologically sensitive areas and local significant features.

Factors Beyond Safety	Evaluation Factors to Be Considered	Potential Effect of APM Project	Discussion Based on Preliminary Assessment
Potential for physical and social infrastructure to adapt to changes resulting from the project	Potential for physical infrastructure to be adapted to implement the project	Yes	 There are no major infrastructure limitations in Ignace or the surrounding region to impede project implementation. Ignace and the surrounding areas have multiple modes of transportation, and have social and economic support services and capacity to absorb the anticipated growth in population and economic activity. Some investments would be required to accommodate identified specific infrastructure deficiencies.
	Potential for social infrastructure to be adapted to implement the project	Yes	 The community of Ignace appears to have the necessary core of social infrastructure in place to plan and adapt to changes resulting from the project.
	The NWMO resources required to put in place physical and social infrastructure needed to support the project	To be determined	 In all likelihood, Ignace would require assistance in terms of planning, human and financial resources. Further studies will be required to explore the specifics of these requirements.
Potential to avoid or minimize effects of the transportation of used nuclear fuel from existing storage facilities to the repository site	The availability of transportation routes (road, rail, water) and the adequacy of associated infrastructure and potential to put such routes in place from a social perspective	To be determined	 As outlined in Chapter 6, Ignace is located on the Trans-Canada Highway between Thunder Bay and Dryden, and the CPR mainline also passes through the community with an adjacent yard. It also contains a small airport and a float plane base. The community and region have access to multiple modes of transportation which appear to have adequate capacity for this project. Engagement of surrounding communities would be required to help build understanding and address questions and concerns.
	The availability of suitable safe connections and intermodal transfer points, if required, and potential to put them in place from a social perspective	To be determined	 Engagement of surrounding communities and those on potential transportation routes would be required to understand and address questions and concerns.
	The NWMO resources (fuel, people) and associated carbon footprint required to transport used fuel to the site	1,350–2,630 tonnes of equivalent carbon dioxide emission is expected to be produced per year	 As outlined in Chapter 6, in a scenario of all road transport of 4.6 million fuel bundles from the interim storage sites to an APM facility near Ignace, approximately 2,630 tonnes of equivalent carbon dioxide emissions are expected to be produced per year. In a scenario of transport by mostly rail mode, approximately 1,350 tonnes of equivalent carbon dioxide emissions is expected to be produced per year.
	The potential for effects on communities along the transportation routes and at intermodal transfer points	To be determined	 As outlined in Chapter 6, there is a robust technical safety case for the safe and secure transport of used nuclear fuel. However, engagement of surrounding communities and those on potential transportation routes would be required to help build understanding and address questions and concerns.

7.4 Overview of Engagement in Ignace

The NWMO has engaged with Ignace leadership and community members, and has begun to engage surrounding communities and Aboriginal peoples through a variety of means, including:

- Several community open houses;
- Regular attendance at the Community Liaison Committee meetings;
- Both informal and structured interviews with community members;
- Facilitating the Community Liaison Committee website and newsletters;
- Preparation of written materials;
- Informal tours and visits with local residents;
- "Ask the NWMO" columns in regional newspapers;
- Meetings with nearby First Nations;
- Attendance at regional meetings, conferences (e.g., Northwestern Ontario Municipal Association (NOMA));
- NWMO Mobile Transportation Exhibit; and
- Nuclear waste management facility tours.

Initial discussions with a cross-section of community leaders, briefings and conversations with community groups, and conversations with residents during open houses suggest there is interest in the community to continue to learn about the project and consider hosting the project in the area. To this end, opportunities for preliminary discussions were sought with:

- 1. Local political leaders (e.g., mayor and councillor);
- 2. Members of the Community Liaison Committee;
- 3. Local business owners/operators:
- 4. Local service providers (e.g., emergency services, social services, education);
- 5. Community groups (e.g., clubs, associations);
- 6. Surrounding community leaders;
- 7. Residents; and
- 8. First Nations and Métis communities in the vicinity.

Based on discussions with the above, there appears to be strong and growing potential to sustain interest in the local community. There also appears to be a very strong and growing interest to continue and move forward with the siting process.

The community has taken initial steps to engage its neighbours, including Aboriginal peoples, and has begun to set the foundation for further constructive consideration of the project and opportunity to work collaboratively to explore the project and interest in the broader area. These initial steps have elicited positive interest from some surrounding communities, and discussions are ongoing.

7.4.1 Summary of Issues and Questions Raised

In Ignace, the majority of the persons engaged were interested in learning more, were supportive of their community being involved in the siting process and look forward to next steps. Several key interests were recurring and identify the areas which the community is most interested in learning more about. The core key interests expressed include:

- Health, safety, and environmental risk in and around the site and along the transportation route; and
- Economic benefit and opportunities for growth.

In addition to these core key interests, a number of secondary key interests were also expressed and include:

- The potential for a negative perception of the area due to the project; and
- APM process and project description details.

Going forward, engagement with surrounding communities will continue to develop. Ignace is looking forward to ongoing engagement with the NWMO to learn more about the project, and to work with the NWMO in a long-term partnership that will optimize well-being in the community and surrounding area.

7.5 Community Well-Being – Summary Findings

At the outset of the site selection process, the NWMO framed four key questions, respectively addressing safety, the well-being of the community, the well-being of surrounding area communities, and the potential to foster sustained interest in exploring this project through subsequent steps in the site selection process (NWMO, 2011). The discussion that follows addresses and elaborates on a subset of these questions related to community well-being in the context of Ignace.

The preceding discussion has looked at implementation of the APM Project in Ignace and the implications this might have on the community well-being. Additionally, key issues and concerns identified through engagement activities have been highlighted. Through desktop research, dialogues with community members and leaders, and ongoing analysis, it is understood that Ignace has a strong interest in hosting the APM Project in the area to realize growth and development opportunities within the community and surrounding area.

There appears to be high potential for the APM Project to foster the well-being of Ignace. The project is understood to enable community priorities and aspirations, and is seen by leaders and residents to be a potential catalyst for the socio-economic growth and development they desire.

The community of Ignace understands that this siting process, in partnership with the NWMO, will assist their community over time to get the information they require to reflect upon their willingness to continue in the site selection process and to decide whether or not they are interested in continuing to the next phase of studies.

There is a high potential for sustained interest in the local community. This is evidenced through the strong, proactive commitment community leaders and residents have shown towards their continued participation in the site selection process. At this point in time, there is no indication that Ignace could not remain committed throughout the subsequent steps.

There is a high potential for the APM Project to foster well-being in the surrounding communities. Preliminary discussions have revealed a strong interest in the economic development potentials offered by the project. Ongoing discussions will be required to further assess the implications of the project for surrounding area communities. This project will be implemented through a long-term partnership involving the community, neighbouring communities and Aboriginal peoples in the area, and the NWMO. Only through engagement, dialogue and collaboration will the NWMO ensure that needs are addressed at each stage of the process, and identify the specifics of how a partnership arrangement could work.

There is high potential for sustained interest in the surrounding communities. Ignace has taken initial steps to engage its neighbours, including Aboriginal peoples, and has begun to set the foundation for further constructive consideration of the project and its opportunities. These initial steps have elicited positive interest from some surrounding communities, and discussions are ongoing. Further discussions will be required to gain an understanding of the potential interest in surrounding communities.

There are some uncertainties associated with the preceding analysis due to the preliminary nature of the work at this stage. These uncertainties and challenges include:

- 1. Specific land areas that are socially acceptable would need to be identified.
 - a. Community input is required to identify areas which should be reserved for other uses or preservation. The remaining areas must overlap with potentially suitable siting areas identified through scientific and technical studies.
 - b. Further engagement with potentially affected Aboriginal communities is required, including Aboriginal Traditional Knowledge holders in the area. The NWMO acknowledges, respects and honours that Aboriginal peoples Indian, Inuit and Métis peoples of Canada have unique status and rights as recognized and affirmed in s.35 of the *Constitution Act*, 1982. The NWMO is committed to respecting the Aboriginal rights and treaties of Aboriginal peoples (NWMO, 2010b).
- 2. Project implementation (including engineering, logistics and/or community well-being) must align with specific community aspirations.
 - a. An acceptable area and regional project implementation plan must be identified, which aligns ultimate project configuration with area expectations.
 - b. Effective implementation of project planning at a broader level, involving the surrounding communities and potentially affected Aboriginal peoples, will be important in the successful implementation of the project.

- 3. Interest in the community for further learning about the project needs to be sustained.
 - The site selection process spans several years, and interest and conversation in the community and area need to be sustained throughout this process, including multiple election cycles.
 - b. The potential effects of the project on the community and area would be substantial, and the community and area will need support to further explore their interest and take an active role in discussions of how the project should be implemented.
 - c. Opposition groups, largely from outside the area, may actively seek to influence community decision-making, and community leaders will need to respond to these pressures. Ignace will require support to prepare for the next phases of the siting process if it is to proceed.
- 4. Transportation routes and mode(s) need to be designed and configured taking into account social values.
 - a. Transportation will be spatially extensive from current interim storage sites to repository. Regulatory matters along routes in several provinces, including New Brunswick, Quebec and Ontario, would need to be addressed. Social questions and concerns would also need to be heard and taken into account.
- 5. Environment and safety evaluations need to be aligned with community input.
 - a. This requires regard for input from the community and surrounding communities.
 - b. This requires engagement by the NWMO and input from the community and surrounding communities. This may require capacity building to enable this input, which would include Aboriginal Traditional Knowledge.
 - c. Input from transportation route communities will also need to be incorporated.

8. REFLECTION ON POTENTIAL SUITABILITY

8.1 Early Findings

The site selection process outlines a road map for decision-making, which involves many steps. Over the course of these steps, the NWMO and potentially interested communities reflect upon the suitability of the community to host the Adaptive Phased Management (APM) Project. Progressively detailed scientific and technical studies are completed, and surrounding communities and potentially affected Aboriginal peoples are drawn into the process and engaged, before any decision is made on a preferred site for the APM Project.

In order to fully understand and assess the potential of a community and area to host the APM Project, detailed scientific and technical studies are required over many years. At this preliminary assessment phase of work, initial studies have been completed. However, more detailed study is still required in order to assess suitability and ensure the conditions are there for the safe and secure containment and isolation of used fuel over the very long term.

The decisions that people will make in the future about learning more about the project, exploring the potential to foster well-being of the community and area, and ultimately whether they are willing to host the project in the area and are prepared to support its implementation, are also key determinants of suitability. At this early point in the site selection process, the NWMO cannot anticipate with certainty the outcome of a dialogue which would need to continue into the future in order to support informed decision-making. This dialogue would need to continue to unfold. Engagement activities within the community would need to continue, and these activities would need to be broadened to involve surrounding communities and potentially affected Aboriginal communities in the learning and decision-making process, to fully understand the suitability of a community and area to host this project.

At this early stage of work, the NWMO is able to make preliminary conclusions and observations about the potential suitability of the community and area to host the project, as well as reflect on the uncertainties and challenges associated with the community and area, ultimately satisfying the conditions for successful implementation of the project.

8.2 Preliminary Conclusions

The preceding sections of this report have examined, in a preliminary way, the potential for the Township of Ignace to meet the broad range of siting conditions set for the project. Four overriding research questions have guided this preliminary assessment. In all cases, these questions can be answered affirmatively.

- 1. There is potential to find a safe site in the Township of Ignace and area.
 - There is the potential to find a site with suitable geology.
 - There is the potential to safely construct the facility at the potential site.
 - There is the potential for safe and secure transportation to the potential site.
 - There is the potential to manage any environmental effects and to ensure safety of people and the environment.
- 2. There is potential to foster community well-being in Ignace through the implementation of the project.

- 3. There is potential for sustained interest in Ignace to support further learning about the project.
- 4. There is potential to foster community well-being in the surrounding area through the implementation of the project, as well as sustain interest in the surrounding communities to support further learning.

Preliminary assessment studies conducted to date suggest that there is the potential for the Township of Ignace to be suitable for the project from the multiple perspectives of:

- Engineering logistics;
- Geoscientific suitability;
- Environmental health and safety;
- Transportation safety; and
- Social, economic and cultural effects within the community and surrounding areas.

Studies in each of these areas addressed criteria that were set out in the siting process description as was feasible in this initial phase of work.

8.3 Observations About Suitability

8.3.1 General Observations

Based on this preliminary information, there are a number of observations that can be made that support the overall conclusion that the Ignace area has potential to host the APM Project.

- The APM Project has the potential to be safely located in a suitable site within or near Ignace in a manner that will protect people and the environment now and in the future.
- There is potential to find a site that does not adversely affect future options for other
 activities valued by the community and area such as mining and recreation. In other
 words, if the Ignace area was selected for the APM Project, it is likely that a geologically
 and environmentally suitable site can be found that does not jeopardize future uses of
 the land and resources as the NWMO understands them today.
- From a technical perspective, there is potential to safely transport used nuclear fuel from existing storage facility sites to the Ignace area.
- There appears to be high potential for the APM Project to foster well-being in Ignace. If the project were to be sited in or near Ignace, the community and many surrounding communities in the area would experience significant economic development and population growth, which aligns well with their collective aspiration. Ignace has expressed a desire to reclaim its former population base, as well as attract new retail and other businesses to the community, and there is the potential for the project to align with the aspirations of the community.

- There is high potential for sustained interest in the local community. The community of Ignace appears to be cohesive and supportive of pursuing learning about the project and what benefits it poses for the community. There is strong evidence to suggest there is potential for longer-term sustained interest in progressing through the NWMO siting process. Throughout the past few years, interest and to a certain extent "comfort" with the APM Project has increased, leading to growing interest in the opportunities resulting from the project.
- There is high potential for the APM Project to foster well-being in the surrounding communities. Preliminary discussions have revealed a strong interest in the economic development potential offered by the project. Ongoing discussions will be required to further assess the implications of the project for surrounding area communities.
- There is potential for sustained interest in the surrounding communities. There is potential to continue activities to engage surrounding communities and potentially affected Aboriginal peoples in the area, and include them in learning and discussion about the implications of the project and suitability for the area. There appears to be growing interest in surrounding communities and some First Nations communities to learn more about the APM Project and its opportunities. Ongoing dialogues between leaders of these area communities demonstrate a potential for regional cohesion and willingness to work together in addressing the opportunities of the APM Project, although further discussion will be required to gain an understanding of the potential interest in surrounding communities.

8.3.2 Uncertainties and Challenges

Based on this preliminary information, there are uncertainties and challenges which these studies have not been able to begin to address, which are important to understanding the potential for the community and area to be able to meet the requirements for hosting the project.

Some uncertainties and challenges are a result of being at an early phase of study with limited information available. Other uncertainties and challenges have arisen from the conduct of the studies themselves and may be unique to better understanding the potential suitability of the particular area. Other communities in the site selection process may share many of these challenges and uncertainties, although the difficulty and the level of resources required to successfully address them vary by community.

The reader is encouraged to review the full report and supporting documents for a better understanding of the challenges and uncertainties associated with this community and area. Examples of the range and type of uncertainties and challenges which would need to be considered in planning and resourcing any further studies in this community and area include the following:

 Geoscientific studies suggest that while the Ignace area appears to contain general land areas with favourable geoscientific characteristics for hosting a deep geological repository, there are inherent uncertainties that would need to be addressed. These uncertainties include the low resolution of available geophysical data over most of the potentially suitable areas and significant overburden cover in some areas.

- 2. Environment and safety studies suggest there is potential to implement the project safely and with respect for the environment in the Ignace area. Although the assessment has identified some specific areas that would be excluded as they contain parks and protected areas, a more definitive environmental evaluation would be required once smaller potential siting areas have been identified. These further studies could result in the exclusion of additional areas based on such factors as, for example, the presence of migration routes, the proximity to important habitats and cultural sensitivity. Discussions with interested communities, surrounding communities and Aboriginal peoples, as well as field studies, would be needed to fully characterize the environmental conditions in these smaller potential siting areas.
- 3. Environment and safety studies suggest that effects of the project on the environment can be managed or mitigated through a combination of in-design features, operating procedures, and implementation of a sound environmental management plan. As smaller potential siting areas are identified, these mitigating measures would need to be identified and their effectiveness confirmed.
- 4. Among these potentially suitable land areas, specific smaller siting areas that are socially acceptable would need to be identified.
 - Community input is required to identify areas which should be reserved for other
 uses or preservation. The remaining areas must overlap with potentially suitable land
 areas identified through scientific and technical studies.
 - Further engagement with potentially affected Aboriginal communities is required, including Aboriginal Traditional Knowledge holders in the area. This may expand the framework for assessment through, for instance, insight from Indigenous science, ways of life, and spiritual considerations.
- 5. Project implementation (including engineering, logistics and/or community well-being) must align with specific community aspirations.
 - An acceptable area and regional project implementation plan must be identified, which aligns ultimate project configuration with area expectations.
 - Effective implementation of project planning at a broader level, involving the surrounding communities and potentially affected Aboriginal peoples, will be important in the successful implementation of the project.
- 6. Interest in the community for further learning about the project needs to be sustained.
 - The site selection process spans several years, and interest and conversation in the community and area need to be sustained throughout this process, including multiple election cycles.
 - The potential effects of the project on the community and area would be substantial, and the community and area will need support to further explore their interest and take an active role in discussions of how the project should be implemented.
 - Opposition groups, largely from outside the area, may actively seek to influence community decision-making, and community leaders will need to respond to these pressures. Communities will require support to prepare for the next phases of the siting process if they are to proceed.

- 7. Transportation routes and mode(s) need to be designed and configured taking into account social values.
 - Transportation will be spatially extensive from current interim storage sites to the repository. Regulatory matters along routes in several provinces, including New Brunswick, Quebec and Ontario, would need to be addressed. Social questions and concerns would also need to be heard and taken into account.
- 8. Environment and safety evaluations need to be aligned with community input.
 - This requires regard for input from the community and surrounding communities.
 - This requires engagement by the NWMO and input from the community and surrounding communities. This may require capacity building to enable this input, which would include Aboriginal Traditional Knowledge.
 - Input from transportation route communities will also need to be incorporated.

8.4 Partnership

The site selection process outlines a road map for decision-making, which involves many steps. Over the course of these steps, the NWMO, potentially interested communities, and surrounding communities and Aboriginal peoples reflect upon the suitability of the community and area to host the APM Project.

At this preliminary assessment phase of work, initial studies have been completed. However, more detailed studies would be required before confidence could be established that project requirements could be met in the Ignace area. A broad network of relationships would also need to be established in the area, involving the interested community, surrounding communities and Aboriginal peoples.

Through working with communities that have come forward to participate in the site selection process, and through initial outreach with surrounding communities and Aboriginal peoples, the nature and shape of the partnerships required to implement the APM Project is beginning to emerge. This project will only proceed with the involvement of the interested community, surrounding communities and potentially affected Aboriginal peoples.

The implementation of the project will not only have an effect on the local area in which it is sited, it will also have an effect on those in the surrounding area. Surrounding communities and Aboriginal peoples need to be involved in decision-making about the project and planning for its implementation should it proceed in the area. Only through working together can the project be harnessed to maximize benefits to the area, manage any pressures which may come from the project, and ensure that the project fosters the long-term well-being and sustainability of the area consistent with the area's vision for the future.

These initial studies have demonstrated it is possible to find land areas in the vicinity of Ignace that have the potential to satisfy the geoscientific factors outlined in the NWMO site selection process description and enable the project to be implemented in a way that is respectful of people and the natural environment. These potentially suitable areas include areas in the vicinity of the community on Crown land, and in territory for which Aboriginal peoples have a claim. As identified in the site selection process description (NWMO, 2010a), the NWMO has committed to respect Aboriginal rights and treaties in the siting decision, and take into account that there may be unresolved claims between Aboriginal peoples and the Crown. Furthermore,

as outlined in the NWMO Aboriginal Policy (NWMO, 2010b), the NWMO acknowledges, respects and honours that Aboriginal peoples – Indian, Inuit and Métis peoples of Canada – have unique status and rights as recognized and affirmed in s.35 of the *Constitution Act*, 1982. The NWMO is committed to respecting the Aboriginal rights and treaties of Aboriginal peoples.

8.5 The Way Forward

The Township of Ignace is one of 21 communities engaged in the site selection process to explore potential interest and suitability for hosting Canada's APM Project. Through a multi-year sequence of engagement and assessments, the NWMO will lead a gradual narrowing down of communities in the process to eventually arrive at a single preferred site in an informed, willing community.

The outcome of Phase 1 Preliminary Assessments will guide an initial phase of narrowing down of communities engaged in site selection studies. The NWMO will identify a smaller number of communities with relatively stronger potential to be suitable for the project to be the focus of Phase 2 Assessments for detailed field studies and broadened dialogue.

Several more years of detailed studies would be required before confidence could be established that project requirements could be met in any potential siting area. For those selected to continue on in the process, a broad network of relationships would also need to be established in the area, involving the interested community, surrounding communities and Aboriginal peoples. Together, the NWMO, interested communities, surrounding communities and Aboriginal peoples will reflect upon the suitability of the community and area to host the APM Project.

9. REFERENCES

References for Chapter 1

- Nuclear Waste Management Organization (NWMO). 2010. Moving Forward Together: Process for Selecting a Site for Canada's Deep Geological Repository for Used Nuclear Fuel. Toronto, Canada. (Available at www.nwmo.ca)
- Nuclear Waste Management Organization (NWMO). 2011. Preliminary Assessment of Potential Suitability Feasibility Studies. Toronto, Canada.

References for Chapter 2

SENES. 2013. Community Profile: Ignace, Ontario. July. Prepared for Nuclear Waste Management Organization (NWMO). NWMO Report APM-REP-06144-0015. Toronto, Canada.

References for Chapter 3

- Canadian Nuclear Safety Commission (CNSC). 2013. Certificate for Transport Package Design, No. CDN/2025/B(U)-96 (Rev.7.). Ottawa, Canada.
- Garamszeghy, M. 2012. Nuclear fuel waste projections in Canada 2012 update. Nuclear Waste Management Organization Report NWMO TR-2012-13. Toronto, Canada.

References for Chapter 4

- Andersson, J., H. Ahokas, J.A. Hudson, L. Koskinen, A. Luukkonen, J. Löfman, V. Keto, P. Pitkänen, J. Mattila, A. T.K. Ikonen, M. Ylä-Mella. 2007. Olkiluoto Site Description 2006. POSIVA Report 2007-03. Eurajoki, Finland.
- Bell, M. and E.P. Laine. 1985. Erosion of the Laurentide region of North America by glacial and glaciofluvial processes. Quaternary Research 23, 154-175.
- Buse, S., D. Stone, D. Lewis, D. Davis and M.A. Hamilton. 2010. U/Pb Geochronology Results for the Atikokan Mineral Development Initiative; Ontario Geological Survey, Miscellaneous Release Data 275. Sudbury, Canada.
- Brisbin, W.C., G. Young and J. Young. 2005. Geology of the Parliament Buildings 5: Geology of the Manitoba Legislative Building. Geoscience Canada <u>32(4)</u>, 177-193.
- Everitt, R.A. 1999. Experience gained from the geological characterisation of the Lac du Bonnet batholith, and comparison with other sparsely fractured granite batholiths in the Ontario portion of the Canadian Shield. OPG Report 06819-REP-01200-0069-R00. OPG. Toronto, Canada.

- Everitt, R., J. McMurry, A. Brown and C.C. Davison. 1996. Geology of the Lac du Bonnet Batholith, inside and out: AECL's Underground Research Laboratory, southeastern Manitoba. Field Excursion B-5: Guidebook. Geological Association of Canada Mineralogical Association of Canada, Joint Annual Meeting. Winnipeg, Manitoba.
- Farrow, D.G. 1996. Potential dimension stone quarry sites in the Kenora, Ignace and Rainy River areas of Northwestern Ontario. Ontario Geological Survey, Open File Report 5949. Sudbury, Canada.
- Flint, R. 1947. Glacial Geology and the Pleistocene Epoch. New York, United States.
- Frape, S.K., P. Fritz and R.H. McNutt. 1984. Water–Rock interaction and chemistry of groundwaters from the Canadian Shield. Geochimica et Cosmochimica Acta <u>48</u>, 1617–1627.
- Gascoyne, M. 1994. Isotopic and geochemical evidence for old groundwaters in a granite on the Canadian Shield. Mineralogical Magazine <u>58A</u>, 319-320.
- Gascoyne, M. 2000. Hydrogeochemistry of the Whiteshell Research Area. Ontario Power Generation, Nuclear Waste Management Division Report 06819-REP-01200-10033-R00. Toronto, Canada.
- Gascoyne, M. 2004. Hydrogeochemistry, groundwater ages and sources of salts in a granitic batholith on the Canadian Shield, southeastern Manitoba. Applied Geochemistry 19, 519-560.
- Gascoyne, M., C.C. Davison, J.D. Ross and R. Pearson. 1987. Saline groundwaters and brines in plutons in the Canadian Shield: Special Paper 33, 53-68. *In* P. Fritz and S.K.Frape (eds), Saline water and gases in crystalline rocks. St. John's, Canada.
- Golder (Golder Associates Ltd.). 2011. Initial screening for siting a deep geological repository for Canada's used nuclear fuel. The Corporation of the Township of Ignace, Ontario. Prepared for Nuclear Waste Management Organization. Golder Report 10-1152-0110(2000B). Mississauga, Canada.
- Golder (Golder Associates Ltd.). 2013. Phase 1 Geoscientific Desktop Preliminary Assessment of Potential Suitability For Siting A Deep Geological Repository For Canada's Used Nuclear Fuel. Township of Ignace, Ontario. Prepared for Nuclear Waste Management Organization (NWMO). NWMO Report APM-REP-06144-0011. Toronto, Canada.
- Hallet, B. 2011. Glacial Erosion Assessment. Nuclear Waste Management Organization Report NWMO DGR-TR-2011-18. Toronto, Canada.
- Hay, W.W., C.A. Shaw and C.N. Wold. 1989. Mass-balanced paleogeographic reconstructions. Geologishce Rundschau <u>78</u>, 207-242.
- JDMA (J.D. Mollard and Associates). 2013a. Phase 1 Geoscientific Desktop Preliminary Assessment, Terrain and Remote Sensing Study, Township of Ignace, Ontario. Prepared for Nuclear Waste Management Organization (NWMO). NWMO Report APM-REP-06144-0012. Toronto, Canada.

- JDMA (J.D. Mollard and Associates). 2013b. Phase 1 Geoscientific Desktop Preliminary Assessment, Lineament Interpretation, Township of Ignace, Ontario. Prepared for Nuclear Waste Management Organization (NWMO). NWMO Report APM-REP-06144-0014. Toronto, Canada.
- Laine, E.P. 1980. New evidence from beneath western North Atlantic for the depth of glacial erosion in Greenland and North America. Quaternary Research <u>14</u>, 188–198.
- Laine, E.P. 1982. Reply to Andrew's comment. Quaternary Research 17, 125–127.
- Ma, S., D.W. Eaton and J. Adams. 2008. Intraplate Seismicity of a Recently Deglaciated Shield Terrane: A Case Study from Northern Ontario, Canada. Bulletin of the Seismological Society of America 98(6), 2828–2848.
- McMurry, J., D.A. Dixon, J.D. Garroni, B.M. Ikeda, S. Stroes-Gascoyne, P. Baumgartner and T.W. Melnyk. 2003. Evolution of a Canadian deep geologic repository: Base scenario. Ontario Power Generation, Nuclear Waste Management Division Report 06819-REP-01200-10092-R00. Toronto, Canada.
- MNDM (Ontario Ministry of Northern Development and Mines). 2012. Mining Claims Inventory (CLAIMaps) Mining Lands Section: Ontario Mining Land Tenure Spatial Data, 2012. Accessed August 2012. Sudbury, Canada.
- MOE (Ontario Ministry of the Environment). 2012. Water Well Records. Toronto, Canada. (Retrieved from http://www.ene.gov.on.ca/environment/en/resources/collection/data_downloads/index.ht m#Well Records). Accessed June 2012.
- NRCan (Natural Resources Canada). 2012. Earthquakes Canada Website. (Retrieved from http://earthquakescanada.nrcan.gc.ca) Accessed April 26, 2012.
- NWMO (Nuclear Waste Management Organization). 2010. Moving Forward Together: Process for Selecting a Site for Canada's Deep Geological Repository for Used Nuclear Fuel. Toronto, Canada. (Available at www.nwmo.ca)
- OGS (Ontario Geological Survey). 2004 [shapefile]. Ontario Geological Survey: Mineral Deposit Inventory Version 2 (MDI2), October 2004 Release; Ontario Geological Survey. ISBN 0-7794-7002-8: last accessed August 2012. Sudbury, Canada.
- Parker, J.R. 1989. Geology, Gold Mineralization and Property Visits in the Area Investigated by the Dryden-Ignace Economic Geologist, 1984-1987. Ontario Geological Survey, Open File Report 5723. Sudbury, Canada.
- Peltier, W.R. 2002. On eustatic sea level history: Last Glacial Maximum to Holocene. Quaternary Science Reviews <u>21</u>, 377–396.
- Percival, J.A. and R.M. Easton. 2007. Geology of the Canadian Shield in Ontario: an update. Ontario Power Generation Report 06819-REP-01200-10158-R00. Toronto, Canada.

- PGW (Paterson, Grant and Watson Ltd.). 2013. Phase 1 Geoscientific Desktop Assessment, Processing and Interpretation of Geophysical Data, Township of Ignace, Ontario. Prepared for Nuclear Waste Management Organization (NWMO). NWMO Report APM-REP-06144-0013. Toronto, Canada.
- Sella, G.F., S. Stein, T.H. Dixon, M. Craymer, T.S. James, S. Mazzotti and R.K. Dokka. 2007. Observation of glacial isostatic adjustment in "stable" North America with GPS, Geophys. Res. Lett. <u>34</u>, L02306, doi:10.1029/2006GL027081.
- Shackleton, N.J., A. Berger and W.R. Peltier. 1990. An alternative astronomical calibration of the lower Pleistocene timescale based on ODP Site 677. Transactions of the Royal Society of Edinburgh: Earth Sciences <u>81</u>, 251-261.
- Singer, S.N. and C.K. Cheng. 2002. An assessment of the groundwater resources of northern Ontario, Ontario Ministry of the Environment, Environmental Monitoring and Reporting Branch. Toronto, Canada.
- Stevenson, D.R., E.T. Kozak, C.C. Davison, M. Gascoyne and R.A. Broadfoot. 1996.
 Hydrogeologic characterization of domains of sparsely fractured rock in the granitic Lac du Bonnet Batholith, Southeastern Manitoba, Canada. Atomic Energy of Canada Limited Report AECL-11558, COG-96-117. Pinawa, Canada.
- Stone, D. 2009. Geology of the Bending Lake Area, Northwestern Ontario. *In* Summary of Field Work and Other Activities 2009. Ontario Geological Survey, Open File Report 6240, 14-1 to 14-7. Sudbury, Canada.
- Stone, D. 2010. Geology of the Stormy Lake Area, Northwestern Ontario, Project Unit 09-003. In Summary of Field Work and Other Activities 2010. Ontario Geological Survey, Open File Report 6260, 13-1 to 13-12. Sudbury, Canada.
- Stone, D., B. Hellebrandt and M. Lange. 2011a. Precambrian geology of the Bending Lake area (south sheet). Ontario Geological Survey, Preliminary Map P.3623, scale 1:20 000. Sudbury, Canada.
- Stone, D., B. Hellebrandt and M. Lange. 2011b. Precambrian geology of the Bending Lake area (south sheet). Ontario Geological Survey, Preliminary Map P.3624, scale 1:20 000. Sudbury, Canada.
- Stone, D. and Hallé, J. 2005. Precambrian Geology, Bonheur Area. Ontario Geological Survey, Preliminary Map P.3401-Revised, scale 1:50 000. Sudbury, Canada.
- Stone, D. and J. Halle. 1999. Geology of the Entwine Lake and Bonheur areas, South-Central Wabigoon Subprovince. *In* Summary of Field Work and Other Activities 1999. Ontario Geological Survey, Open File Report 6000, 21-1 to 21-8. Sudbury, Canada.
- Stone, D., J. Halle and E. Chaloux. 1998. Precambrian geology, Pekagoning Lake area. Ontario Geological Survey, Preliminary Map P.3386, scale 1:50 000. Sudbury, Canada.

- Stone, D., J. Carter, J. Halle, B. Lennox and P. Pufahl. 2007a. Precambrian geology, White Otter Lake area. Ontario Geological Survey, Preliminary Map P. 3364-Revised, scale 1:50,000. Sudbury, Canada.
- Stone, D., J. Hallé, M. Lange, B. Hellebrandt and E. Chaloux. 2007b. Precambrian Geology, Ignace Area. Ontario Geological Survey, Preliminary Map P.3360 Revised, scale 1:50 000. Sudbury, Canada.
- Storey, C.C. 1986. Building and Ornamental Stone Inventory in the Districts of Kenora and Rainy River. Ontario Geological Survey, Mineral Deposits Circular 27. Sudbury, Canada.
- Szewczyk, Z.J. and G.F. West. 1976. Gravity study of an Archean granitic area northwest of Ignace, Ontario. Canadian Journal of Earth Sciences <u>13</u>, 1119-1130.
- Thurston, P.C. 1991. Geology of Ontario: Introduction. Special Volume 4, Part 1, 3-25. *In* P.C. Thurston, H.R. Williams, R.H. Sutcliffe, and G.M. Scott (eds), Geology of Ontario, Ontario Geological Survey. Toronto, Canada.
- Tomlinson, K.Y., G.M. Stott, J.A. Percival and D. Stone. 2004. Basement terrane correlations and crustal recycling in the western Superior Province: Nd isotopic character of granitoid and felsic volcanic rocks in the Wabigoon subprovince, N. Ontario, Canada. Precambrian Research 132, 245-274.
- White, W. 1972. Deep erosion by continental ice-sheets. Geological Society of America Bulletin 83, 1037–1056.

- Archer, D. and A. Ganopolski. 2005. A movable trigger: Fossil fuel CO2 and the onset of the next glaciation. Geochemistry, Geophysics, Geosystems <u>6</u>(5), 1-7.
- Atomic Energy of Canada Limited (AECL). 1994. Environmental impact statement on the concept for disposal of Canada's nuclear fuel waste. Atomic Energy of Canada Limited Report AECL-10711, COG-93-1. Chalk River, Canada.
- Berger, A. and M.F. Loutre. 2002. An exceptionally long interglacial ahead? Science <u>297</u>, 1287-1288.
- Cadman, M.D., D.A. Sutherland, G.G. Beck, D. Lepage, and A.R. Couturier, editors. 2007. Atlas of Breeding Birds of Ontario 2001–2005. Co-published by Bird Studies Canada, Environment Canada, Ontario Field Ornithologists, Ontario Ministry of Natural Resources and Ontario Nature, ISBN 978-1-896059-15-0. Toronto, Canada.
- Garisto, F., J. Avis., T. Chshyolkova, P. Gierszewski, M. Gobien, C. Kitson, T. Melnyk, J. Miller, R. Walsh and L. Wojciechowski. 2010. Glaciation scenario: Safety assessment for a used fuel geological repository. Nuclear Waste Management Organization Technical Report NWMO TR-2010-10. Toronto, Canada.

- Gierszewski, P., J. Avis, N. Calder, A. D'Andrea, F. Garisto, C. Kitson, T. Melnyk, K. Wei and L. Wojciechowski. 2004. Third Case Study Postclosure Safety Assessment. Ontario Power Generation, Nuclear Waste Management Division Report 06819-REP-01200-10109-R00. Toronto, Canada.
- Golder Associates Ltd. (Golder). 2013. Phase 1 Desktop Assessment, Environment Report, Township of Ignace, Ontario. Golder Report 12-1152-0026 (4001). Prepared for Nuclear Waste Management Organization (NWMO). NWMO Report APM-REP-06144-0010. Toronto, Canada.
- Goodwin, B.W., T.H. Andres, W.C. Hajas, D.M. LeNeveu, T.W. Melnyk, J.G. Szekely, A.G. Wikjord, D.C. Donahue, S.B. Keeling, C.I. Kitson, S.E. Oliver, K. Witzke and L. Wojciechowski. 1996. The disposal of Canada's nuclear fuel waste: A study of postclosure safety of in-room emplacement of used CANDU fuel in copper containers in permeable plutonic rock. Volume 5: Radiological Assessment. Atomic Energy of Canada Limited Report AECL-11494-5, COG-95-552-5. Chalk River, Canada.
- Holmes, A.M., Q.F. Hess, R.R. Tasker and A.J. Hanks. 1991. The Ontario Butterfly Atlas. Toronto Entomologists' Association. Toronto, Canada.
- Lawson, J. 2004. English River Forest 230 Final Plan Phase 1 (2009-2019). Ontario Ministry of Natural Resources and Abitibi Bowater Incorporated. Thunder Bay, Canada. (Retrieved from http://www.appefmp.mnr.gov.on.ca/eFMP/viewFmuPlan.do?fmu=230&fid=100074&type =CURRENT&pid=100074&sid=4313&pn=FP&ppyf=2009&ppyt=2019&ptyf=2009&ptyt=2014&phase=P1) Accessed March 2012.
- Natural Heritage Information Centre (NHIC). 2012. Ontario Ministry of Natural Resources. Peterborough, Canada. (Retrieved from http://nhic.mnr.gov.on.ca/). Accessed March 2012.
- Natural Resources Canada (NRCan). 2010. Seismic Hazard Map, Geological Survey of Canada. Ottawa, Canada. (Retrieved from http://www.earthquakescanada.nrcan.gc.ca). Accessed April 2013.
- Nuclear Waste Management Organization (NWMO). 2010. Moving Forward Together: Process for Selecting a Site for Canada's Deep Geological Repository for Used Nuclear Fuel. Toronto, Canada. (Available at www.nwmo.ca)
- Nuclear Waste Management Organization (NWMO). 2012. Adaptive Phased Management Used Fuel Repository Conceptual Design and Postclosure Safety Assessment in Crystalline Rock. Nuclear Waste Management Organization Report NWMO TR-2012-16. Toronto, Canada.
- Oldham, M.J. and W.F. Weller. 2000. Ontario Herpetofaunal Atlas. Natural Heritage Information Centre. Ontario Ministry of Natural Resources. Peterborough, Canada. (Retrieved from http://nhic.mnr.gov.on.ca/MNR/nhic/herps/ohs.html (updated 15-01-2010)). Accessed March 2012.

- Ontario Ministry of the Environment (MOE). 2012. Water Well Records. Toronto, Canada, (Retrieved from http://www.ene.gov.on.ca/environment/en/resources/collection/data_downloads/index.ht m#Well Records). Accessed March 2012.
- Ontario Ministry of Natural Resources (MNR). 2009. English River Forest-230. Peterborough, Canada. (Retrieved from http://www.appefmp.mnr.gov.on.ca/eFMP/viewFmuPlan.do?fmu=230&fid=100074&type =CURRENT&pid=100074&sid=4313&pn=FP&ppyf=2009&ppyt=2019&ptyf=2009&ptyt=2014&phase=P1) Accessed February 2011.
- Posiva. 2007. Safety assessment for a KBS-3H spent nuclear fuel repository at Olkiluoto, Summary Report. Posiva Report 2007-06. Olkiluoto, Finland.
- Royal Ontario Museum (ROM). 2012. Ontario's Biodiversity: Species at Risk. Toronto, Canada. (Retrieved from http://www.rom.on.ca/ontario/ risk.php). Accessed March 2012.
- Sills, D., V. Cheng, P. McCarthy, B. Rousseau, J. Waller, L. Elliott, J. Klaassen and H. Auld. 2012. Using tornado, lightning and population data to identify tornado prone areas in Canada. Preprints, 26th AMS Conference on Severe Local Storms. Amer. Meteorol. Soc., Paper P59. Nashville, United States.
- SKB. 2011. Long-term safety for the final repository for spent nuclear fuel at Forsmark, main report of the SR-Site project. Swedish Nuclear Fuel and Waste Management Company Technical Report SKB TR-11-01. Stockholm, Sweden.
- Statistics Canada. 2012. Census Profile. Material dated February 10, 2012. Ottawa, Canada. (Retrieved from http://www12.statcan.gc.ca/census-recensement/2011/dp-pd/prof/index.cfm?Lang=E) Accessed March 29, 2012.
- Township of Ignace. 2007. Ignace, Canada. (Retrieved from http://town.ignace.on.ca/siteengine/activepage.asp?PageID=1) Accessed February 2011.
- Watkins, L. 2011. Forest Resources of Ontario 2011. Ontario Ministry of Natural Resources. (Retrieved from http://www.mnr.gov.on.ca/stdprodconsume/groups/lr/@mnr/@forests/documents/document/stdprod_092922.pdf) Accessed March 2012.

- Association of American Railroads (AAR). 2013. AAR Circular No. OT-55-N, Recommended Railroad Operating Practices for Transportation of Hazardous Materials. August 2013. Washington, D.C., United States.
- Association of American Railroads (AAR). 2009. AAR Standard S-2043, Performance Specification For Trains Used To Carry High-Level Radioactive Material. August 2009. Washington, D.C., United States.

- Batters, S., K. Tsang and U. Stahmer. 2012. Generic transportation dose assessment. Prepared by AMEC NSS for the Nuclear Waste Management Organization. Nuclear Waste Management Organization Report NWMO TR-2012-06. Toronto, Canada.
- Canadian Nuclear Safety Commission (CNSC). 2003. Transportation Security Plans for Category I, II or III Nuclear Material. Regulatory Guide G-208. Ottawa, Canada.
- Canadian Nuclear Safety Commission (CNSC). 2009. HazMat Team Emergency Response Manual for Class 7 Transport Emergencies. INFO-0764 Rev. 2. Ottawa, Canada.
- Canadian Nuclear Safety Commission (CNSC). 2013. Certificate for Transport Package Design, No. CDN/2025/B(U)-96 (Rev.7.). CNSC File No. 30-H1-118-0. Ottawa, Canada.
- Garamszeghy, M. 2012. Nuclear fuel waste projections in Canada 2012 update. Nuclear Waste Management Organization Report NWMO TR-2012-13. Toronto, Canada.
- International Atomic Energy Agency (IAEA). 2000. Regulations for the Safe Transport of Radioactive Material, 1996 Edition (Revised) Safety Requirements. Safety Standards Series No. TS-R-1 (ST-1, Rev.). Vienna, Austria.
- Ontario Ministry of Northern Development and Mines (MNDM). 2012. Northern Highways Program, 2012 2016, ISSN 1913-4568. Sudbury, Canada.
- Ontario Ministry of Transportation (MTO). 2009. Provincial Highways Traffic Volumes 1988-2009. Highway Standards Branch. Traffic Office. Toronto, Canada.
- Public Safety Canada. 2011. An Emergency Management Framework for Canada. Second Edition. Published by Emergency Management Policy Directorate. Ottawa, Canada.
- Stahmer, U. 2009. Transport of Used Nuclear Fuel A Summary of Canadian and International Experience. Nuclear Waste Management Organization Report NWMO TR-2009-14. Toronto, Canada.
- Transport Canada. 2012. Emergency Response Guidebook. A Guidebook for First Responders During the Initial Phase of a Dangerous Goods/Hazardous Materials Transportation Incident. Ottawa, Canada.

- AECOM. 2010. A Preliminary Assessment of Illustrative Generic Community Economic Benefits from Hosting the APM Project. Toronto, Canada. (Available at http://www.nwmo.ca/uploads_managed/MediaFiles/1497_nwmosr-2010-09_preliminary_ass.pdf)
- gck Consulting. 2012. 2012 Community Sustainability Vision for the Township of Ignace. Thunder Bay, Canada.

- Lederer, J. 2009. Socioeconomic Impact Assessment. Prepared for the Ignace Citizen Encouraged Community Adjustment Committee (ICE CAP). University of Waterloo School of Architecture. Edited by Victoria Beltrano and Renderings by Heather Brown. May. Waterloo, Canada.
- Nuclear Waste Management Organization (NWMO). 2012. Description of Canada's Repository for Used Nuclear Fuel and Centre of Expertise. Toronto, Canada. (Available at http://www.nwmo.ca/brochures)
- Nuclear Waste Management Organization (NWMO). 2011. Preliminary Assessment of Potential Suitability Feasibility Studies. Draft for Discussion with Communities Involved in the Site Selection Process. Toronto. Canada.
- Nuclear Waste Management Organization (NWMO). 2010a. Moving Forward Together: Process for Selecting a Site for Canada's Deep Geological Repository for Used Nuclear Fuel. Toronto, Canada. (Available at www.nwmo.ca)
- Nuclear Waste Management Organization (NWMO) 2010b. NWMO Aboriginal Policy. Toronto, Canada. (Available at http://www.nwmo.ca/uploads_managed/MediaFiles/1513_nwmo_aboriginalpolicy-2010en.pdf)
- SENES. 2013a. Community Profile: Ignace, Ontario. July. Prepared for Nuclear Waste Management Organization (NWMO). NWMO Report APM-REP-06144-0015. Toronto, Canada.
- SENES. 2013b. Community Well-Being Assessment, Ignace, Ontario. October. Prepared for Nuclear Waste Management Organization (NWMO). NWMO Report APM-REP-06144-0016. Toronto, Canada.

Township of Ignace. Township of Ignace Strategic Plan 2009-2012. Ignace, Canada.

- Nuclear Waste Management Organization (NWMO). 2010a. Moving Forward Together: Process for Selecting a Site for Canada's Deep Geological Repository for Used Nuclear Fuel. Toronto, Canada. (Available at www.nwmo.ca)
- Nuclear Waste Management Organization (NWMO) 2010b. NWMO Aboriginal Policy. Toronto, Canada. (Available at http://www.nwmo.ca/uploads_managed/MediaFiles/1513_nwmo_aboriginalpolicy-2010en.pdf)

10. GLOSSARY

PRELIMINARY ASSESSMENT OF ENGINEERING

Backfill – The material used to refill excavated portions of a repository (drifts, disposal rooms or boreholes) during and after waste has been emplaced.

Barrier – A physical obstruction that prevents or delays the movement of radionuclides or other material between components in a system, for example a waste repository. In general, a barrier can be an engineered barrier which is constructed or a natural (or geological) barrier.

Bentonite – Soft light-coloured clay formed by chemical alteration of volcanic ash. It is composed essentially of montmorillonite and related minerals of the smectite group. Bentonite is used as backfill and buffer material in repositories.

Borehole – A cylindrical excavation, made by a drilling device. Boreholes are drilled during site investigation and testing and are also used for waste emplacement in repositories and monitoring.

CANDU – Canada deuterium uranium.

Limited access area – A designated area containing a nuclear facility and nuclear material to which access is limited and controlled for physical protection purposes.

Lithostatic pressure – Pressure due to the weight of overlying rock and/or soil and water.

Nuclear security protected area – A designated area within a nuclear facility to which access is restricted, controlled and guarded for security and physical protection purposes (i.e., an area that contains the used nuclear fuel).

Protected area – An area inside a limited access area containing Category I or II nuclear material and/or sabotage targets surrounded by a physical barrier with additional physical protection measures.

Repository – A nuclear facility where waste is emplaced for disposal.

Repository, geological – A facility for disposal of radioactive waste located underground (usually several hundred metres or more below the surface) in a geological formation to provide long-term isolation of radionuclides from the biosphere.

Used fuel – Irradiated fuel bundles removed from a commercial or research nuclear fission reactor. (Adapted from the *Nuclear Fuel Waste Act.*)

PRELIMINARY ASSESSMENT OF GEOSCIENTIFIC SUITABILITY

Aeromagnetic data – Data gathered by measuring the Earth's magnetic field using an airborne magnetometer.

Aquifer – A geological unit or structure that is sufficiently porous and permeable to store, transmit, and yield significant or economic quantities of groundwater to wells and springs. A confined aquifer is bound by low permeability formations such that it is under pressure. An unconfined aquifer is one whose upper groundwater surface (water table) is at atmospheric pressure.

Archean – Of or belonging to the earlier of the two divisions of Precambrian time, from approximately 4 to 2.5 billion years ago.

Basement – All deformed crystalline (igneous and metamorphic) rocks underlying variably deformed rocks of volcanic and metasedimentary origin in an area.

Batholith – A large intrusive body having an areal extent of 100 square kilometres or more.

Bedrock – Consolidated rock that underlies soil or other unconsolidated material.

Brittle – The physical response in which a rock breaks along a surface under an applied stress at relatively low pressure and temperature, and usually results in formation of fractures and joints.

Brittle lineament – An interpreted linear trace on remote sensing and geophysical data where the bedrock has undergone brittle deformation. These features are inferred to represent fractures, faults and brittle-ductile shear zones.

Canadian Shield – A large plateau that occupies most of eastern and central Canada and consists of exposed Precambrian basement rocks in a stable craton. It is surrounded by younger sedimentary rocks.

Craton – A large portion of a continental plate that has remained relatively tectonically stable since the Precambrian Era.

Crystalline rock – A rock of igneous or metamorphic origin consisting wholly of mineral crystals.

Deformation – Any process of folding, faulting, shearing, or fabric development undergone by a rock as a result of Earth stresses; or the change in geometry of a body of rock as a consequence of Earth stresses.

Diffusion – Random movement of both ions and molecules in water from areas of higher concentration to areas of lower concentration.

Discretionary occurrence – An occurrence that does not meet any of the defined criteria of an occurrence as established by Ontario Mineral Deposit Inventory (MDI) database.

Ductile – Deformation without fracturing of the internal structure of a rock in response to stress. Ductile deformation usually occurs at several kilometres deep in the ground where high pressures are combined with high temperatures and low strain rates.

Ductile lineament – An interpreted curvilinear trace on remote sensing and geophysical data where the bedrock has undergone ductile deformation.

Dyke – A planar injection of magmatic or sedimentary material that cuts across the preexisting fabric of a rock. Dykes can be formed by the filling of a crack/fissure from above, below, or laterally by forcible injection, or intrusion.

Dyke lineament – An interpreted linear feature on geophysical data inferred to be a dyke.

Dyke swarm – A concentration of vertical to subvertical dykes radiating around a central intrusion, or aligned parallel to subparallel over a large region of land.

Erosion – The process by which the surface of the Earth is worn away by the action of water, wind, or ice movement. The erosive process operates by the combined action of weathering and transportation, where first rocks are broken down (weathering), and then the smaller pieces are carried away (transportation).

Fault – A fracture or a zone of fractures that occurs as a result of brittle deformation and within which there is relative displacement of the fracture surfaces.

Fault zone – A region, from metres to kilometres in width, which is bounded by major faults, and within which smaller faults may be arranged variably or systematically.

Felsic – Term to describe an igneous or metamorphic rock having abundant light-coloured minerals, including, for example, quartz and feldspar.

Fracture – A break in the rock mass, including cracks, joints, faults, and bedding partings.

Geomechanics – A branch of Geology that embraces the fundamentals of structural geology and knowledge of the response of natural materials to deformation.

Gneiss – A banded rock formed by regional metamorphism, in which bands result from the separation of dark-coloured minerals (e.g., biotite, hornblende, pyroxenes) and the light-coloured minerals (e.g., quartz, feldspars).

Granite – A plutonic rock in which quartz constitutes 20 to 60 per cent of the felsic component, and in which the alkali feldspar/total feldspar ratio is restricted to the range of 35 to 90 per cent.

Granodiorite – Plutonic rock in which quartz constitutes 20 to 60 per cent of the felsic component, and in which the alkali feldspar/total feldspar ratio is restricted to the range of 10 to 35 per cent.

Gravity data – Data gathered by measuring variations in the Earth's gravitational field caused by differences in the density of subsurface rocks.

Greenstone belt – Group of mainly Archean aged metavolcanic rocks with lesser amounts of metasedimentary rocks, that are intruded by large granitic intrusions. Many mineral deposits of copper, nickel, iron, chrome, and gold, among others, occur in greenstone belts.

Homogenous – A volume of rock that exhibits spatial uniformity of its physical properties (e.g., lithology, porosity).

Hydraulic conductivity – Ease with which water can move through a volume of rock, and is measured in unit length (e.g., metres) per unit time (e.g., seconds).

Hydrogeochemistry – Branch of Geochemistry that studies the chemical characteristics of ground and surface waters and their interaction with the rock environment of an area.

Hydrogeology – Branch of Geology that studies the movement and characteristics of subsurface waters.

Igneous rock – A rock that solidified from molten or partly molten material (i.e., from magma).

In-situ stress – The current state of stresses in a rock mass/region, representing the magnitude of, and direction in which, the rock is being compressed due to crustal movement.

Intrusion – Igneous rock emplaced as magma in a pre-existing rock volume.

Isostatic rebound – Rise of land masses that were depressed by the huge weight of ice sheets.

Lineament – An interpreted linear trace that can be observed on remote sensing and geophysical data and that may represent geological structures (e.g., fractures). Lineaments were classified as brittle, dyke or ductile.

Lithology – Set of physical characteristics of a rock, including colour, grain size, and mineralogy.

Metamorphic rock – A rock derived from pre-existing rocks by mineralogical, chemical or structural changes in response to marked changes in temperature, pressure, shearing stress, or chemical environment.

Metasedimentary (rock) – Sedimentary rock that has been subjected to metamorphic processes, which resulted in alterations to the original mineral composition of the rock.

Metavolcanic (rock) – Volcanic rock that has been subjected to metamorphic processes, which resulted in alterations to the original mineral composition of the rock.

Neotectonics – Neotectonics refers to deformations, stresses and displacements in the Earth's crust of recent age or which are still occurring.

Occurrence – Evidence of mineralization present within a surface rock sample (channel or grab) and/or isolated diamond-drill intersection(s) that may or may not have the potential to be exploited. At least one sample must meet the minimum requirements for a mineral occurrence. This definition forms the basis of an occurrence used in the Mineral Deposit Inventory database maintained by the Ontario Geological Survey (OGS).

Overburden – The silt, sand, gravel, or other unconsolidated material overlying the bedrock surface, either by having been transported or formed in place.

Paleo- - Prefix used when referring to something "ancient" or "old."

Paleohydrogeology – Branch of Hydrogeology concerned with the study of ancient hydrologic processes, regimes and associated hydrologic features preserved in the rock.

Pluton – A deep-seated igneous intrusion of small surface area.

Plutonic – Pertaining to an igneous rock or an intrusion formed at great depth.

Quaternary – Period of time of the Earth extending from approximately 2.6 million years ago until present time.

Sedimentary rock – Rock formed by the accumulation of layers of clastic and organic material or precipitated salts.

Seismology – The study of seismic waves from earthquakes to investigate the structure and processes within the Earth.

Shear zone – A zone of strong deformation that may exhibit brittle and/or ductile characteristics, surrounded by rocks that are less deformed.

Subprovince (geologic) – A fault-bounded, medium- to large-scale region characterized by similar rock types, structural style, isotopic age, metamorphic grade, and mineral deposits.

Tectonics – The study of the interplay between the plates that make up the outer part of the Earth, which usually results in earthquakes, creation of mountains, and fault movement, among others.

Terrain – An area of ground with a particular physical character.

Thermal conductivity – Ease with which heat can move through a volume of rock, and is measured in unit energy (e.g., Watt) per unit distance (metre) and unit temperature (Kelvin).

Tonalite – Plutonic rock in which quartz constitutes 20 to 60 per cent of the felsic component, and in which the alkali feldspar/total feldspar ratio is restricted to the range of 0 to 10 per cent.

Total Dissolved Solids – The quantity of dissolved material in a sample of water.

PRELIMINARY ASSESSMENT OF ENVIRONMENT AND SAFETY

masi – metres above sea level.

ANSI – Area of Natural and Scientific Interest – An official designation by the Province of Ontario applied to areas of land and water that represent significant geological (earth science) and biological (life science) features.

Crown leased land – Crown land acquired by the Ministry of Natural Resources for reasons based on ecological sustainability, including ecosystem health, the protection of natural and cultural assets, recreation, and/or the protection of people and property.

Crown land – Non-Freehold Dispositions Public – Crown land that is a tenure holding, usually for a set term and a specific purpose (e.g., Lease, Licence of Occupation, Land Use Permit, Beach Management Agreement and Easement), excluding permanent disposition in the form of a patent.

Crown land – Unpatented Public Land – Crown land that has never been granted or sold by the Crown to people or organizations for their private use and is under the mandate or management of the Ministry of Natural Resources.

Crown reserves – Crown lands that have been withdrawn from dispositioning under Section 21 of the *Crown Minerals Act*.

Safety case – An integrated collection of arguments and evidence to demonstrate the safety of a facility. It includes a Safety Assessment, complemented by additional arguments and evidence in order to provide confidence in the long-term safety of the facility.

Postclosure – The period of time following closure of a repository, after the shafts have been sealed and surface facilities have been decommissioned.

PRELIMINARY ASSESSMENT OF TRANSPORTATION

Designated Licensing Authority – The position designated as being accountable to manage the regulatory interface with the Canadian Nuclear Safety Commission (CNSC) (any verbal or written exchange of information with a representative of the CNSC).

Role – A set of duties, responsibilities and accountabilities, usually associated with a particular job. Roles generally define who does what.

Testing – Performed to demonstrate that a structure, system, equipment, component or software meets specified requirements, or to substantiate the predicted performance.

PRELIMINARY SOCIAL, ECONOMIC AND CULTURAL ASSESSMENT

Community well-being – In the NWMO site selection process, community well-being is defined by the community to reflect its long-term vision, goals and objectives. Although there is no single definition, communities often include in their consideration elements relating to such things as economic health, the environment, safety and security, spiritual dimensions, social conditions, and enhancing opportunities for people and communities. The NWMO has adopted a Sustainable Livelihoods framework to encourage broad reflection and discussion by the community, inclusion of multiple perspectives, community leadership in the discussion, and establishment of a broad foundation for the assessment. The framework is expected to evolve over time as dialogue and reflection continue.