

## Phase 1 Desktop Assessment, Environment Report

**TOWNSHIP OF NIPIGON, ONTARIO** 



APM-REP-06144-0066 OCTOBER 2014 This report has been prepared under contract to the NWMO. The report has been reviewed by the NWMO, but the views and conclusions are those of the authors and do not necessarily represent those of the NWMO.

All copyright and intellectual property rights belong to the NWMO.

For more information, please contact:

Nuclear Waste Management Organization
22 St. Clair Avenue East, Sixth Floor
Toronto, Ontario M4T 2S3 Canada
Tel 416.934.9814
Toll Free 1.866.249.6966
Email contactus@nwmo.ca
www.nwmo.ca



#### PHASE 1 DESKTOP ASSESSMENT

# **Environment Report - Township** of Nipigon, Ontario

#### Submitted to:

Nuclear Waste Management Organization 22 St. Clair Avenue East, 6th Floor Toronto, Ontario M4T 2S3

**Report No:** 12-1152-0026 (4100) (4106)

APM-REP-06144-0066

Distribution:

pdf Copy - NWMO

pdf Copy - Golder Associates Ltd.









## **Table of Contents**

22

1.0	INTRO	DUCTION	1
2.0	COMM	IUNITIES AND INFRASTRUCTURE	3
	2.1	Communities	3
	2.2	Infrastructure	3
	2.3	Protected Areas	4
	2.3.1	Parks and Reserves	4
	2.3.2	Heritage Sites	4
	2.4	Land Use	5
3.0	DESCI	RIPTION OF THE ENVIRONMENT	7
	3.1	Physiography	7
	3.2	Geology	7
	3.2.1	Bedrock Geology	7
	3.2.2	Quaternary Geology	8
	3.3	Natural Environment	8
	3.3.1	Natural Environment Overview	8
	3.3.2	Natural Areas	8
	3.3.3	Terrestrial Features and Wildlife	9
	3.3.4	Aquatic Features and Fish	9
	3.3.5	Endangered, Threatened and Special Concern Species	10
	3.3.6	Aboriginal Interests and Traditional Knowledge	12
	3.4	Background Environmental Conditions	12
	3.4.1	Air Quality	12
	3.4.2	Background Radiation	13
	3.4.3	Soil Quality	13
	3.4.4	Water Quality	13
	3.4.5	Lake Sediment Chemistry	14
	3.4.6	Potential Sources of Pollutants	14





	3.5	Surface Water Hydrology	15
	3.6	Groundwater and Wells	15
	3.6.1	Overburden Aquifers	15
	3.6.2	Bedrock Aquifers	16
	3.7	Climate and Meteorology	16
	3.7.1	Temperature	16
	3.7.2	Precipitation	17
	3.7.3	Wind	17
	3.8	Natural Hazards	17
	3.8.1	Earthquakes and Seismicity	17
	3.8.2	Tornadoes and Hurricanes	17
	3.8.3	Drought and Flooding	18
	3.8.4	Snow and Ice	18
	3.8.5	Forest Fires and Lightning	18
	3.8.6	Landslides and Tsunamis	18
4.0	SUMN	IARY	19
5.0	REFEI	RENCES	23
TAB	LES		
Tabl	e 1: Pop	oulation Statistics for the Nipigon Area	3
Tabl	e 2: Pot	ential Endangered, Threatened and Special Concern Species in the Nipigon Area	10
Tabl	e 3: NP	RI Regional Sources of Air Emissions	12
Tabl	e 4: Re	gistered Landfills in the Nipigon Area	14
Tahl	e 5: Wa	ter Well Record Summary for the Nipigon Area	15
iabi			

#### **FIGURES**

Figure 1: Nipigon and Surrounding Lands

Figure 2: Satellite Imagery of the Nipigon Area

Figure 3: Nipigon Area Land Ownership

Figure 4: Nipigon – Parks and Protected Lands





- Figure 5: Forest Management Units of the Nipigon Area
- Figure 6: Quaternary Geology of the Nipigon Area
- Figure 7: Bedrock Geology of the Nipigon Area
- Figure 8: Digital Elevation Model (DEM) of the Nipigon Area
- Figure 9: Nipigon Terrestrial Ecology
- Figure 10: Nipigon Aquatic Ecology
- Figure 11: Nipigon Background Radiation Levels
- Figure 12: Nipigon Surface Water Drainage and Water Wells
- Figure 13: Thunder Bay 1971-2000 Temperature Data Summary
- Figure 14: Thunder Bay 1971-2000 Precipitation Data Summary









#### 1.0 INTRODUCTION

The Township of Nipigon in northwestern Ontario expressed interest in continuing to learn more about a facility to manage Canada's Used Nuclear Fuel through the Nuclear Waste Management Organization's (NWMO) Adaptive Phased Management Site Selection Process (NWMO, 2010). This process is seeking to find a site for a deep geological repository that will provide safe long-term containment and isolation of used nuclear fuel within an informed and willing host community. The process is presently at an early stage.

Part of the process is focussed on determining if there are environmental features that would preclude the potential for a facility to be constructed and operated in the vicinity of Nipigon. To this end, this report provides a general description of the environment in the Township of Nipigon and surrounding area. It is complemented by reports prepared in parallel which characterize the geoscientific conditions and community well-being profile of this area. These reports are summarized, with other information, in an integrated Preliminary Assessment Report.

This report is not an environmental assessment. Its purpose is to provide a high level description of the current human and natural environment based on readily available sources of data. Additional detailed information for specific locations would be sought at subsequent phases of the work.

The Nipigon area here is the same as that used for the Phase 1 Geoscientific Desktop Assessment for Nipigon. This area is shown on Figure 1, and includes the Township of Nipigon and surrounding area.











#### 2.0 COMMUNITIES AND INFRASTRUCTURE

#### 2.1 Communities

The Township of Nipigon is 115 km<sup>2</sup> in size<sup>1</sup> and is located on the western shore of Lake Superior's Nipigon Bay, approximately 120 km northeast of Thunder Bay. The Town of Nipigon is shown on Figure 1, immediately south of Highway 17 (Trans-Canada Highway). Figure 2 presents satellite imagery for the area taken in 2006. Table 1 summarizes the total population and population density for the Township of Nipigon and District of Thunder Bay.

**Table 1: Population Statistics for the Nipigon Area** 

Political Boundary	Population	Population Density per km <sup>2</sup>			
Township of Nipigon	1,631	14.9			
District of Thunder Bay	146,057	1.4			

Source: 2011 Census of Population (Statistics Canada, 2013)

The Township of Nipigon maintains a municipal government (MMAH, 2009). Land ownership within the Nipigon area, including areas of Crown land<sup>2</sup>, Crown Reserve<sup>3</sup> lands, parks and reserves and private lands, is shown on Figure 3. Figure 3 shows areas of private land, including much of the eastern half of the Township of Nipigon.

There are a number of First Nation and Métis communities and organizations in the Nipigon area including the following First Nations: Animbiigoo Zaagi'gan Anish (Lake Nipigon Ojibway) First Nation, Biinjitiwaabik Zaaging Anishnabek (Rocky Bay) First Nation, Bingwi Neyaashi Anishinaabek (Sand Point) First Nation, Fort William First Nation, Kiashke Zaaging Anishinaabek (Gull Bay) First Nation, Opwaaganisining (Red Rock Band / Lake Helen) First Nation and Whitesand First Nation. Métis Councils in the area include the Greenstone Métis Council (Geraldton and Area), the Superior North Shore Métis Council and the Thunder Bay Métis Council.

Further information on Nipigon and its surrounding communities, including First Nations and Métis communities, is provided in the Community Well Being profile report for Nipigon.

#### 2.2 Infrastructure

Figure 1 shows the location of the primary infrastructure corridors in the Nipigon area. The main transportation routes include the Trans-Canada Highway (Highway 17), which passes along the shore of Lake Superior, and Highway 11, which runs south to north from Highway 17 along the eastern shore of Helen Lake, passing through the Lake Helen Indian Reserve. Highway 585 also runs north to south, west of Nipigon Bay and the Nipigon River. Local logging roads cover much of the Nipigon area. A Canadian Pacific (CP) rail corridor line passes through the Nipigon area, approximately parallel to Highway 17 to Nipigon and then south towards Red Rock.

There are two hydroelectric generating stations within the Nipigon area: the Cameron Falls and Alexander stations (OPG, 2005). A number of electrical transmission lines pass through the Nipigon area including a 230 kV transmission line, running from west to east in the southern part of the Nipigon area, roughly following the



<sup>1</sup> Area calculated using Geographic Information System (GIS) municipal boundaries from the Ministry of Municipal Affairs and Housing (MMAH, 2009)

<sup>&</sup>lt;sup>2</sup> Crown land is divided on the Figure into Crown Acquired Land, Non-freehold Disposition Public and Unpatented Public Land. Crown Acquired land is acquired by the municipality presumably for some sort of future development. Non-freehold Dispositions Public are a tenure holding, usually for a set term and a specific purpose (e.g., Lease, Licence of Occupation, Land Use Permit, Beach Management Agreement and Easement), excluding permanent disposition in the form of a patent. Unpatented Public Land is generally land that has never been granted or sold by the Crown to people or organizations for their private use and are under the mandate or management of the MNR.

<sup>&</sup>lt;sup>3</sup> Crown Reserves are Crown lands that have been withdrawn from dispositioning under Section 21 of the Crown Minerals Act.

## **V**

#### **ENVIRONMENT REPORT - TOWNSHIP OF NIPIGON, ONTARIO**

Trans-Canada Highway and a network of 115 kV lines. There are no airports in the Nipigon area. There are two natural gas pipelines in the Nipigon area. The north-south pipeline runs west of Lake Helen and Nipigon Bay. An east-west pipeline branches off the north-south line to the west of Polly Lake (NRCan, 2009a). There is one operating landfill (MOE, 2013a) and a wastewater treatment plant within the Nipigon area.

#### 2.3 Protected Areas

#### 2.3.1 Parks and Reserves

There are two provincial parks, four conservation reserves and two forest reserves in the Nipigon area. Figure 4 shows the location of these eight protected areas. There is also one proposed national park, the Lake Superior National Marine Conservation Area, including the lakebed, overlying waters and some islands in Lake Superior that are partially located within the Nipigon area (Government of Canada, 2014). The Black Sturgeon River Provincial Park, partially located within the Nipigon area, covers 237 km² and is located along the Black Sturgeon River to the west of the Township of Nipigon. It is classed as a waterway park, which is used for angling, hunting and canoeing (MNR, 2013a). The Ruby Lake Provincial Park is located along the north shore of Nipigon Bay and covers an area of 27 km²; it is classed as a natural environment park and contains extensive hiking trails, wetlands and extensive cliff environments with ravines (MNR, 2013a).

Conservation and forest reserves are lands set aside by the government (municipal, provincial or federal) to protect ecosystems that are representative of a natural region, protect significant elements of natural and cultural heritage, and maintain biodiversity. The four conservation reserves in the Nipigon area are the Nipigon River Conservation Reserve, the Kama Cliffs Conservation Reserve, the Seahorse Lake Conservation Reserve and the proposed Lake Superior Archipelago Conservation Reserve (MNR, 2013a). The Nipigon River Conservation Reserve is located in the north-central part of the Nipigon area, along the Nipigon River, covering an area of about 27 km²; it is an important recreational waterway and is also developed for hydroelectric generation. The Kama Cliffs Conservation Reserve is located 18 km east of the Town of Nipigon along the north shore of Lake Superior. It covers an area of 37 km² and its most prominent feature is the vertical bedrock exposure with heights exceeding 200 m. There is also a small Forest Reserve located within this Conservation Reserve. The Seahorse Lake Conservation Reserve is located 30 km northeast of the Town of Nipigon in an isolated area accessible only by aircraft. It covers an area of 6.6 km² and contains lakes designated for lake trout (Salvelinus namaycush) management (MNR, 2013a). One of the islands of the proposed Lake Superior Archipelago Conservation Reserve is also located in the Nipigon area. The second Forest Reserve in the Nipigon area is located within the Ruby Lake Provincial Park (MNR, 2013a).

The Nipigon Bay Remedial Action Plan (RAP) area, including Nipigon Bay and Helen Lake is also partially located in the Nipigon area. The RAP was established in 1987 by Environment Canada, the Ontario Ministry of the Environment (MOE) and the Ontario Ministry of Natural Resources (MNR) to address water quality issues in the area (NSLSRAP, 2014).

#### 2.3.2 Heritage Sites

The cultural heritage screening examined known archaeological and historic sites in the Nipigon area, using the Ontario Archaeological Sites Database, the Ontario Heritage Trust Database, the Parks Canada Database and the National Historic sites Database. There are seven known archaeological sites in the Nipigon area (von Bitter, 2013). There is one provincially designated historic site (OHT, 2013) and a series of federally identified trading posts within the Nipigon area (MTCS, 2013; Parks Canada, 2013; Voorhis, 1930).





Of the seven archaeological sites, two contain no information about the nature of the site recorded (time period or cultural affiliations are not provided), three are identified as pre-contact (prior to European arrival) Aboriginal sites and the remaining two are historic Euro-Canadian sites. Of the three pre-contact Aboriginal sites, two have been identified as pre-contact Aboriginal findspots. The other site is a pictograph. The historic Euro-Canadian sites include a Hudson's Bay Company post and the remains of a railway lodge.

A search for Provincial Historic Sites through the Ontario Heritage Trust resulted in one location where a plaque has been placed to commemorate a historic event of provincial significance within the Nipigon area. This plaque is located at the Nipigon River lookout along Highway 11/17, commemorating the Jesuit Mission to the Nipissings in 1667 (OHT, 2013). A search for National Historic Sites in the Nipigon area determined that there are a series of French trading posts from the mid to late 17<sup>th</sup> century along the Nipigon River (MTCS, 2013; Parks Canada, 2013; Voorhis, 1930). They were designated in 1944 but there are no plaques commemorating these posts and there is no current mapping showing the location of these posts.

Archaeological potential is established by determining the likelihood that archaeological resources may be present on a subject property. In archaeological potential modeling, a distance to water criterion of 300 m is generally employed for water sources, including lakeshores, rivers and large creeks (Government of Ontario, 2011). The potential for archaeological and historical sites along the Nipigon River and its associated tributaries as well as Nipigon Bay and Helen Lake is considered to be high as these water sources were used as part of a major transportation route for both Aboriginal and Euro-Canadian people. The presence of local heritage sites would need to be further confirmed in discussion with the community and First Nation and Métis communities and organizations in the area.

#### 2.4 Land Use

Land use described in this section refers to commercial land use such as forestry, mining, trapping and agriculture, but not recreation or Aboriginal spiritual use.

Forestry is a major industry in the Nipigon area, with forested areas supporting commercial timber harvesting, although recent commodity pricing has had a negative impact on this industry. Forest Management Units<sup>4</sup> (FMU) in the Nipigon area are shown on Figure 5 (MNR, 2013b). The northern and eastern parts of the Nipigon area are located within the Lake Nipigon Forest (FMU 815). A southern strip of the Nipigon area, including the Township of Nipigon, is located within the Lakehead Forest (FMU 796). The northwest corner of the Nipigon area is located within the Black Spruce Forest (FMU 035). The Lake Nipigon Forest, managed by Lake Nipigon Forest Management Inc. (LNFMI), is 1,598,368 ha in total size, of which 85% is productive forest (GFMI, 2011). The Lakehead Forest is managed by Greenmantle Forest Inc. (GFI) (GFI, 2012). The Black Spruce Forest, managed by AbiBow Canada Inc. (AbiBow), is 1,339,940 ha in total size, of which 75% is productive forest (AbiBow, 2011). In total, the Nipigon area contains 117,001 ha of woodlands, which is 86% of the land coverage (LIO, 2013).

Within forested areas, such as those of the Nipigon area, there is a risk of forest fires. The four locations where forest fires have affected an area of greater than 200 ha within the Nipigon area between 1976 and 2010 are shown on Figure 5.

<sup>&</sup>lt;sup>4</sup> Ontario's Crown forest is divided into geographic planning areas, known as Forest Management Units. Most of these units are managed by individual forest companies who carry out various activities which are subject to the Ontario Ministry of Natural Resources (MNR) regulations and approvals. Activities include forest management planning, harvest, forest renewal, access road construction, monitoring and reporting.





There are currently no active mines in the Nipigon area, but this region of Ontario has a long history of mining and mineral exploration, which continues today. Further, there is no record of past metallic mineral production in the Nipigon area. A few mineral occurrences have been identified within the area, but their economic potential has not been proven.

Known non-metallic mineral resources within the Nipigon area include sand, gravel and stone. As shown on Figure 6, there are a number of small-scale sand and gravel pits in the area, primarily located in glaciofluvial and coarse-grained glacial lacustrine deposits. Quarrying for stone has been carried out in the Nipigon area, including at the Nipigon River Marble Quarry, shown on Figure 7.

Water from the Nipigon River has been used to produce electricity since 1924 (OPG, 2005). As shown on Figure 3, there are two hydroelectric generating stations (Cameron Falls and Alexander stations) located within the Nipigon area. These are owned and operated by Ontario Power Generation (OPG).

As noted in Section 3.3, other land uses include hunting and trapping. While the Township of Nipigon's draft official plan includes agriculture as a permitted land use in rural areas (MHBC, 2013), agriculture is not a major land use.







#### 3.0 DESCRIPTION OF THE ENVIRONMENT

#### 3.1 **Physiography**

The Nipigon area lies in the Port Arthur Hills physiographic region of the Canadian Shield bedrock, which consists of ridges and cuestas produced by the underlying folded sequence of Proterozoic diabase sills and sedimentary rocks, with the flat-lying diabase sills on the hilltops responsible for shielding the underlying weaker rocks from erosion. The rocks in this region are frequently crosscut by fractures and faults (Thurston, 1991). Within this area, bedrock is typically either exposed at surface or shallowly covered with Quaternary<sup>5</sup> glacial deposits or post-glacial organic soils (Thurston, 1991). In the Nipigon area, land surface elevations range from an elevation of 583 metres above sea level (masl) in the southeast in Kama Cliffs to a low of about 183 masl along the shore of Lake Superior. Some of the most prominent topographic features in the Nipigon area include the Black Sturgeon River canyon, and the Kama Cliffs along the Jackpine River, with cliff faces greater than 200 m in height.

Figure 8 presents the topography of the Nipigon area as a digital elevation model (DEM).

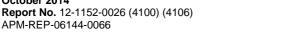
#### 3.2 Geology

#### 3.2.1 **Bedrock Geology**

The bedrock geology of the Nipigon area is shown on Figure 7. There are five distinct geologic units in the Nipigon area: metasedimentary rocks of the Quetico Subprovince, sedimentary rocks of the Sibley Group, Nipigon diabase sills, small granitic intrusive bodies and the ultramafic Hele intrusion. Geologically, the Township of Nipigon is located on the boundary between metasedimentary rocks of the Quetico Subprovince of the Superior Province and the sedimentary rocks of the Sibley Group of the Southern Province of the Canadian Shield. The Canadian Shield consists of 3 to 2.6 billion year old rocks that form the core of the North American continent. The Superior Province has been divided into various subprovinces, based on lithology, age, genesis and metamorphism and covers an area of approximately 1,500,000 km<sup>2</sup>, stretching from northern Quebec, through northern Ontario, eastern Manitoba and extending into South Dakota. The younger Proterozoic Southern Province borders the Superior Province on the south from the Sudbury area through to Thunder Bay (Thurston, 1991).

Archean metasedimentary rocks and migmatites of the Quetico Subprovince comprise the bedrock surface over the majority of the Nipigon area east of the Black Sturgeon River Fault Zone. The western and southern portions of the Nipigon area (west and south of the Black Sturgeon River Fault Zone) the sedimentary rocks of the Sibley Group lie unconformably on top of the metasedimentary rocks of the Quetico Subprovince. A number of small granitic intrusive bodies occur along the western boundary of the Nipigon area. These include elongate or lensoid bodies mapped as massive granodiorite to granite located in the west central portion of the area and further to the northwest along the east side of the Black Sturgeon River fault within the Quetico Subprovince. In a number of places in the Nipigon area there are localized outcrops of mafic intrusions, diabase sills and dykes, including the Nipigon sill complex, which intrude and overlie both Archean metasedimentary rocks and the Mesoproterozoic sedimentary rocks of the Sibley Group. Nipigon sills occur at surface along the southern and western margins of the Nipigon area. Immediately west of the Black Sturgeon River fault zone, approximately 1 km southwest of the Township of Nipigon, is the ultramafic Hele intrusion. Other major mapped fault zones

<sup>&</sup>lt;sup>5</sup> Quaternary refers to the last 2.6 million years of Earth's history.







include the Gravel River fault located just beyond the southwest corner of the Nipigon area and the northeast-trending Jackpine River fault located in the eastern part of the Nipigon area. There is also an unnamed fault located to the east of Mound Lake.

#### 3.2.2 Quaternary Geology

The Quaternary geology of the Nipigon area is shown on Figure 6. The Quaternary deposits in the Nipigon area include tills, glaciofluvial sands and glaciolacustrine sediments laid down during the late Pleistocene Wisconsinan glaciations, as well as more recent fluvial and organic deposits (Barnett, 1992). Most of the area is mapped as bedrock terrain with either exposed outcrop or a thin mantle of unconsolidated material. Glaciofluvial deposits of sand and gravel occur in areas within the Township of Nipigon and north along the Nipigon River, as well as along the Black Sturgeon River and the southern portion of the Jackpine River. Fine textured glaciolacustrine deposits of silt and clay occur along Highway 17 east of Nipigon, in the north-central and southwestern parts of the Nipigon area. There are a few pockets of till in the Nipigon area in the northeast between Meat Axe Lake and Cull Lake in the northwest along Scooper Creek and in the southwest around Fog Lake and to the south.

#### 3.3 Natural Environment

#### 3.3.1 Natural Environment Overview

The Nipigon area is located along Highways 11 and 17, south of Lake Nipigon, but including a small portion of the north shore of Lake Superior, Ontario. The town of Nipigon has a long history of trade due to its position on the north shore of Lake Superior dating back to the first lease of the Nipigon District to the company of 100 Associates for Fur Trade in 1665 (Township of Nipigon, 2013). The Nipigon area is depicted on Figure 1. The Nipigon area includes a variety of small inland lakes and large water bodies connected to Lake Superior. Forested areas support commercial timber harvesting, although recent commodity prices have had a negative impact on this industry. The natural environment associated with the Nipigon area contains an abundance of plant and animal communities, some of which have special status or designations. The following sections describe the protected natural areas, and terrestrial ecology and aquatic ecology, with a focus on rare species that may be most sensitive to impacts from alterations or changes to the landscape.

#### 3.3.2 Natural Areas

As discussed in Section 2.3.1, there are two provincial parks, four conservation reserves and two forest reserves within the Nipigon area. As shown by the stars on Figure 9, the Nipigon area also contains two Life Science sites, one Earth Science Area of Natural or Scientific Interest (ANSI) and one Earth Science site. There is also an enhanced management area (EMA) located within the Nipigon area, along the north shore of Lake Superior. The Life Science sites include the Nipigon River (1) and Nipigon Marshes (2). The Earth Science ANSI is Kama Hills (3), located within the Kama Cliffs Conservation Reserve. The Earth Science site is the Red Rock Cuesta – Rossport Formation (4). A Draft Official Plan (OP) for the Town of Nipigon was posted on the Town of Nipigon website on September 26, 2013 (MHBC, 2013). This draft OP identifies several small Environmental Protection Areas (EPAs) within the Nipigon area; however, as the OP is draft, these EPAs have not been included on Figures 9 and 10.

<sup>&</sup>lt;sup>6</sup> Enhanced Management Area is a land use designation that permits logging, but places restrictions to accommodate other values and priorities such as wilderness qualities.





There are no Provincially Significant Wetlands (PSW) identified within the Nipigon area, but some unclassified wetlands are present. Wetlands identified in the Land Information Ontario (LIO) natural resources data layers (LIO, 2013) have been depicted on Figure 10. The Nipigon area contains 2,089 ha of wetlands, which is 1.5% of the land coverage according to LIO data. The Ontario Ministry of Natural Resources (MNR) periodically updates their LIO information and wetland areas and boundaries are subject to change. Field studies conducted at the appropriate times are able to provide ground truthing and sensitivity/significance analysis for existing wetlands. If wetlands have the potential to be affected by a proposed activity, they would typically require evaluation of significance according to the Ontario Wetland Evaluation System (OWES).

#### 3.3.3 Terrestrial Features and Wildlife

The Nipigon area lies within the Great Lakes – St. Lawrence Forest Region. As noted in Section 2.4 and shown on Figure 5, this area contains portions of three FMUs. Typical forest types in the area include: black spruce (*Picea mariana*), white spruce (*Picea glauca*), jack pine (*Pinus banksiana*), red pine (*Pinus resinosa*), white pine (*Pinus strobus*), balsam fir (*Abies balsamea*), trembling aspen (*Populus tremuloides*), white birch (*Betula papyrifera*) and other mixed hardwoods (AbiBow, 2011; GFMI, 2011; GFI, 2012). The Nipigon area occurs within Wildlife Management Units<sup>7</sup> (WMU) 13, 14, 15B and 21A (MNR, 2013c). This area is considered important for the trapping of furs and hunting of game. Management of woodland caribou (*Rangifer tarandus*), moose (*Alces alces*), marten (*Martes americana*) and pileated woodpecker (*Dryocopus pileatus*) along with other sensitive wildlife populations are a particular concern to the MNR. The entire Nipigon area is within the Lake Superior Uplands Linkage of woodland caribou habitat within the discontinuous zone (Figure 9), as identified in Ontario's Woodland Caribou Conservation Plan (MNR, 2009). Documented feeding, wintering and calving sites for moose are depicted on Figure 9. Concentration and nesting areas for raptors, herons and waterfowl are also considered an important management concern; known locations are also shown on Figure 9.

#### 3.3.4 Aquatic Features and Fish

As discussed in more detail in Section 3.5, the Nipigon area spans across several watersheds. The Nipigon area falls within Fisheries Management Zones<sup>8</sup> (FMZ) 6, 7 and 9 for which the MNR has a Fisheries Management Plan (MNR, 2013d). Fish that are commonly harvested include walleye (*Sander vitreus*), northern pike (*Esox lucius*), lake trout (*Salvelinus namaycush*), brook trout (*Salvelinus fontinalis*), smallmouth bass (*Micropterus dolomieu*) and yellow perch (*Perca flavescens*) as well as larger fish that are found in Lake Superior and its river estuaries (MNR, 2013d). Water bodies present are mainly warm and cool water classified, interspersed with the occasional smaller cold water body (Figure 10). Water bodies comprise 9,085 ha, which is 7% of the Nipigon area according to LIO data. Many small lakes are popular destinations for sport fishing and tourism, and fish populations are managed to maintain and maximize their size and availability to anglers.

Fish and fish habitat are managed by the MNR and the Department of Fisheries and Oceans Canada (DFO). General information is available publicly for each FMZ, but more detailed information must be obtained directly from these agencies for further investigations. Publicly available data for each FMZ may not be consistent for each area. Although there is consistency in the types of data collected by MNR for each area,

<sup>&</sup>lt;sup>8</sup> Fisheries Management Zones are the units of management for lakes in Ontario. Fish are monitored and assessed at the zone level and fishing regulations, such as catch limits, are based on these zones.



<sup>&</sup>lt;sup>7</sup> Wildlife Management Units are geographic units of land on which the Ontario Ministry of Natural Resources (MNR) bases the sustainable management of species, hunting seasons and harvest limits.



data deemed sensitive within the FMZ may not be reported or shown on mapping. Field verification will be required to determine the actual fish habitat and use by species across the landscape.

#### 3.3.5 Endangered, Threatened and Special Concern Species

The Nipigon area covers a large geographic area consisting of diverse aquatic and terrestrial habitats, and is within many migratory corridors for birds, insects and mammals. The Natural Heritage Information Centre (NHIC) database (NHIC, 2013) shows the occurrence of species that are listed as Endangered (END), Threatened (THR) or Special Concern (SC) either under the provincial *Endangered Species Act* (ESA) (Government of Ontario, 2007), or the Federal *Species at Risk Act* (SARA) (Government of Canada, 2012). The Royal Ontario Museum range maps (ROM, 2013) indicate the potential for Species at Risk (SAR) to exist within the Nipigon area, based on the principals of range mapping. Habitats within the Nipigon area could directly or indirectly support the needs of 20 designated SAR. All potentially occurring SAR within the area are listed in Table 2.

Species listed as provincially or federally END are significant because these species and their habitats receive the highest level of protection afforded under applicable legislation. The five END species potentially occurring within the Nipigon area include provincially END eastern cougar (*Puma concolor*), little brown myotis (*Myotis lucifugus*) (bat), northern myotis (*Myotis septentrionalis*) (bat), golden eagle (*Aquila chrysaetos*) and Shortnose Cisco (*Coregonus reighardi*). Five species have been identified that are listed as THR in Ontario, with an additional two species THR federally and SC provincially. The remaining eight species are listed as SC either provincially or federally.

The ranges of SAR species are generally identified through a reference grid, noting detailed field study is required to confirm the extent that a listed species or its habitat occurs in a specific geographic area. Based on the available background information, the range of eastern cougar overlaps the area, but this species is extremely secretive and can cover a very large home range for each individual. The Nipigon area is at the edge of the currently known area where bats are impacted by a novel fungal disease that is causing major mortality. Little brown myotis and northern myotis were recently added to the ESA. Golden eagles are likely to pass through this area during migration, but typically nest much farther north (MNR, 2014).

The records identified here either represent known occurrences or are based on range mapping as published by the MNR, noting that the list is typically updated. In addition to species that are listed on the ESA and SARA, species of conservation concern including those that are considered regionally rare, uncommon or in significant decline would also be considered in the evaluation of wildlife of the area. Many of these species are not tracked in public databases, and therefore a complete list could be developed in future through specific data requests to agencies and field investigations.

With reference to Table 2, there were no species of amphibian or reptile or plants, mosses or lichens identified as END, THR or SC within the Nipigon area.

Table 2: Potential Endangered, Threatened and Special Concern Species in the Nipigon Area

Common Name	Scientific Name	ESA Status <sup>1</sup>	SARA (Schedule) <sup>2</sup>	Source <sup>3</sup>	
Mammals					
Eastern cougar	Puma concolor	END		ROM	





Common Name	Scientific Name	ESA Status <sup>1</sup>	SARA (Schedule) <sup>2</sup>	Source <sup>3</sup>
Little brown myotis	Myotis lucifugus END		BCI, Mammal Atlas	
Northern myotis	Myotis septentrionalis	END		BCI, Mammal Atlas
Wolverine	Gulo gulo	THR		ROM, Mammal Atlas
Woodland caribou (Forest-dwelling boreal population)	Rangifer tarandus caribou	THR	THR	ROM
Birds				
American white pelican	Pelecanus erythrorhynchos	THR		ROM, NHIC
Bald eagle	Haliaeetus leucocephalus	SC		OBBA
Black tern	Chlidonias niger	SC		ROM
Chimney swift	Chaetura pelagica	THR	THR	ROM
Common nighthawk	Chordelies minor	SC	THR	ROM
Golden eagle	Aquila chrysaetos	END		ROM
Peregrine falcon	Falco peregrinus anatum	SC	THR	ROM, NHIC
Rusty blackbird	Euphagus carolinus	NAR	SC	ROM
Short-eared owl	Asio flammeus	SC	SC	ROM
Fish and other Aquatic Species				
Deepwater sculpin	Myoxocephalus thompsoni	SC	SC	NHIC
Kiyi (Upper Great Lakes Population)	Coregonus kiyi kiyi	SC	SC	ROM
Lake sturgeon (Great Lakes-Upper St. Lawrence and Northwestern Ontario population)	Acipenser fulvescens	THR		ROM, NHIC
Northern brook lamprey	Ichthyomyzon fossor	SC	SC	NHIC
Shortnose cisco	Coregonus reighardi	END	END	ROM
Invertebrates				
Monarch butterfly	Danaus plexippus	SC	SC	Butterfly Atlas

#### **Notes**

*blank*: species not assessed; Not at Risk: species assessed to be not at risk; SC: special concern species; THR: threatened species; END: endangered species

Species records for Lake Superior are not necessarily known to occur within the Nipigon area.



<sup>&</sup>lt;sup>1</sup> - Status on the Species at Risk of Ontario list of the *Endangered Species Act* (ESA) (Government of Ontario, 2007)

<sup>&</sup>lt;sup>2</sup> - Status listed on the federal *Species at Risk Act* (Government of Canada, 2012)

<sup>&</sup>lt;sup>3</sup> - Data obtained from the Natural Heritage Information Centre (NHIC, 2013); Royal Ontario Museum (ROM, 2013) rangemaps; Ontario Herpetofaunal Summary Database (Herp Atlas) (Oldham and Weller, 2000); Atlas of the Breeding Birds of Ontario (OBBA) (BSC, 2006); Bat Conservation International Species Profiles (BCI, 2013a,b); Ontario Butterfly Atlas (Butterfly Atlas) (Jones et al., 2013); Ontario Odonata Atlas (Odonata) (NHIC, 2005); Mammal Atlas of Ontario (Mammal Atlas) (Dobbyn, 1994)





#### 3.3.6 Aboriginal Interests and Traditional Knowledge

Traditional lifestyles, culturally significant wildlife and the extent of sacred and ceremonial locations important to First Nation and Métis communities and organizations are important factors to be considered when identifying potential repository locations for further detailed study.

For this phase of the work, the extent to which such information has been sought is that which can be found in publicly available sources. Known archaeological sites, many of which are Aboriginal, are noted in Section 2.3.2. Trapline License Areas, located in the southwestern corner of the Nipigon area, are shown on Figure 3. Figure 9 presents terrestrial ecology mapping and Figure 10 aquatic resource mapping.

It is recognized that this does not fully represent the environmental issues and concerns of First Nation and Métis communities and organizations in the area and that further information and discussion is required before a more complete picture can be developed. Discussions with First Nation and Métis communities and organizations would be undertaken in later phases of the work program to further enhance the environmental understanding of specific locations.

#### 3.4 Background Environmental Conditions

#### 3.4.1 Air Quality

Air quality monitors in northwestern Ontario indicate that ground-level ozone and particulate matter fall within normal values compared to the national average (EC, 2013a). Table 3 provides a list of industrial facilities that reported air and water emissions through Environment Canada's National Pollutant Release Inventory (NPRI) database within the same postal code range as the Township of Nipigon (EC, 2013b). The list includes sites in Nipigon, Thunder Bay and Marathon, which have local air emissions. Additional sources that may affect background air quality include the Trans-Canada Highway, Highways 11 and 585, and rail operations, all of which traverse the area.

**Table 3: NPRI Regional Sources of Air Emissions** 

NPRI ID	Facility Name	City
10374	Hydro One Remote Communities Inc Armstrong Diesel Generating Station	Armstrong
3238	Ontario Power Generation Inc Atikokan Generating Station	Atikokan
10376	Hydro One Remote Communities Inc Bearskin Diesel Generating Station	Bearskin Lake
10381	Hydro One Remote Communities Inc Gull Bay Diesel Generating Station	Gull Bay
3197	Williams Operating Corporation - Williams Mine	Hemlo
10382	Hydro One Remote Communities Inc Hillsport Diesel Generating Station	Hillsport
5656	Goldcorp Canada Ltd Musselwhite Mine	Kenora District
10385	Hydro One Remote Communities Inc Lansdowne Diesel Generating Station	Lansdowne House
1400	Newmont Canada Corporation - Golden Giant Mine	Marathon
2869	DB Operating Corporation - David Bell Mine	Marathon
10405	Atlantic Power LP - Nipigon Power Plant	Nipigon
11906	Hydro One Remote Communities Inc Marten Falls Diesel Generating Station	Ogoki Post
2607	Terrace Bay Pulp Inc Terrace Bay Pulp	Terrace Bay
6771	TransCanada PipeLines Ltd Station 62 - Upsala	Thunder Bay





NPRI ID	Facility Name	City
203	City of Thunder Bay - Bare Point Water Treatment Plant	Thunder Bay
205	City of Thunder Bay - Water Pollution Control Plant	Thunder Bay
930	AbiBow Canada Inc Thunder Bay Operations	Thunder Bay
3048	Ontario Power Generation Inc Thunder Bay Generating Station	Thunder Bay
3836	Air Canada - Thunder Bay International Airport	Thunder Bay
5601	Bombardier Inc Thunder Bay Plant	Thunder Bay
5667	Rio Tinto Exploration Canada Inc Mineral Processing Lab	Thunder Bay
6980	Viterra Inc Thunder Bay Terminal A (AU) Viterra	Thunder Bay
7432	Canada Malting Co Ltd Canada Malting, Thunder Bay	Thunder Bay
11090	AbiBow Canada Inc Thunder Bay Sawmill	Thunder Bay
11144	ERCO Worldwide, A division of Superior Plus LP - Broadway Avenue Plant	Thunder Bay
11540	Nor-Shore Ready Mix Concrete Products Limited - Nor-Shore Ready Mix Concrete Products Limited	Thunder Bay
11586	Enerdry Constructors Ltd Thunder Bay Shop (Kingston Street)	Thunder Bay
11725	Cargill Limited - Cargill AgHorizons, Thunder Bay Terminal, ON	Thunder Bay
11819	City of Thunder Bay - City of Thunder Bay Solid Waste and Recycling Facility	Thunder Bay
18969	Richardson International Ltd Thunder Bay	Thunder Bay
10392	Hydro One Remote Communities Inc Webequie Diesel Generating Station	Webequie

#### 3.4.2 Background Radiation

The source of background radiation in the Nipigon area is attributed to naturally occurring radioactive materials (NORM), specifically potassium, uranium and thorium-bearing minerals in the underlying granite and metasedimentary paragneisses and migmatites. The background radiation for the Nipigon area is presented on Figure 11. Statistically, the majority of the dose rates in the Nipigon area range from approximately 5 to 75 nGy/h, with an average of approximately 25 nGy/h. This range of dose rates and average are consistent with regional dose rates for northwestern Ontario.

A recent survey by Health Canada of radon gas concentrations in Canadian homes shows 88% of residences in the Thunder Bay District Health Unit tested below the national guideline of 200 Bq/m³, while 11% were between 200 and 600 Bq/m³ and the remaining 1% were above 600 Bq/m³ (Health Canada, 2013). Additional detailed information on background radiation is available in the geophysical interpretation report (PGW, 2014).

#### 3.4.3 Soil Quality

A preliminary desktop review indicated that there is no specific information on background soil quality in the Nipigon area. Outside of industrial areas, soil concentrations are expected to be consistent with Ontario Typical Background ranges, as noted in Table 1 of Ontario Ministry of the Environment (MOE) Regulation 153/04, as amended (Government of Ontario, 2004).

#### 3.4.4 Water Quality

The Township of Nipigon obtains its municipal water supply from the Nipigon River (MOE, 2013b). Under the Ontario Safe Drinking Water Act (O. Reg. 170/03) (Government of Ontario, 2003) municipalities are required to monitor water quality and compare it to the Ontario Drinking Water Standards, Objectives and Guidelines





(ODWS) (Government of Ontario, 2006); however, only municipalities with more than 10,000 people are required to make their annual report on drinking water quality available on their website. No information on water quality for the Nipigon Drinking Water System is publicly available on the Township's website.

Surface water hydrology, groundwater and wells are further discussed in Sections 3.5 and 3.6.

#### 3.4.5 Lake Sediment Chemistry

The Ontario Geological Survey (OGS) conducted a high-density lake sediment survey in the Nipigon and Beardmore areas during the summer of 2006 to investigate mineral potential in these areas (Dyer, 2009). This lake sediment survey included sampling from 1,935 lakes, some of which occur within the Nipigon area. These samples were analyzed for more than 50 major, minor and trace elements. Preliminary interpretation of these geochemical analyses indicated 17 areas with some concentrations of elements elevated above the typical crustal abundance. Within a few locations of the Nipigon area, anomalous geochemical patterns were observed in lake chemistry, relative to typical abundances as a result of natural mineralization. These areas included the following: the Blair Lake area with two weak gold anomalies and the East Moseau Lake - Hansi Lake area with cadmium and zinc anomalies (Dyer, 2009).

#### 3.4.6 Potential Sources of Pollutants

There are a number of potential sources of pollutants in the Nipigon area including landfills, transportation corridors, domestic septic systems and local industries.

There is one operating landfill site, the Nipigon Waste Disposal Site, within the Nipigon area (Table 4). It is classified as a small landfill. As well, there are three other small, now closed, landfills within the area (MOE, 2013a).

Table 4: Registered Landfills in the Nipigon Area

Certificate of Approval (C of A) Number	Site Name	Location	Status	
	Nipigon Waste Disposal Site	West 1/2 of Lot 15, Concession 4		
A590801	Client: The Corporation of the Township of Nipigon	Nipigon Township	Open	
A590802	Nipigon Landfill	Lot 15, Concession 3		
	Client: The Corporation of the Township of Nipigon	Township of Nipigon	Closed	
A590803	Waste site located adjacent to mill complex	1 Newton Street; Lot 11, Concession 2	Closed	
	Client: Weyerhaeuser Company Limited	Township of Nipigon		
A7207901	Jackpine River	Half mile west of Jackpine River	Closed	
A7207801	Client: Ministry of Natural Resources	Township of Patience		

Source: Ontario Landfills List (MOE, 2013a)

Transportation corridors, such as Highways 17, 11 and 585, secondary roads, logging roads and rail lines, traverse the Nipigon area, and are considered to be potential sources of pollution, as a result of salt application for de-icing and mobile air emissions from internal combustion. There is also a potential for chemical releases





along transportation routes as a result of spills or accidents. Local septic systems are a potential source of the release of pollutants, mainly as a result of septic waste and possibly as a result of chemical disposal into the septic system. Industrial operations in the area may be a source of pollutants, due to the potential release of chemicals as a result of spills or improper chemical handling practices. No specific releases of the above-named pollutants into the environment were identified in this review.

#### 3.5 Surface Water Hydrology

The Nipigon area is located in the Great Lakes – St. Lawrence drainage basin, which drains into Lake Superior and eventually into the Atlantic Ocean through the St. Lawrence River. Surface water drainage for the Nipigon area is shown on Figure 12. Drainage is generally towards the south and southeast into Lake Superior. There are three tertiary watersheds; namely, the Black Sturgeon, the Nipigon and the Jackpine.

In the Nipigon area, the most prominent drainage features are the Black Sturgeon, Nipigon and Jackpine and Jackfish Rivers, which flow into Lake Superior. The Nipigon River drains the lake of the same name to the north of the Nipigon area from which it flows in a southerly course for approximately 50 km to Nipigon Bay in Lake Superior. The largest tributaries to the Nipigon River in this area are Frazer, Booth, Cash and Stillwater creeks. The settlement area of Nipigon is located along the west bank of the Nipigon River downstream from Lake Helen. The Black Sturgeon River flows in a southeasterly direction for a distance of approximately 100 km before entering Black Bay on Lake Superior. For most of its length, the river follows a meandering path within a river valley occasionally bounded by steep cliffs. A number of creeks, including Stillabeer Creek, Larson Creek, Scooper Creek, Mound Creek and Mouseau Creek are tributaries to the Black Sturgeon River in the Nipigon area. In the eastern portion of the Nipigon area, the Jackfish River and the Jackpine River flow in a southerly direction and discharge into Lake Superior. In addition to these larger drainage systems, much of the land bordering Lake Superior drains directly to the lake via a number of small and generally unnamed creeks.

#### 3.6 Groundwater and Wells

Information concerning groundwater in the Nipigon area was obtained from the MOE Water Well Information System (WWIS) database (MOE, 2013c). The locations of known water wells are shown on Figure 12. While the Township of Nipigon obtains its municipal water supply from the Nipigon River (MOE, 2013b), a large number of wells exist in the Nipigon area serving individual private residences. Most of these are located along the Trans-Canada Highway and obtain water from the overburden or the shallow bedrock. The WWIS database contains a total of 143 water well records for the Nipigon area for which useful information is available (wells with no recorded depth are excluded). A summary of these wells is provided in Table 5 (Golder, 2014).

Table 5: Water Well Record Summary for the Nipigon Area

Water Well Type <sup>a</sup>	Number of Wells	Total Well Depth (m)	Static Water Level (m below surface)	Tested Well Yield (L/min)	Depth to Top of Bedrock (m)	
Overburden	57	3 to 99	0 to 43.8	9 to 450	N/A	
Bedrock	86	15 to 140.5	0 to 32.0	4.5 to 675	0 to 82	

#### 3.6.1 Overburden Aquifers

There are 57 water well records in the Nipigon area that can be confidently assigned to the overburden aquifer, which is generally found in the sand and gravel deposits above bedrock and at the base of the glaciolacustrine



deposits that form the most widespread surficial soil materials. The overburden wells are generally 3 to 50 m deep, but depths of up to 99 m have been recorded. Well yields are variable with recorded values ranging from 9 L/min to 450 L/min. These values reflect the purpose of the wells (private residential supply) and do not necessarily reflect the maximum sustained yield that might be available from the aguifer (Golder, 2014).

#### 3.6.2 Bedrock Aquifers

No information was found on deep bedrock groundwater conditions in the Nipigon area at a typical repository depth of approximately 500 m. In the Nipigon area, there are 86 well records that can be confidently assigned to the shallow bedrock aquifer. These wells range from 15 to 140.5 m in depth, with most wells between 30 to 60 m deep. Measured pumping rates in these wells are variable and range from 4.5 L/min to 675 L/min with yields typically between 10 to 30 L/min. These values reflect the purpose of the wells (i.e., private residential supply) and do not necessarily reflect the maximum sustained yield that might be available from the shallow bedrock aquifers (Golder, 2014).

The MOE's WWIS indicates that there are no potable water supply wells which exploit aquifers at typical repository depth (at least 500 m) in the Nipigon area or anywhere else in northern Ontario (MOE, 2013c). Experience from other areas in the Canadian Shield has shown that active groundwater flow is generally confined to shallow fractured localized systems. In these shallow regions, flow tends to be dependent on the secondary permeability created by fractures. In deeper regions, hydraulic conductivity tends to decrease as fractures become less common and less interconnected. Increased vertical and horizontal stresses at depth tend to close or prevent fractures, thereby reducing permeability and resulting in diffusion-dominated groundwater movement.

### 3.7 Climate and Meteorology

The climate assessment for the Nipigon area is based on Environment Canada's Thunder Bay climate station 1971-2000 normals, as this is the closest station to the Nipigon area (the station is located approximately 100 km southwest of Nipigon). The Thunder Bay climate station has 23 years of data during the 1971-2000 climate normals period and the 30 year period from 1971-2000 is the most recent period for which climate normals are available from Environment Canada. Parameters measured at the Thunder Bay climate station include temperature, precipitation and wind.

The Nipigon area is within a temperate and sub-humid continental climate zone, with short mild summers and cold winters. The major drivers for precipitation are weather systems that cross the Canadian prairies, the American Midwest and deep south that move northward in to the region; these weather systems are responsible for transporting moisture from the Great Lakes and the Gulf of Mexico. Most precipitation falls in the summer into early fall in the form of showers and thunderstorms associated with traversing weather systems. In the winter, snowfall amounts are generally moderate with occasional extreme snowfalls associated with lake effect due to proximity to Lake Superior or blizzards rolling in from the west. Prolonged periods of extreme cold can also be experienced in the region during the winter.

#### 3.7.1 Temperature

Temperature data were obtained from Environment Canada's 1971-2000 climate normals for the Thunder Bay meteorological station (EC, 2013c). Temperature in the Nipigon area can reach highs of 37°C in summer months and lows of -41°C in winter months. The annual average temperature is 3°C, where the average summer temperature is approximately 16°C and the average winter temperature is -13°C. Figure 13 shows





monthly temperatures for Thunder Bay, displaying daily average, maximum and minimum and extreme values over the calendar year.

#### 3.7.2 Precipitation

As shown on Figure 14, the annual average precipitation in the Nipigon area is 747 mm, where one cm of snow is considered to be equal to one mm of equivalent rainfall. The region receives more precipitation in the summer and fall months (June through September), averaging over 80 mm each month during that period. Nipigon is on the north shore of Lake Superior but lake effect snow plays little role in average winter precipitation, although lake effect snow can occur resulting in rare but large snowfalls. Figure 14 presents monthly precipitation data obtained from Environment Canada's 1971-2000 climate normals for the Thunder Bay meteorological station, including total rainfall, snowfall and all-time extreme values over the calendar year (EC, 2013c).

#### 3.7.3 Wind

West and southwest winds prevail in the Nipigon area, changing to east in the spring and early summer. Table 6 presents the monthly wind data obtained from Environment Canada's 1971-2000 climate normals for the Thunder Bay meteorological station (EC, 2013c). Wind speed and direction are an average for each month over the calendar year.

Table 6: Monthly Wind Normals for Thunder Bay, Ontario

Parameter	Jan	Feb	Mar	Apr	May	Jun	Jul	Aug	Sep	Oct	Nov	Dec
Average Speed (km/hr)	12.2	11.5	12.4	12.7	12.5	11.3	10.3	9.8	11.1	11.9	12.2	11.9
Most Prevalent Direction (from)	W	SW	E	Е	E	E	W	SW	SW	W	W	W

#### 3.8 Natural Hazards

#### 3.8.1 Earthquakes and Seismicity

The Nipigon area lies within the Canadian Shield, where large parts have remained tectonically stable for the last 2.5 billion years (Percival and Easton, 2007). The Nipigon area has a low seismic hazard rating (NRCan, 2009b). Since 1627, no earthquakes exceeding a magnitude  $m_N$  6 have been known to occur within 1,000 km of the Nipigon area. According to the National Earthquake Database (NEDB), no earthquakes larger than magnitude 3.0 were recorded for the period between 1985 and 2013 within the Nipigon area (NRCan, 2013).

In summary, the available literature and recorded seismic events indicate that the Nipigon area is located within an area of low seismicity.

#### 3.8.2 Tornadoes and Hurricanes

As noted in Table 6, average monthly wind speeds in the Nipigon area are low, ranging from 10 to 13 km/hr. The Nipigon area experiences thunderstorms in the summer and is located in an area with a low tornado frequency (<0.1 tornadoes per year / 10,000 km²), but where there is a potential for F0-F1 tornadoes (Sills et al., 2012). The Nipigon area is situated too far away from the Atlantic Ocean to be susceptible to hurricanes. The





National Building Code of Canada recommends a design 1/50 maximum<sup>9</sup> hourly wind pressure for the Thunder Bay area of 0.39 kPa, which is a typical value for Ontario (NRC, 2010).

#### 3.8.3 Drought and Flooding

According to precipitation climate normals for the region (Figure 14), the Nipigon area experiences on average between 30 and 90 mm of precipitation each month, and is therefore unlikely to experience drought conditions that would affect the viability of local water sources. The single day extreme rainfall and snowfall events on record at the Thunder Bay station (Figure 14) are 131 mm of rain and 52 cm of snow, respectively. In years where there is a high snowpack accumulation, the spring freshet can result in a nominal increase in water levels in local streams and rivers. As noted on Figure 12, the Nipigon area lies at the outflow of a number of watersheds, making the upstream catchment areas moderately large. This, in combination with some areas of rugged terrain, makes for a possible risk of flash flooding in some parts of the Nipigon area. The potential for flooding to affect a repository facility would depend on the specific location.

#### 3.8.4 Snow and Ice

As noted on Figure 14, the Nipigon area receives on average about 190 cm of snowfall per year, primarily between the months of November and April. No single month receives an average snowfall greater than 45 cm. The highest single day snowfall accumulation on record is 52 cm, recorded on January 20, 1956. The National Building Code of Canada recommends a design 1/50 snow load  $(S_s + S_r)^{10}$  for the Thunder Bay area of 3.3 kPa, which is a typical value for northern Ontario (NRC, 2010). Local lakes and water bodies freeze over in the winter months in the Nipigon area, as average daily temperatures from November to March typically range from -15 to -3°C. Lake Superior partially freezes each year and freezes over completely approximately once every 20 years.

#### 3.8.5 Forest Fires and Lightning

Within heavily forested areas such as the Nipigon area there is a risk of forest fires. Locations where forest fires have occurred in the vicinity of the Nipigon area between 1976 and 2010 affecting an area of greater than 200 ha are shown on Figure 5. These forest fires combine to comprise approximately 5% of the Nipigon area. Forest fires can be initiated by lightning strikes or human activity, particularly if dry conditions are present in the forest understory. As previously noted, thunderstorms occur in the Nipigon area and lightning strikes are not uncommon in the summer months.

#### 3.8.6 Landslides and Tsunamis

There are areas of steep slopes in the Nipigon area, which are generally comprised of crystalline rock with a thin veneer of soil cover. The physical nature of these slopes, combined with a potential for high precipitation events, results in a possible landslide risk for some areas. There is a low risk of tsunamis in the Nipigon area along the immediate Lake Superior shoreline, owing to the very low seismicity.



<sup>&</sup>lt;sup>9</sup> Hourly wind speeds having the annual probability of occurrence of a 1 in 50 year return period.

<sup>&</sup>lt;sup>10</sup> The combined snow and rain load that has an annual probability of occurrence in a 1 in 50 year period.

#### 4.0 SUMMARY

This report provides a high level description of the environment in the Township of Nipigon and surrounding area.

The Township of Nipigon is situated in the District of Thunder Bay on the western shore of Lake Superior's Nipigon Bay and is approximately 115 km² in size, with a population of 1,631 (Statistics Canada, 2013). Nipigon is about 120 km northeast of Thunder Bay, and the other settlements in the Nipigon area include the Lake Helen and Red Rock Indian Reserves and the settlement of Cameron Falls. The Nipigon area is within a temperate and sub-humid continental climate zone with short mild summers and cold winters. Nipigon receives most of its yearly precipitation as rainfall in the summer and into the early fall.

There are a number of First Nation and Métis communities and organizations in the Nipigon area including the following First Nations: Animbiigoo Zaagi'gan Anish (Lake Nipigon Ojibway) First Nation, Biinjitiwaabik Zaaging Anishnabek (Rocky Bay) First Nation, Bingwi Neyaashi Anishinaabek (Sand Point) First Nation, Fort William First Nation, Kiashke Zaaging Anishinaabek (Gull Bay) First Nation, Opwaaganisining (Red Rock Band / Lake Helen) First Nation and Whitesand First Nation. Métis Councils in the area include the Greenstone Métis Council (Geraldton and Area), the Superior North Shore Métis Council and the Thunder Bay Métis Council.

Geologically, the Nipigon area straddles the boundary between the Quetico Subprovince of the Superior Province and the Sibley Group of the Southern Province of the Canadian Shield. There are five distinct geologic units in the Nipigon area: metasedimentary rocks of the Quetico Subprovince, sedimentary rocks of the Sibley Group, Nipigon diabase sills, small granitic intrusive bodies and the ultramafic Hele intrusion. Archean metasedimentary rocks and migmatites of the Quetico Subprovince comprise the bedrock surface over the majority of the Nipigon area in the area east of the Black Sturgeon River Fault Zone. Within the western and southern portions of the Nipigon area (west and south of the Black Sturgeon River Fault Zone) the sedimentary rocks of the Sibley Group lie unconformably on top of the metasedimentary rocks of the Quetico Subprovince. A number of small granitic intrusive bodies occur along the west boundary of the Nipigon area. In a number of places in the Nipigon area there are localized outcrops of mafic intrusions, diabase sills and dykes, including the Nipigon sill complex, which intrude and overlie both Archean metasedimentary rocks and the Mesoproterozoic sedimentary rocks of the Sibley Group. Nipigon sills occur at surface along the southern and western margins of the Nipigon area. Immediately west of the Black Sturgeon River fault zone, approximately 1 km southwest of the Township of Nipigon, is the ultramafic Hele intrusion.

There are currently no active mines in the Nipigon area, but the region has a long history of mining and mineral exploration, which continues today. There is no record of metallic mineral production in the past in the Nipigon area. A few mineral occurrences have been identified within the area, but their economic potential has not been proven. Known non-metallic mineral resources within the Nipigon area include sand, gravel and stone. Quarrying for stone has been carried out in the Nipigon area, including at the Nipigon River Marble Quarry.

Infrastructure within the Nipigon area includes the Trans-Canada Highway (Highway 17) which passes along the shore of Lake Superior and Highway 11 with runs south to north from Highway 17 along the eastern shore of Helen Lake, passing through the Lake Helen Indian Reserve. Highway 585 also runs north to south, west of Nipigon Bay and the Nipigon River. A Canadian Pacific (CP) rail corridor passes through the Nipigon area, approximately parallel to Highway 17 to Nipigon and then south towards Red Rock. There are two hydroelectric generating stations located along the Nipigon River (OPG, 2005). A number of electrical transmission lines pass





through the Nipigon area including a 230 kV transmission line and a network of 115 kV lines. There are no airports in the Nipigon area. There are two natural gas pipelines in the Nipigon area. The north-south line runs west of Lake Helen and Nipigon Bay. An east-west line branches off the north-south line to the west of Polly Lake (NRCan, 2009a). There is one operating landfill (MOE, 2013a) and a wastewater treatment plant within the Nipigon area.

There are two provincial parks, four conservation reserves, two forest reserves and one proposed National Park in the Nipigon area. The Black Sturgeon River Provincial Park, a waterway park, is located along the Black Sturgeon River to the west of the Township of Nipigon. The Ruby Lake Provincial Park, a natural environment park, is located along the north shore of Nipigon Bay and covers an area of 27 km². The four conservation reserves in the Nipigon area are the Nipigon River Conservation Reserve, the Kama Cliffs Conservation Reserve, the Seahorse Lake Conservation Reserve and the proposed Lake Superior Archipelago Conservation Reserve (MNR, 2013a). The Lake Superior National Marine Conservation Area, a proposed National Park, would include the lakebed, overlying waters and some islands in Lake Superior that are located within the Nipigon area.

The Nipigon area lies within the Great Lakes – St. Lawrence Forest Region. The northern and eastern parts of the Nipigon area are located within the Lake Nipigon Forest (FMU 815), managed by Lake Nipigon Forest Management Inc. (LNFMI). A southern strip of the Nipigon area, including the Township of Nipigon, is located within the Lakehead Forest (FMU 796), which is managed by Greenmantle Forest Inc. (GFI). The Black Spruce Forest (FMU 035), managed by AbiBow Canada Inc. (AbiBow), is located in the northwestern portion of the Nipigon area. In total, the Nipigon area contains 117,001 ha of woodlands, which is 86% of the land coverage (LIO, 2013). Typical forest types in the area include black spruce, white spruce, jack pine, red pine, white pine, balsam fir, trembling aspen, white birch and other mixed hardwoods (AbiBow, 2011; GFMI, 2011; GFI, 2012).

Trapping of fur bearing species and hunting of game are important activities in the Nipigon area. Management of woodland caribou, moose, marten and pileated woodpecker along with other sensitive wildlife populations are a particular concern to the MNR. Most of the Nipigon area is part of discontinuous woodland caribou habitat as identified in Ontario's Woodland Caribou Conservation Plan (MNR, 2009). There is one Area of Natural and Scientific Interest (ANSI), Kama Hills, within the Nipigon area. There are also two Life Science sites and an Earth Science site. No Provincially Significant Wetlands (PSW) have been identified in the Nipigon area.

The Natural Heritage Information Centre (NHIC) database (NHIC, 2013) shows the occurrence of species that are listed as Endangered (END), Threatened (THR) or Special Concern (SC) either under the provincial *Endangered Species Act* (ESA) (Government of Ontario, 2007), or the federal *Species at Risk Act* (SARA) (Government of Canada, 2012). The Royal Ontario Museum range maps (ROM, 2013) are based on range mapping and indicate the potential for Species at Risk (SAR) to exist within the Nipigon area. Habitats within the Nipigon area could directly or indirectly support the needs of 20 SAR species. These species include five mammals (eastern cougar, little brown myotis, northern myotis, wolverine and woodland caribou), nine birds (American white pelican, bald eagle, black tern, chimney swift, common nighthawk, golden eagle, peregrine falcon, rusty blackbird and short-eared owl), five fish (deepwater sculpin, kiyi, lake sturgeon,northern brook lamprey and shortjaw cisco) and one invertebrate (monarch butterfly). No END, THR or SC amphibian or reptile species or plants, mosses and lichens are known to occur within the Nipigon area based on available sources.

The Nipigon area lies mainly within three tertiary watersheds (Black Sturgeon, Nipigon and Jackpine) of the Great Lakes-St. Lawrence drainage basin. Within the Black Sturgeon tertiary watershed, located in the western





portion of the Nipigon area, water flows in a southeasterly direction. Within the central portion of the Nipigon area, the Nipigon River drains the lake of the same name to the north of the Nipigon area from which it flows in a southerly course for approximately 50 km to Nipigon Bay in Lake Superior. Within the Jackpine tertiary watershed in the eastern portion of the Nipigon area, the Jackfish River and the Jackpine River flow in a southerly direction and also discharge into Lake Superior. Within the Nipigon area, terrain includes wetlands, lakes and rivers that support a diversity of fish and wildlife. Water bodies are mainly warm and cool water classified, interspersed with the occasional smaller cold water body. Fish that are commonly harvested include walleye, northern pike, lake trout, brook trout, smallmouth bass and yellow perch, as well as larger fish that are found in Lake Superior and its river estuaries (MNR, 2013d).

Water wells in the Nipigon area obtain water from the overburden or the shallow bedrock. The Ontario Ministry of the Environment (MOE) Water Well Information System (WWIS) database contains 143 water well records in the Nipigon area for which useful information is available. There are no records of water wells sourcing potable water aquifers at typical repository depth in the Nipigon area or elsewhere in the Ontario part of the Canadian Shield. The Township of Nipigon obtains its municipal water supply from the Nipigon River.

Air, soil and surface water quality within the Nipigon area are expected to be within the normal range for north-central Ontario. Sources of background radioactivity in the Nipigon area are attributed to naturally occurring radioactive materials, specifically potassium, uranium and thorium-bearing minerals. The range of dose rates and averages are consistent with regional dose rates for northwest Ontario.

There are seven known archaeological sites in the Nipigon area (von Bitter, 2013). Of the seven sites, two contain no information about the nature of the archaeological site recorded, three are identified as pre-contact Aboriginal sites and the remaining two are historic Euro-Canadian sites. Of the three pre-contact Aboriginal sites, two have been identified as pre-contact Aboriginal findspots. The other site is a pictograph. The historic Euro-Canadian sites include a Hudson's Bay Company post and the remains of a railway lodge. There are a series of federally significant French trading posts from the mid to late 17<sup>th</sup> century along the Nipigon River. A provincial plaque is located at the Nipigon River lookout along Highway 11/17, commemorating the Jesuit Mission to the Nipissings in 1667. The presence of local heritage sites would need to be further confirmed in discussion with the community and First Nation and Métis communities and organizations in the area.







#### 5.0 REFERENCES

- AbiBow Canada Inc. (AbiBow), 2011. Black Spruce Forest 2011-2021 Forest Management Plan. 269p.
- Barnett, P.J., 1992. Quaternary Geology of Ontario, *in:* Geology of Ontario, Ontario Geological Survey, Special Volume 4, Part 2, p. 1010–1088.
- Bat Conservation International (BCI), 2013a. BCI Species Profiles: Myotis lucifugus. Retrieved from (http://www.batcon.org/index.php/all-about-bats/species-profiles.html?task=detail&species=2040&country=43&state=all&family=all&start=25). Accessed April 2013.
- Bat Conservation International (BCI), 2013b. BCI Species Profiles: Myotis septentrionalis. Retrieved from (http://www.batcon.org/index.php/all-about-bats/species-profiles.html?task=detail&species=2306&country=43&state=40&family=100&limitstart=0). Accessed April 2013.
- Bird Studies Canada (BSC), 2006. Environment Canada's Canadian Wildlife Service, Ontario Nature, Ontario Field Ornithologists and Ontario Ministry of Natural Resources. Ontario Breeding Bird Atlas Website. Retrieved from (http://www.birdsontario.org/atlas/index.jsp). Accessed October 2013.
- Dobbyn, J.S., 1994. Atlas of the Mammals of Ontario. Federation of Ontario Naturalists, Toronto. 120 p.
- Dyer, R.D., 2009. Nipigon-Beardmore area lake sediment geochemical survey, northwestern Ontario. Ontario Geological Survey, Open File Report 6231, 89p.
- Environment Canada (EC), 2013a. National and Regional Air Quality, Air and Climate Indicators.

  Retrieved from (http://www.ec.gc.ca/indicateurs-indicators/default.asp?lang=En&n=03603FB3-1).

  Accessed September 2013.
- Environment Canada (EC), 2013b. National Pollutant Release Inventory: Facility Reported Data. Retrieved from (http://www.ec.gc.ca/inrp-npri/). Accessed September 2013.
- Environment Canada (EC), 2013c. National Climate Data and Information Archive. Retrieved from (http://climate.weatheroffice.gc.ca/climateData/canada\_e.html). Accessed September 2013.
- Golder Associates Ltd. (Golder), 2014. Phase 1 Desktop Geoscientific Preliminary Assessment of Potential Suitability for Siting a Deep Geological Repository of Canada's Use Nuclear Fuel Township of Nipigon, Ontario. NWMO Report Number APM-REP-06144-0067.
- Government of Canada, 2014. Parks Canada Lake Superior National Marine Conservation Area of Canada. Retrieved from (http://www.pc.gc.ca/eng/amnc-nmca/on/super/index.aspx). Accessed September 2014.
- Government of Canada, 2012. *Species at Risk Act* (SARA). Retrieved from (http://www.sararegistry.gc.ca/default\_e.cfm). Accessed May 2013.
- Government of Ontario, 2011. Standards and Guidelines for Consulting Archaeologists. Ministry of Tourism, Culture, and Sport.





- Government of Ontario, 2007. *Endangered Species Act* (ESA). Retrieved from (http://www.mnr.gov.on.ca/en/Business/Species/2ColumnSubpage/MNR\_SAR\_ENDNGR\_SPC\_TBSCS \_EN.html). Accessed April 2013.
- Government of Ontario, 2006. Technical Support Document for Ontario Drinking Water Standards, Objectives and Guidelines. PIBS 4449e01. Revised June 2006.
- Government of Ontario, 2004. *Environment Protection Act* (EPA). Ontario Regulation 153/04. Retrieved from (http://www.e-laws.gov.on.ca/html/regs/english/elaws\_regs\_040153\_ev001.htm). Accessed May 2013.
- Government of Ontario, 2003. *Safe Drinking Water Act.* Ontario Regulation 170/03. Retrieved from (http://www.e-laws.gov.on.ca/html/regs/english/elaws\_regs\_030170\_e.htm). Accessed May 2013.
- GreenForest Management Inc. (GFMI), 2011. Lake Nipigon Forest 2011-2021 Forest Management Plan. May 2011. 287p.
- Greenmantle Forest Inc. (GFI), 2012. Lakehead Forest Annual Report, 2011-2012. Phase I: Planned Operations 2007-2012. 44p.
- Health Canada, 2013. Canadian Radiological Monitoring Network: Who We Are. Retrieved from (http://www.hc-sc.gc.ca/ewh-semt/contaminants/radiation/crmn-rcsr/who\_we\_are-qui\_sommes\_nous-eng.php).

  Accessed September 2013.
- Jones, C., R Layberry and A. Macnaughton, 2013. Ontario Butterfly Atlas Online. Retrieved from (http://www.ontarioinsects.org/atlas\_online.htm). Toronto Entomologists' Association. Accessed September 2013.
- Land Information Ontario (LIO), 2013. Ontario Ministry of Natural Resources. Retrieved from (http://www.mnr.gov.on.ca/en/Business/LIO/). Accessed April 2013.
- MHBC Planning Urban Design and Landscape Architecture (MHBC), 2013. Official Plan for the Township of Nipigon Second Draft. April 2013. 88p.
- Natural Heritage Information Centre (NHIC), 2013. Ontario Ministry of Natural Resources. Retrieved from (http://www.mnr.gov.on.ca/en/Business/NHIC/). Accessed September 2013.
- Natural Heritage Information Centre (NHIC), 2005. Ontario Odonata Atlas Natural Heritage Information Centre, Ontario Ministry of Natural Resources. Retrieved from (http://nhic.mnr.gov.on.ca/odonates/about.html). Accessed September 2013.
- National Research Council (NRC), 2010. National Building Code of Canada 2010, Volume 2. 1245p.
- Natural Resources Canada (NRCan), 2013. Earthquakes Canada Website. Retrieved from (http://earthquakescanada.nrcan.gc.ca). Accessed April 2013.
- Natural Resources Canada (NRCan), 2009a. Pipeline Infrastructure (2006). Atlas of Canada. Retrieved from (http://atlas.nrcan.gc.ca/site/english/maps/energy.html#infrastructure). Accessed June 2013.
- Natural Resources Canada (NRCan), 2009b. Significant Earthquakes and Seismic Hazard Map. The Atlas of Canada. Retrieved from (http://atlas.nrcan.gc.ca/site/english/maps/geology.html). Accessed April 2013.





- North Shore of Lake Superior Remedial Action Plans (NSLSRAP), 2014. RAP Addressing historical and emerging ecological impacts. Retrieved from (http://www.northshorerap.ca/home). Accessed September 2014.
- Nuclear Waste Management Organization (NWMO), 2010. Moving Forward Together: Process for Selecting a Site for Canada's Deep Geological Repository for Used Nuclear Fuel. May 2010.
- Oldham, M.J. and W.F. Weller, 2000. Ontario Herpetofaunal Atlas. Natural Heritage Information Centre, Ontario Ministry of Natural Resources. Retrieved from (http://nhic.mnr.gov.on.ca/MNR/nhic/herps/ohs.html). Accessed September 2013.
- Ontario Heritage Trust (OHT), 2013. Retrieved from (http://www.heritagetrust.on.ca/Home.aspx). Accessed October 2013.
- Ontario Ministry of Municipal Affairs and Housing (MMAH). 2009. Restructured Municipalities, Ontario Map #2. Retrieved from (http://www.mah.gov.on.ca/Page1595.aspx). Accessed April 2012.
- Ontario Ministry of the Environment (MOE), 2013a. Landfill Inventory Management Ontario (LIMO) List. Retrieved from (http://www.ene.gov.on.ca/environment/en/monitoring\_and\_reporting/limo/landfills/). Accessed September 2013.
- Ontario Ministry of the Environment (MOE), 2013b. Nipigon Drinking Water System 2011 Drinking Water Quality. Retrieved from (http://www.ene.gov.on.ca/environment/dwo/en/mapping/report/system?dws=220000246). Accessed September 2013.
- Ontario Ministry of the Environment (MOE), 2013c. Water Well Information System (WWIS) Database. Accessed September 2013.
- Ontario Ministry of Natural Resources (MNR), 2014. Golden Eagle Ontario Recovery Strategy Series (Draft). Retrieved from (http://www.mnr.gov.on.ca/en/Business/Species/2ColumnSubPage/MNR\_SAR\_SPEC\_RCVRY\_STRAT \_EN.html). Accessed February 2014.
- Ontario Ministry of Natural Resources (MNR), 2013a. Ontario's Crown Land Use Policy Atlas (CLUPA). Retrieved from (http://crownlanduseatlas.mnr.gov.on.ca/public.html). Accessed September 2013.
- Ontario Ministry of Natural Resources (MNR), 2013b. Forest Management Plans. Retrieved from (http://www.efmp.lrc.gov.on.ca/eFMP/home.do?currentFmu=&language=en). Accessed September 2013.
- Ontario Ministry of Natural Resources (MNR), 2013c. Wildlife Management Unit Maps. Queen's Printer for Ontario. Retrieved from (http://www.mnr.gov.on.ca/en/Business/FW/2ColumnSubPage/256933.html). Accessed September 2013.
- Ontario Ministry of Natural Resources (MNR), 2013d. Fisheries Management Zone Maps. Queen's Printer for Ontario. Retrieved from (http://www.mnr.gov.on.ca/en/Business/LetsFish/2ColumnSubPage/198481.html). Accessed September 2013.





- Ontario Ministry of Natural Resources (MNR), 2009. Ontario's Woodland Caribou Conservation Plan. Ontario Ministry of Natural Resources. ISBN 978-1-4435-1383-8.
- Ontario Ministry of Tourism, Culture, and Sport (MTCS), 2013. Heritage Properties Search Form. Retrieved from (http://www.hpd.mcl.gov.on.ca/scripts/hpdsearch/english/default.asp). Accessed October 2013.
- Ontario Power Generation (OPG), 2005. Nipigon River System Water Management Plan. March 2005. 285p.
- Parks Canada, 2013. Canada's Historic Places. Retrieved from (http://www.pc.gc.ca/progs/lhn-nhs/index.aspx). Accessed October 2013.
- Paterson, Grant and Watson Limited (PGW), 2014. Phase 1 Desktop Geoscientific Preliminary Assessment Processing and Interpretation of Geophysical Data. Township of Nipigon, Ontario. NWMO Report Number APM-REP-06144-0069.
- Percival, J.A. and R.M. Easton, 2007. Geology of the Canadian Shield in Ontario: an update. Ontario Geological Survey, Open File Report 6196, Geological Survey of Canada, Open File 5511, Ontario Power Generation, Report No. 06819-REP-01200-10158-R00, 55 p.
- Royal Ontario Museum (ROM), 2013. Ontario's Biodiversity: Species at Risk. Retrieved from (http://www.rom.on.ca/ontario/risk.php). Accessed September 2013.
- Sills, D., V. Cheng, P. McCarthy, B. Rousseau, J. Waller, L. Elliott, J. Klaassen and H. Auld, 2012. Using tornado, lightning and population data to identify tornado prone areas in Canada. *Preprints, 26th AMS Conference on Severe Local Storms, Nashville, TN*, Amer. Meteorol. Soc., Paper P59.
- Statistics Canada, 2013. *Census Profile*. Retrieved from (http://www12.statcan.gc.ca/census-recensement/2011/dp-pd/prof/index.cfm?Lang=E). Accessed September 2013.
- Township of Nipigon, 2013. Township of Nipigon Website. Retrieved from (http://nipigon.net/visitors/nipigon-historical-museum/). Accessed October 2013.
- Thurston, P.C., 1991. Geology of Ontario: Introduction, *in:* Geology of Ontario. Ontario Geological Survey. Special Volume No. 4, Part 1, p. 3-26.
- Voorhis, E. 1930. Historic Forts and Trading Posts of the French Regime and of the English Fur Trading Companies. Canadian Department of the Interior Natural Resources Intelligence Branch, Ottawa.
- von Bitter, R., 2013. Personal Communication on September 12, 2013 re: Archaeological Sites Database. Ministry of Tourism, Culture, and Sport.





## **Report Signature Page**

**GOLDER ASSOCIATES LTD.** 

(Hancox

Jennifer Hancox, M.Sc, P.Geo. Geoscientist George Schneider, M.Sc., P.Geo. Senior Geoscientist, Principal

Truje Schul

JLH/GWS/wlm

Golder, Golder Associates and the GA globe design are trademarks of Golder Associates Corporation.

c:\gws-work\1 - active\12-1152-0026 environment\4100 - nipigon\09 nov 2014\12-1152-0026 4100 4106 env rpt nipigon 2014nov19cln.docx











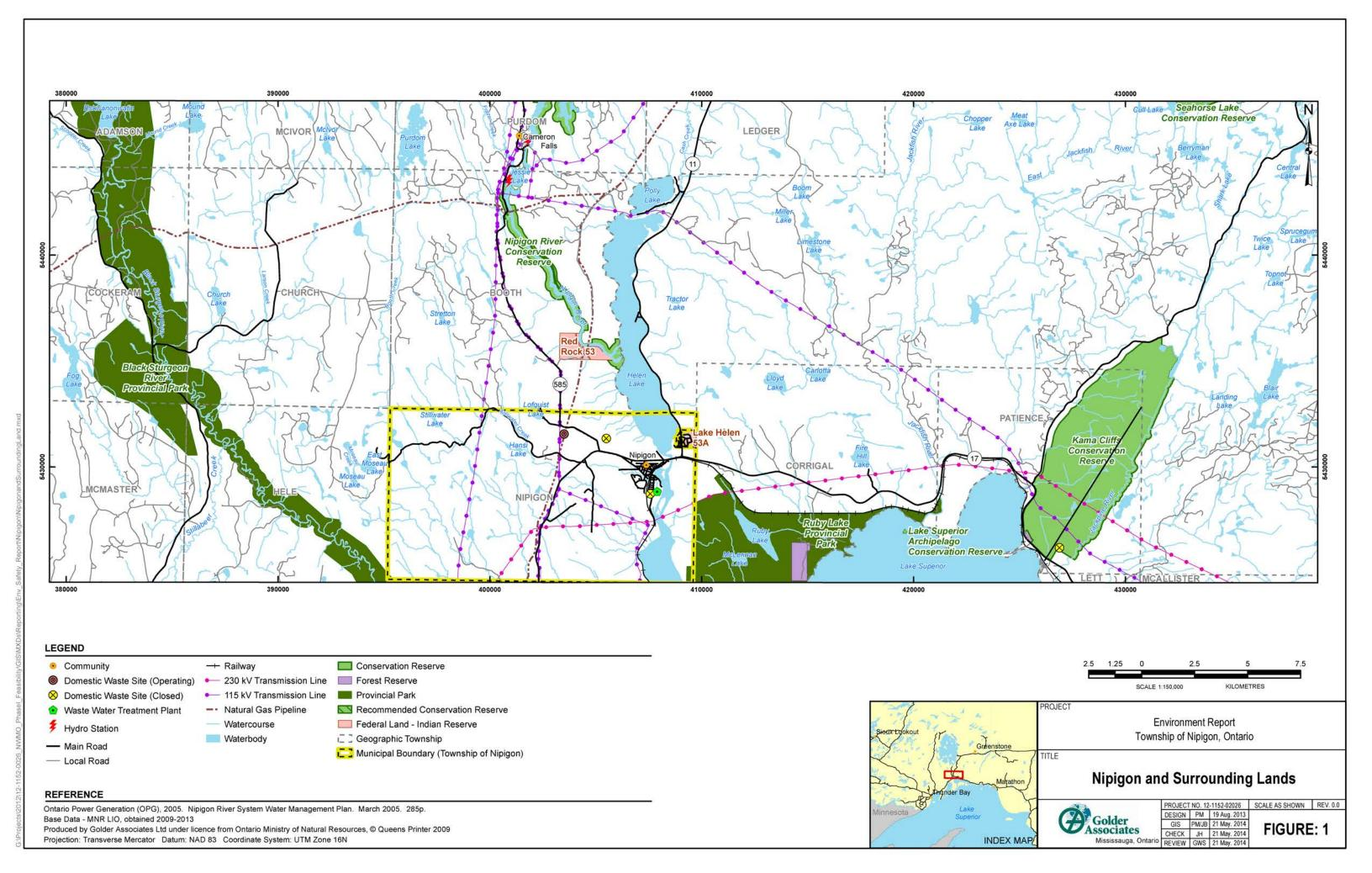
# **FIGURES**

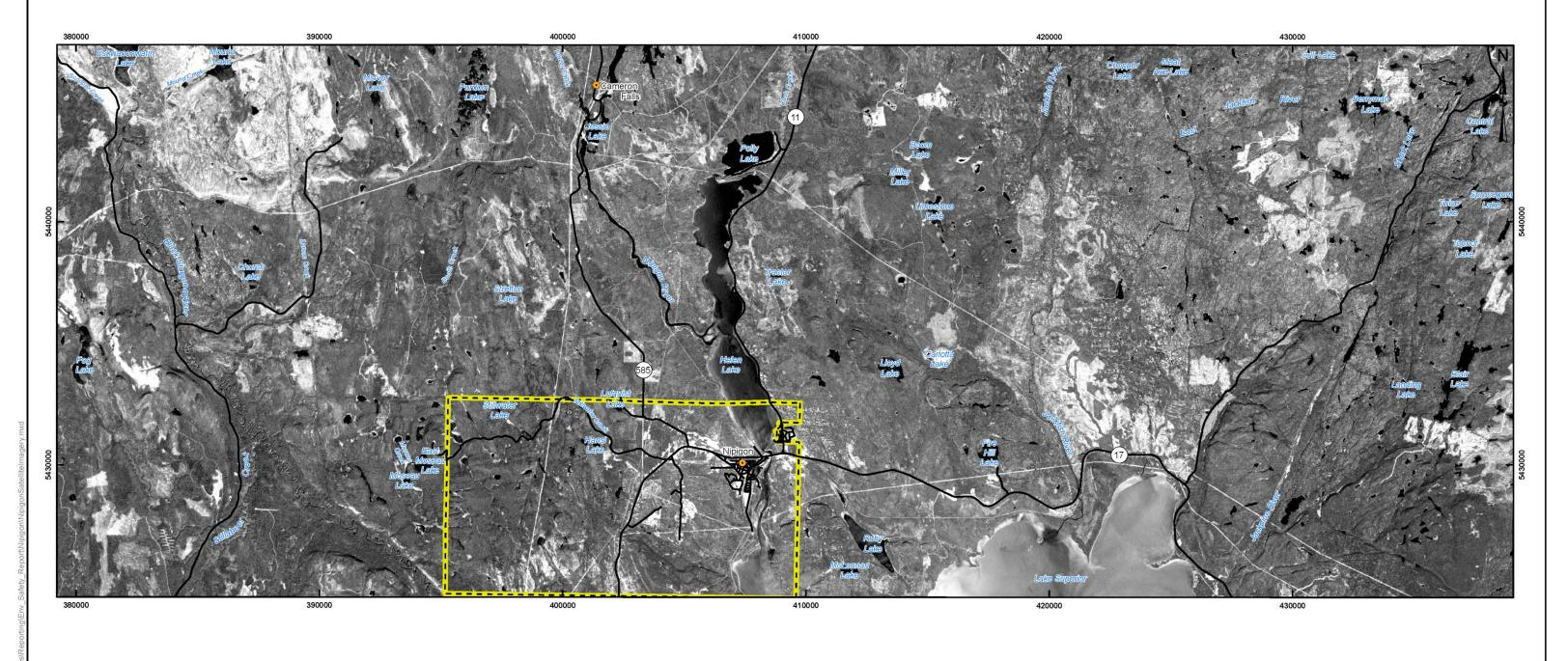




## **ENVIRONMENT REPORT - TOWNSHIP OF NIPIGON, ONTARIO**







### LEGEND

Community

Main Road

Municipal Boundary (Township of Nipigon)

## SCALE 1:150,000 KILOMETRES



Environment Report Township of Nipigon, Ontario

# Satellite Imagery of the Nipigon Area



DESIGN PM 19 Aug. 2013 GIS PM/JB 21 May. 2014

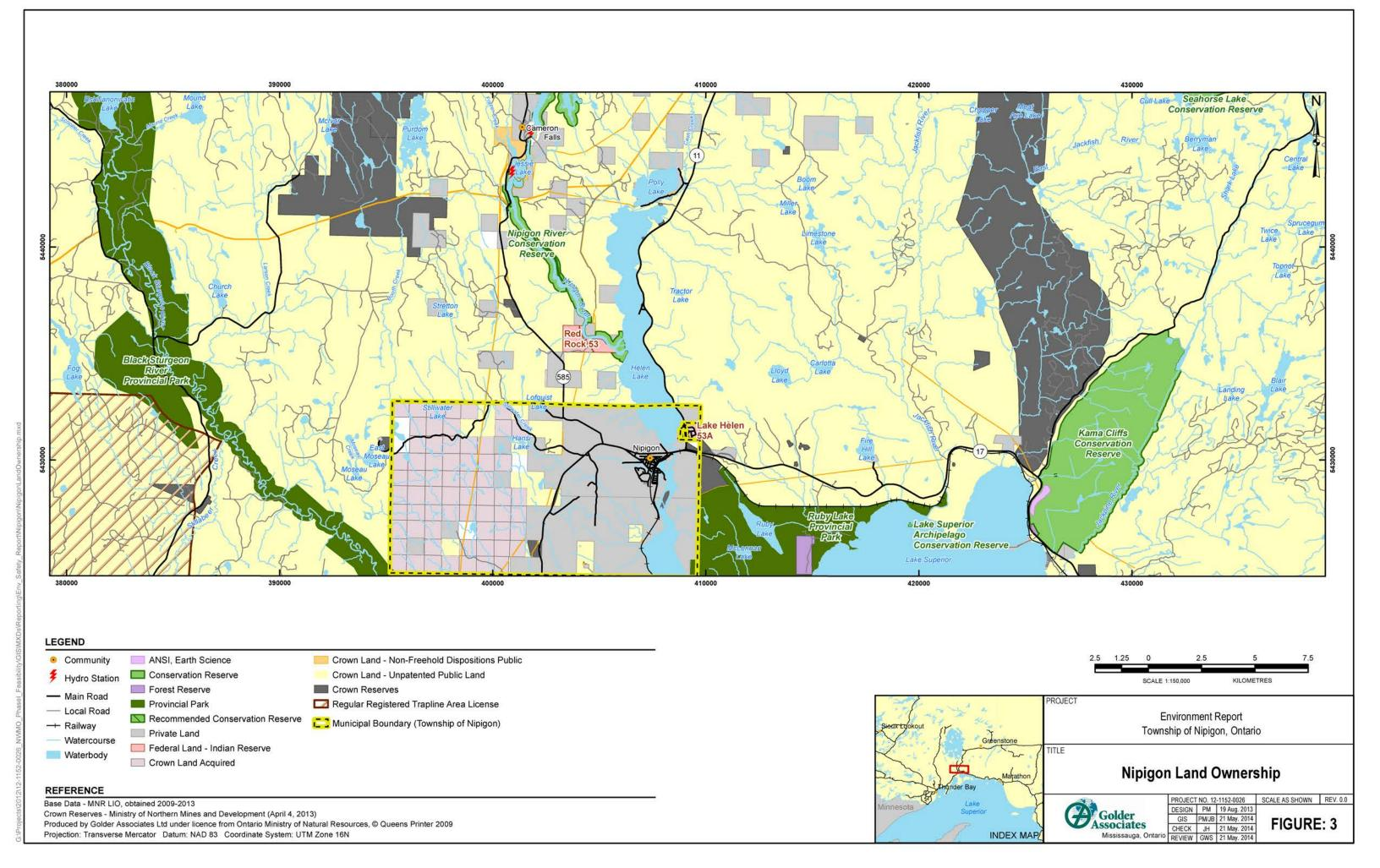
FIGURE: 2

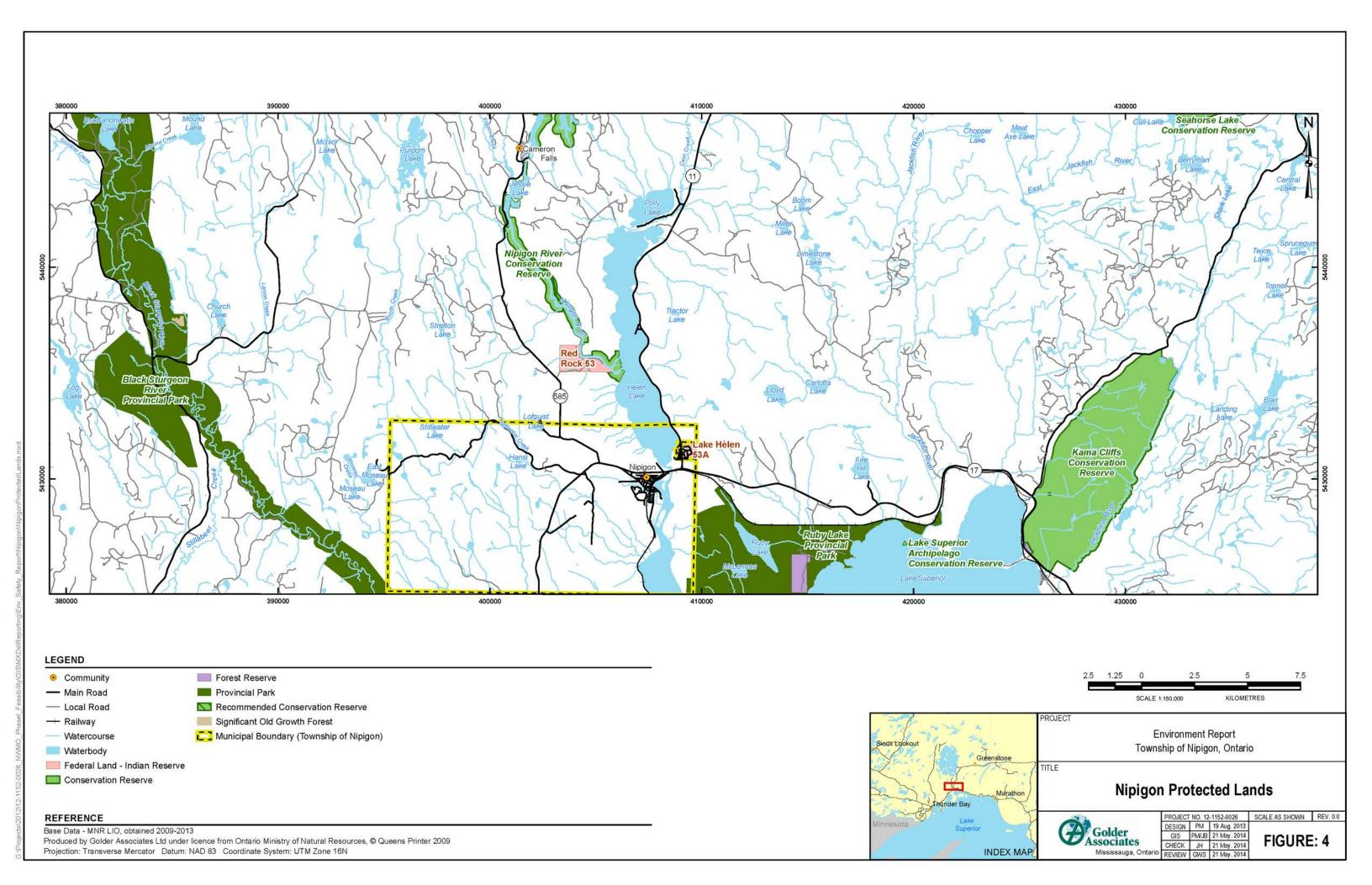
#### REFERENCE

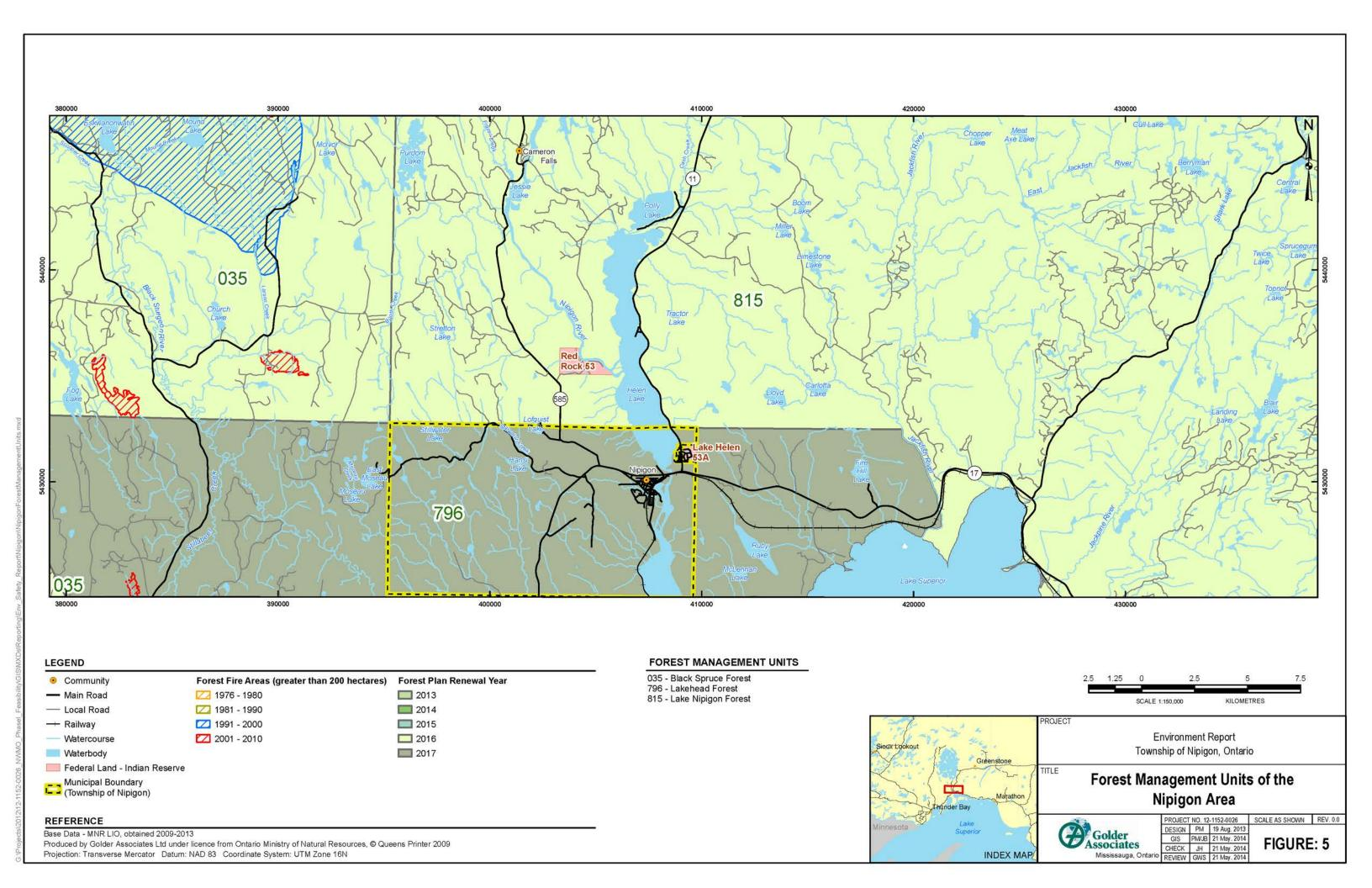
Base Data - MNR LIO, obtained 2009-2013 Imagery - SPOT 5, Obtained from Geobase (2006, 10 m resolution)

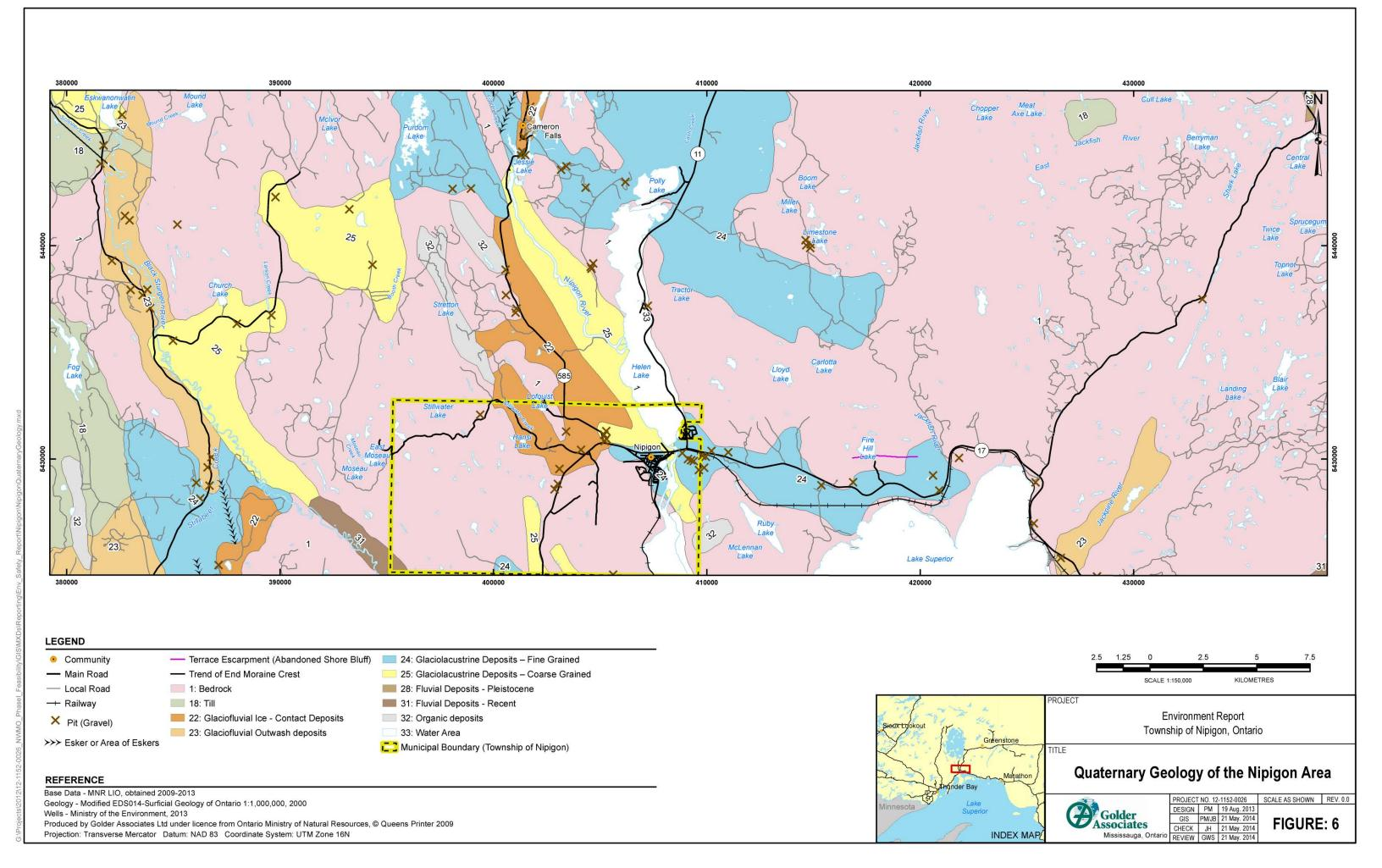
Produced by Golder Associates Ltd under licence from Ontario Ministry of Natural Resources, © Queens Printer 2009

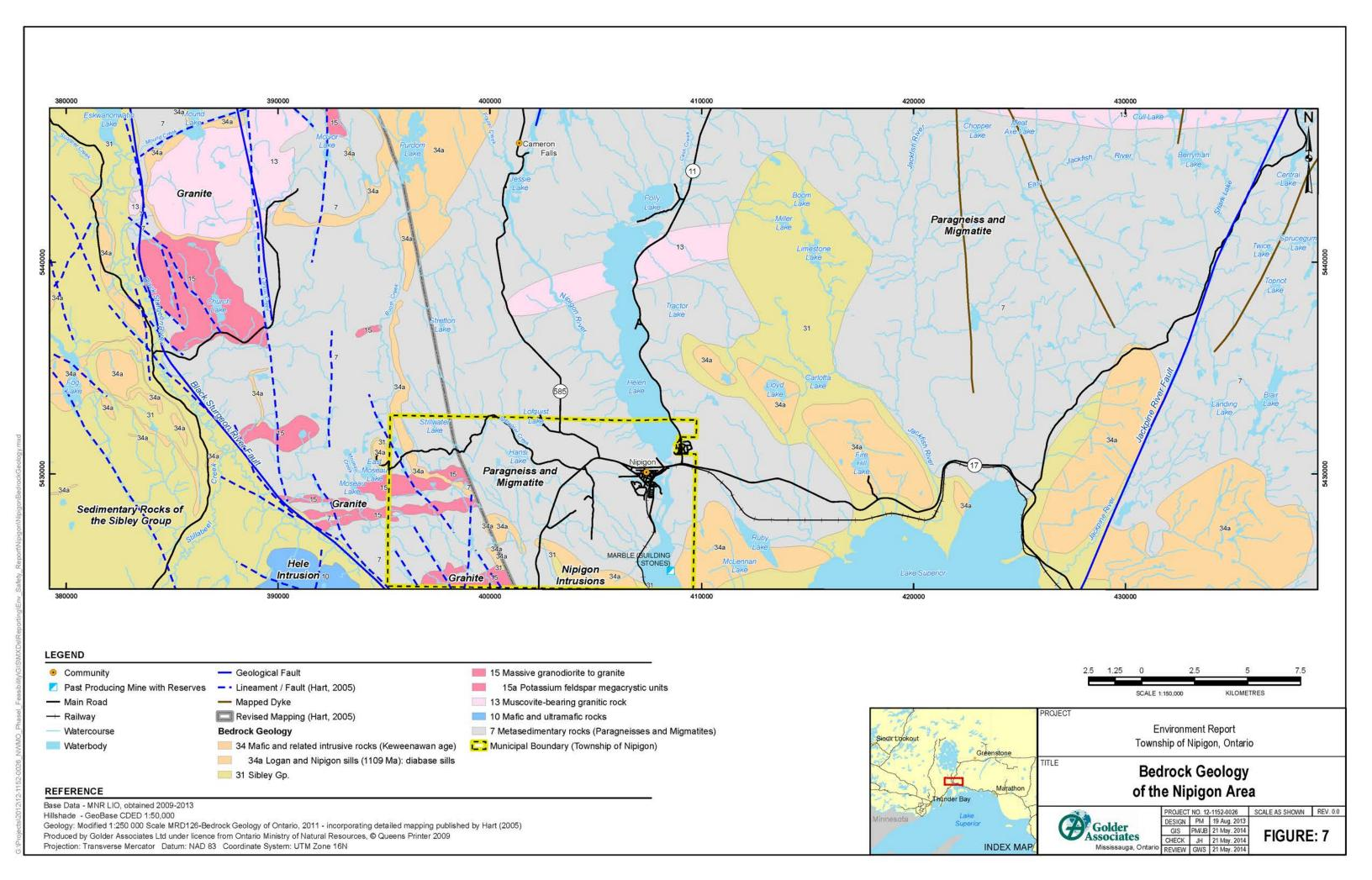
Projection: Transverse Mercator Datum: NAD 83 Coordinate System: UTM Zone 16N

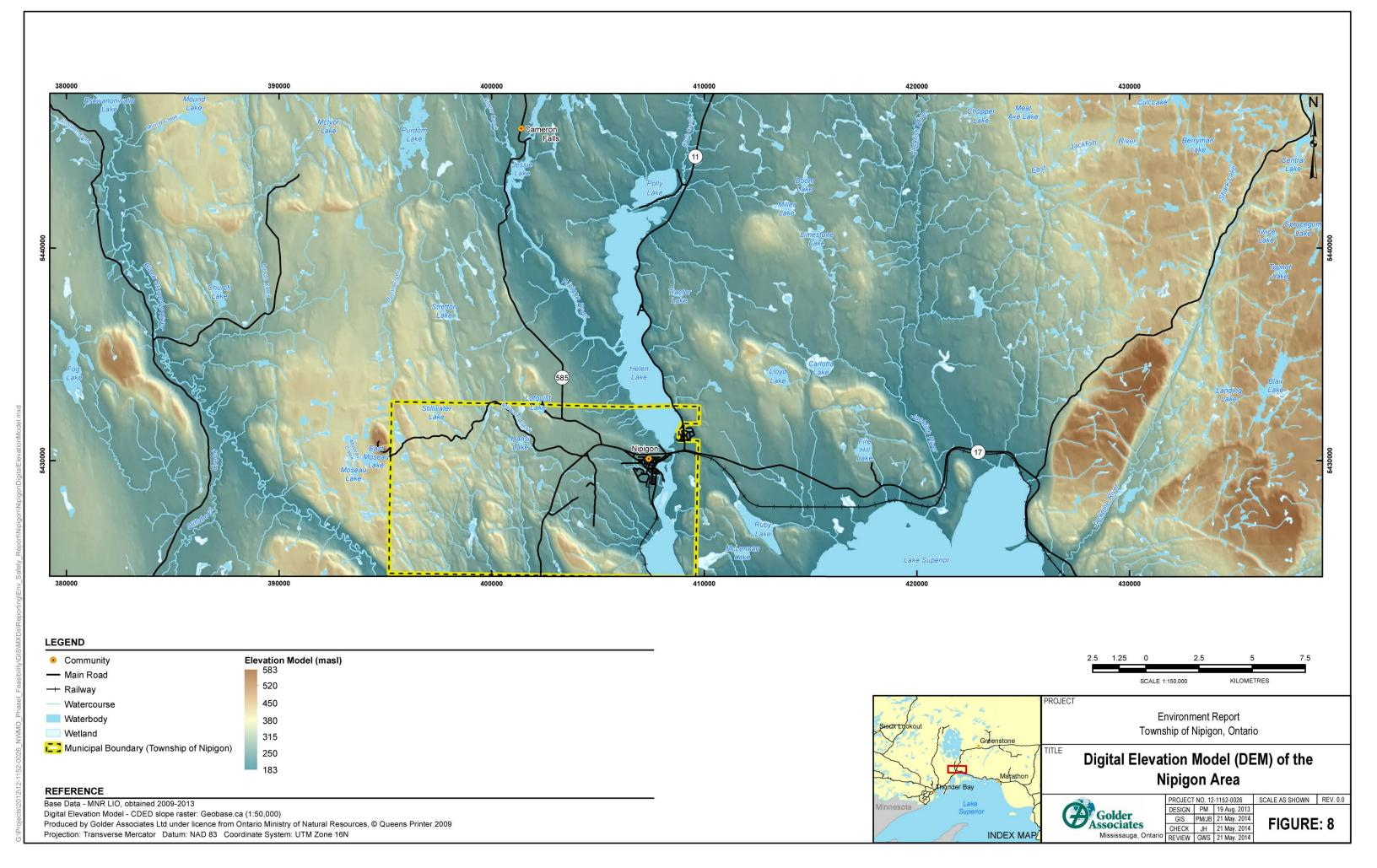


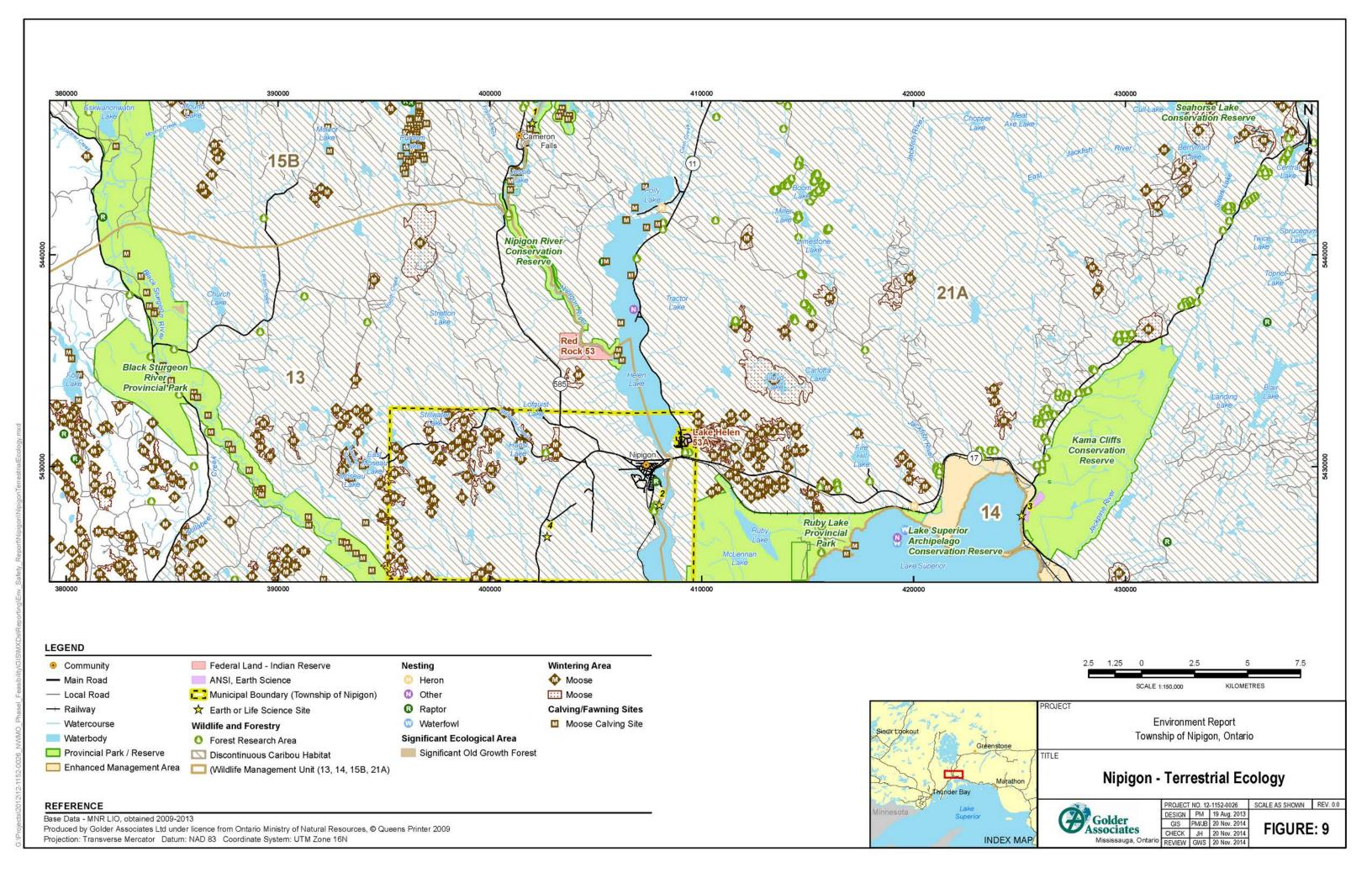


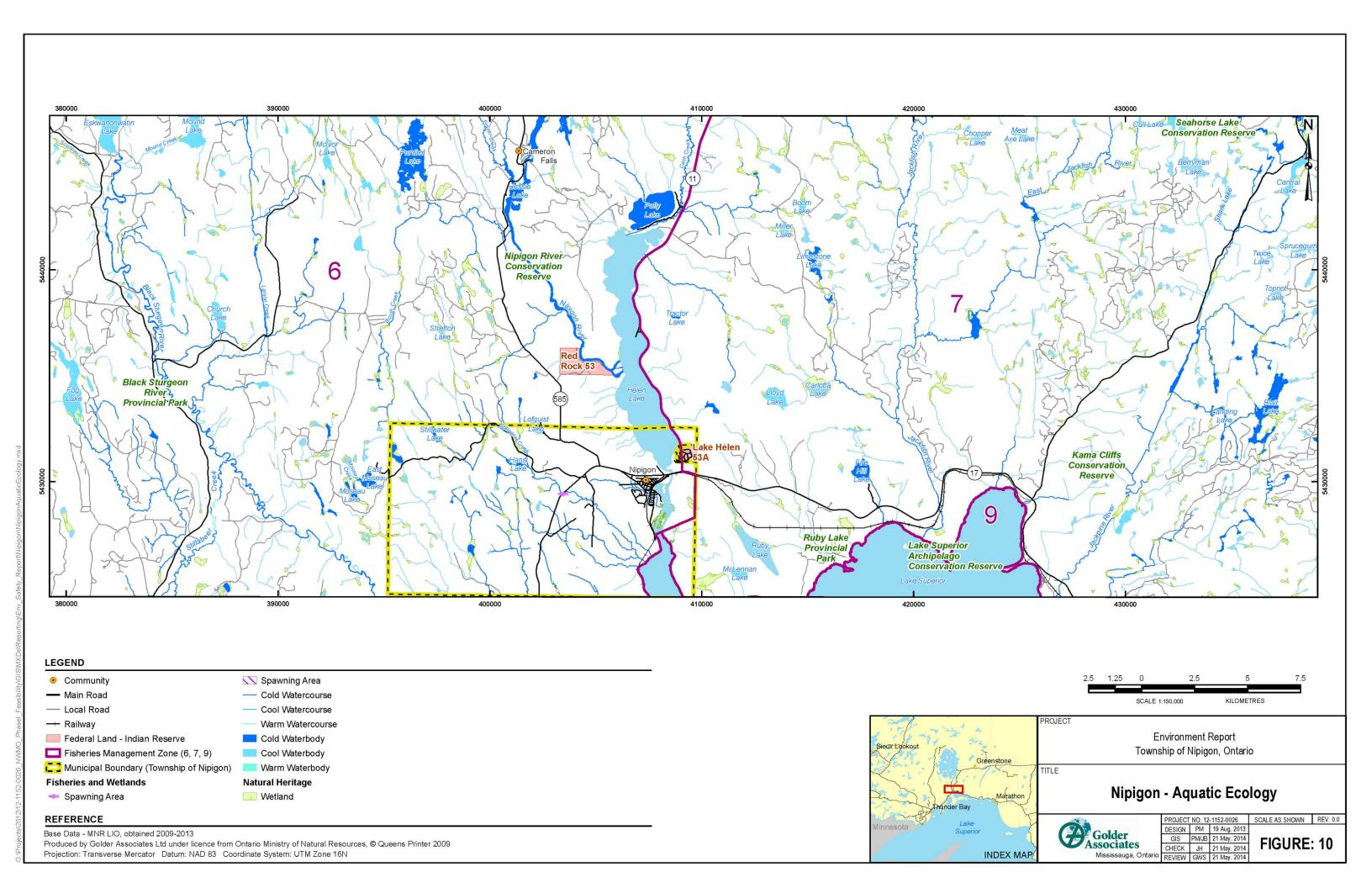


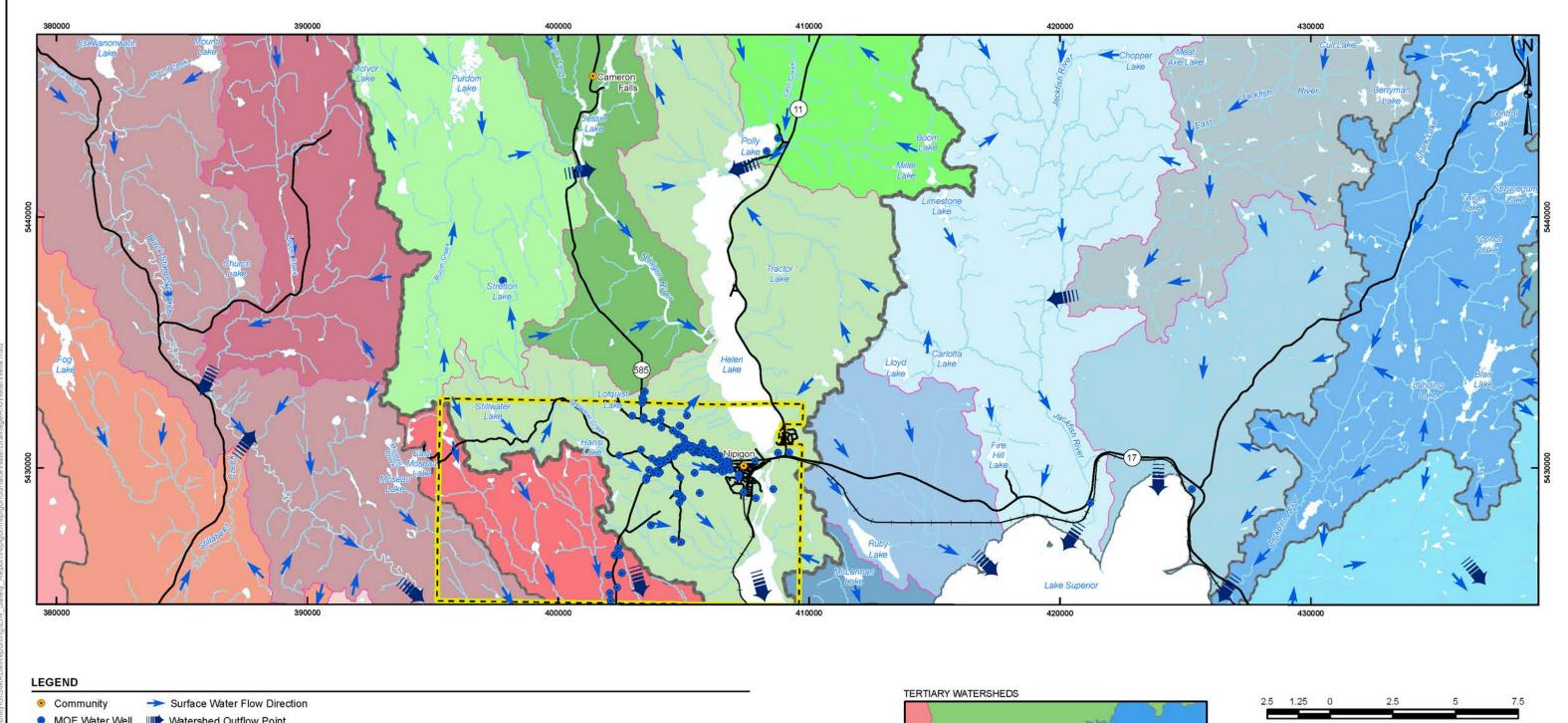












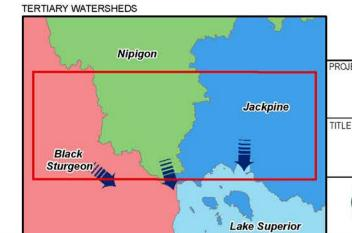
#### Watershed Outflow Point MOE Water Well Main Road **Drainage Divide** --- Railway Delineated by MNR/JDMA Watercourse Delineated by JDMA Waterbody Tertiary Watershed

Municipal Boundary (Township of Nipigon)

REFERENCE Base Data - MNR LIO, obtained 2009-2013 Watershed - LIO quaternary watershed

Wells - Ministry of the Environment, 2013 Produced by Golder Associates Ltd under licence from Ontario Ministry of Natural Resources, © Queens Printer 2009

Projection: Transverse Mercator Datum: NAD 83 Coordinate System: UTM Zone 16N



SCALE 1:150,000 KILOMETRES **Environment Report** Township of Nipigon, Ontario Nipigon Surface Water Drainage

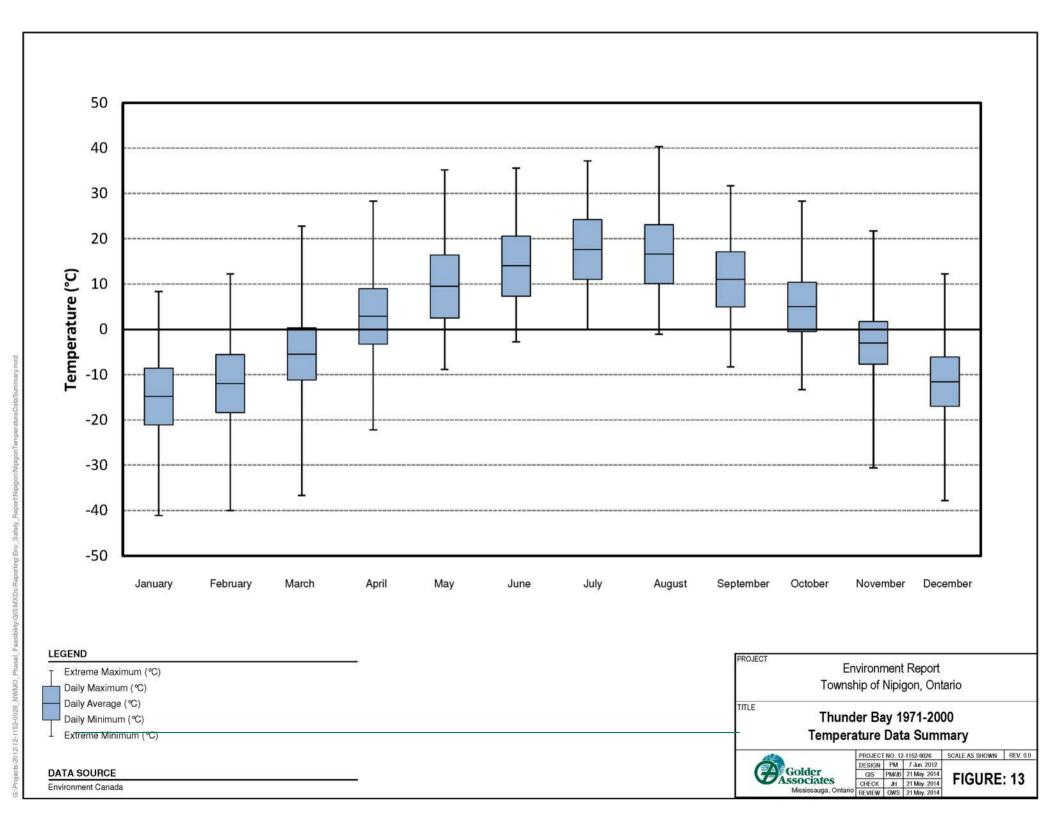
# and Water Wells



PROJECT NO. 12-1152-0026

DESIGN PM 19 Aug. 2013

GIS PM/JB 20 Nov. 2014 SCALE AS SHOWN REV. 0.0 FIGURE: 12



January

As a global, employee-owned organisation with over 50 years of experience, Golder Associates is driven by our purpose to engineer earth's development while preserving earth's integrity. We deliver solutions that help our clients achieve their sustainable development goals by providing a wide range of independent consulting, design and construction services in our specialist areas of earth, environment and energy.

For more information, visit golder.com

Africa + 27 11 254 4800 Asia + 86 21 6258 5522 Australasia + 61 3 8862 3500 Europe + 356 21 42 30 20 North America + 1 800 275 3281 South America + 56 2 2616 2000

solutions@golder.com www.golder.com

Golder Associates Ltd. 6925 Century Avenue, Suite #100 Mississauga, Ontario, L5N 7K2 Canada

T: +1 (905) 567 4444

